

LOCAL HERITAGE SURVEY 2022



Contents

/	OL 4: HERITAGE PRECINCT	6
	RESIDENCE, 18 BROWN STREET	8
	RESIDENCE, 20 BROWN STREET	. 10
	RESIDENCE, 21 BROWN STREET	. 12
	RESIDENCE, 22 BROWN STREET	. 14
	RESIDENCE, 1/25 BROWN STREET	. 16
	RESIDENCE, 35 BROWN STREET	. 18
	LANGSFORD STREET GROUP	. 20
	RESIDENCE, 1A LANGSFORD STREET	. 22
	RESIDENCE, 2 LANGSFORD STREET	. 24
	RESIDENCE, 3 LANGSFORD STREET	. 26
	RESIDENCE, 4 LANGSFORD STREET	. 28
	RESIDENCE, 5A&B LANGSFORD STREET	. 30
	RESIDENCE, 6 LANGSFORD STREET	. 32
	LANGSFORD, 7 LANGSFORD STREET	. 34
	RESIDENCE, 8 LANGSFORD STREET	. 36
	RESIDENCE, 9 LANGSFORD STREET	. 38
	RESIDENCE, 10 LANGSFORD STREET	. 40
	RESIDENCE, 11 LANGSFORD STREET	. 42
	RESIDENCE, 12 LANGSFORD STREET	. 44
	RESIDENCE, 13 LANGSFORD STREET	. 46
	RESIDENCE, 14 LANGSFORD STREET	. 48
	RESIDENCE, 15 LANGSFORD STREET	. 50
	RESIDENCE, 16 LANGSFORD STREET	. 52
	RESIDENCE, 17 LANGSFORD STREET	. 54
	RESIDENCE, 18 LANGSFORD STREET	. 56
	LISSADELL, 20 LANGSFORD STREET	. 58
	RESIDENCE, 22 LANGSFORD STREET	. 60
	RESIDENCE, 24 LANGSFORD STREET	. 62
	RESIDENCE, 26 LANGSFORD STREET	. 64
	RESIDENCE, 45A LOCH STREET	. 66



RESIDENCE, 51 LOCH STREET	68
RESIDENCE, 53 LOCH STREET	70
RESIDENCE, 55 LOCH STREET	72
RESIDENCE, 59 LOCH STREET	74
RESIDENCE, 63 LOCH STREET	76
MARY STREET GROUP	78
RESIDENCE, 2 MARY STREET	80
RESIDENCE, 10 MARY STREET	82
RESIDENCE, 14 MARY STREET	84
RESIDENCE, 15 MARY STREET	86
RESIDENCE, 17 MARY STREET	88
RESIDENCE, 18 MARY STREET	90
RESIDENCE, 19 MARY STREET	92
RESIDENCE, 21 MARY STREET	94
RESIDENCE, 22 MARY STREET	96
RESIDENCE, 23 MARY STREET	98
RESIDENCE, 24 MARY STREET	. 100
RESIDENCE, 25 MARY STREET	. 102
WYANDRA, 4 MELVILLE STREET	. 104
RESIDENCE, 13 MELVILLE STREET	. 106
RESIDENCE, 21 MELVILLE STREET	. 108
RESIDENCE, 23 MELVILLE STREET	. 110
RESERVE STREET GROUP	. 112
RESIDENCE, 4 RESERVE STREET	. 114
PRESENTATION CONVENT, 6 RESERVE STREET	. 116
RESIDENCE, 10 RESERVE STREET	. 118
ST THOMAS CHURCH (FMR), 12 RESERVE STREET	. 120
RESIDENCE, 14 RESERVE STREET	. 122
RESIDENCE, 16 RESERVE STREET	. 124
RESIDENCE, 18 RESERVE STREET	. 126
RESIDENCE, 22 RESERVE STREET	. 128
RESIDENCE, 24 RESERVE STREET	130



RESIDENCE, 25 RESERVE STREET	. 132
RESIDENCE, 26 RESERVE STREET	. 134
RESIDENCE, 27 RESERVE STREET	. 136
RESIDENCE, 28 RESERVE STREET	. 138
RESIDENCE, 29 RESERVE STREET	. 140
RESIDENCE, 30 RESERVE STREET	. 142
RESIDENCE, 31 RESERVE STREET	. 144
RESIDENCE, 32 RESERVE STREET	. 146
RESIDENCE, 33 RESERVE STREET	. 148
RESIDENCE, 36 RESERVE STREET	. 150
RESIDENCE, 37 RESERVE STREET	. 152
RESIDENCE, 41 RESERVE STREET	. 154
RESIDENCE, 1 SMITH STREET	. 156
RESIDENCE, 3 SMITH STREET	. 158
RESIDENCE, 5 SMITH STREET	. 160
RESIDENCE, 7 SMITH STREET	. 162
RESIDENCE, 12 SMITH STREET	. 164
RESIDENCE, 13 SMITH STREET	. 166
RESIDENCE, 16 SMITH STREET	. 168
RESIDENCE, 23 SMITH STREET	. 170
ROWE PARK, STEVENS STREET	. 172
HIGHWAY HOTEL (FMR)	. 174
RESIDENCE (FMR), 222 STIRLING HIGHWAY	. 176
RESIDENCE (FMR), 236 STIRLING HIGHWAY	. 178
HALFWAY TREE HISTORIC SITE	. 180
CONGREGATIONAL CHURCH & HALL	. 182
ELECTRIC SUB-STATION, 280 STIRLING HIGHWAY	. 185
ST JOHN AMBULANCE, 282 STIRLING HIGHWAY	. 187
VAUCLUSE AVENUE GROUP	. 189
RESIDENCE, 1 VAUCLUSE AVENUE	. 191
RESIDENCE, 2 VAUCLUSE AVENUE	. 193
RESIDENCE, 3 VAUCIUSE AVENUE	195



RESIDENCE, 4 VAUCLUSE AVENUE	197
RESIDENCE, 5 VAUCLUSE AVENUE	199
RESIDENCE, 7 VAUCLUSE AVENUE	201
RESIDENCE, 9 VAUCLUSE AVENUE	203
RESIDENCE, 12 VAUCLUSE AVENUE	205
RESIDENCE, 15 VAUCLUSE AVENUE	207
RESIDENCE, 17 VAUCLUSE AVENUE	209
RESIDENCE, 22 VAUCLUSE AVENUE	211
WALTER STREET GROUP	213
RESIDENCE, 1 WALTER STREET	215
RESIDENCE, 2 WALTER STREET	217
GARRYOWEN, 4 WALTER STREET	219
YEOVIL, 5 WALTER STREET	221
RESIDENCE, 6 WALTER STREET	223
RESIDENCE, 7 WALTER STREET	225
RESIDENCE, 8 WALTER STREET	227
RESIDENCE, 10 WALTER STREET	229
RESIDENCE, 11 WALTER STREET	231
HARPTREE, 12 WALTER STREET	233
RESIDENCE, 13 WALTER STREET	235
HASWELL, 14 WALTER STREET	237
RESIDENCE, 15 WALTER STREET	239
STAVITON, 19 WALTER STREET	241
RESIDENCE, 21 WALTER STREET	243
RESIDENCE, 23 WALTER STREET	245
RESIDENCE, 25 WALTER STREET	247
RESIDENCE, 26 WALTER STREET	249
RESIDENCE, 28 WALTER STREET	251
ENNISKILLEN, 29 WALTER STREET	253
ST THOMAS THE APOSTLE CATHOLIC CHURCH	255



VOL 4: HERITAGE PRECINCT

This precinct lies across undulating topography with the concentration of heritage places being at the lower range of levels where there are, in places, quite steep falls towards Stirling Highway, whilst the area north of Melville Street is on rising ground with views across to the Showground Precinct.

The precinct contains one of the two largest concentration of heritage places within the district, with the most consistent subdivision and development characteristics of the Federation gold boom period. The heritage places contain some of the more notable examples of the Federation Queen Anne, Arts and Crafts and Bungalow styles in the district and within the metropolitan area. Many these are located south of Melville Street.

The area north of Melville Street predominantly dates from the Interwar and Post World War II periods. Housing located in the vicinity of College and Senate Streets dates from the Interwar period and is relatively consistent in terms of building styles and lot sizes. The flats that exist in Leura and Mary Streets effectively buffer the single residential area from the retail/ commercial area of Claremont. This area has recently seen considerable second lot activity, both narrow lot and battle-axe lot developments. The narrow lot developments have introduced car accommodation/street interaction issues, whilst the battle-axe lots have introduced the potential of overlooking and overshadowing issues.

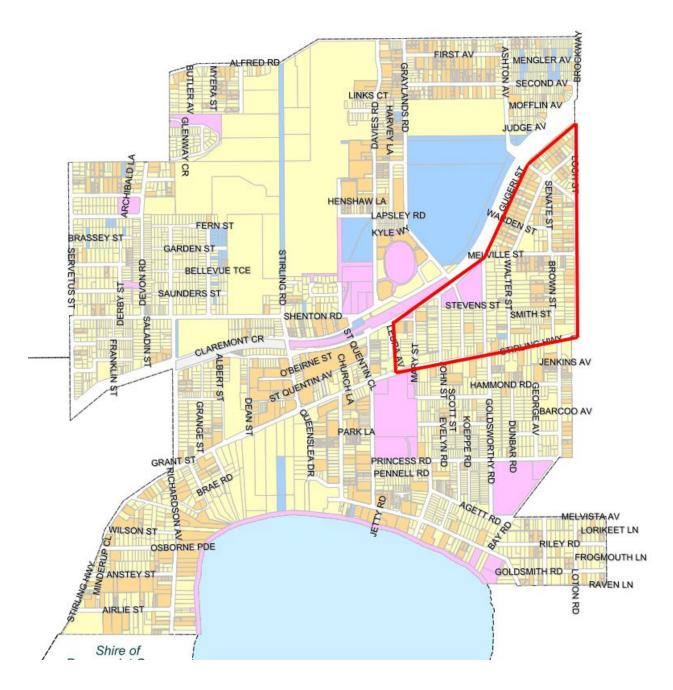
Due to the large lots and considerable amount of landlocked yards in the street block between Walter and Brown Streets there is need to provide guidance for appropriate further development in this area. The retention of the small lots and small scale cottages in Smith Street should be strongly encouraged.

Much of the existing housing stock, from the Federation to the post-WWII period has retained quite high levels of integrity and, therefore, displays characteristics worthy of emulation in the appropriate circumstances. This is not a statement implying that new development should become reproductions of another period. New developments should be good examples of contemporary design based on the Claremont built environment.

There is a variety of fence styles and materials can be found closer to Stirling Highway. While greater flexibility in the choice of a fence is appropriate here care should be taken to ensure that the fence remains visually open and does not dominate the streetscape. Front fences in the vicinity of College and Senate Streets are generally in the form of low brick walls, delineating the boundary without obscuring views. This emphasis should be maintained and the increasing incidence of high screen walls, particularly on Gugeri Street and Loch Street where these streets have been treated as traffic arteries without due regard for environmental standards and amenity.

The mature street tree planting complements the quite extensive mature tree planting within the private domain, within the area south of Melville Street. In the area north of Melville Street the second lot redevelopment has been destructive of mature trees in the private domain placing greater emphasis of the public domain for landscape maturity and greenness.







RESIDENCE, 18 BROWN STREET



SIGNIFICANCE				
Significance Level	Significance Level Moderate Significance: Category 3			
Description	Description Contributes to the heritage of the locality. Lower integrity/authenticity, not necessarily detracting from			
	the overall significance of the place.			

	LOCATIONAL INFORMATION			
LHS No.	L HS No . 139			
Name of item	Residence			
HCWA No.	07633			
ToC Assess No.	749			
Address	18 Brown Street CLAREMONT 6010			
Location Desc.	Plan 24481 Lot 78			
Other names				
Place Type	Individual building			
Local Government	Town of Claremont			
Titles				
GIS Details				

DESCRIPTION			
Current use	Residential		
Former use	Residential		
Constr. Materials	Brick and metal		
Architectural style	Interwar Bungalow		
Theme	1919-39: Interwar boom and bust		
Values			
Statement of	Statement of Single-storey brick and iron house from 1927. The place has aesthetic value for its contribution to the		
Significance			
	Included in the Heritage List for reasons of contributing to the townscape, meeting the requirements of		
	Section 78 Clause 3(c) of LPS3.		



History	Originally No. 16 Brown Street,	Originally No. 16 Brown Street,			
Integrity & Authenticity	The substantial verandahs are a later addition, giving a simple Interwar Bungalow something of the appearance of a Federation-era residence.				
Description	Single-storey red face brick and Zincalume roof. Corner gable with timber battens accentuates truncated corner entrance and steps leading up to a verandah supported by timber posts with timber frieze and timber balustrade. Timber framed multi-paned windows with rendered sills, one circular accent window. No front boundary fence. Carport addition to front.				
Condition	, i				
Precinct/Parent Pl.	Heritage Precinct				
Listing types	Local Heritage Survey		Adopted [DATE]		
	Heritage List		Adopted [DATE]		
	Heritage Council of Western Australia				
	National Trust of Australia (WA)				
Date	Start 1927	Fi	nish	Circa	

ADDITIONAL INFORMATION					
Archaeology					
Other keywords					
Demolition					
Designer					
Builder/maker					
References	Author Title		Title		
	Town of Claremont Rate Books		Town of Claremont Rate Books		
	Post Office Directories				
Owners	Francis Henry Blinco	Original Owner			

ADDITIONAL IMAGE/S					
Caption					
Image year		Image by		Copyright	
[PHOTO]					



RESIDENCE, 20 BROWN STREET



SIGNIFICANCE				
Significance Level	Significance Level Moderate Significance: Category 3			
Description	Description Contributes to the heritage of the locality. Lower integrity/authenticity, not necessarily detracting from			
	the overall significance of the place.			

	LOCATIONAL INFORMATION			
LHS No.	LHS No. 140			
Name of item	Residence			
HCWA No.	07634			
ToC Assess No.	752			
Address	20 Brown Street CLAREMONT 6010			
Location Desc.	Plan 24481 Lot 79			
Other names				
Place Type	Individual building			
Local Government	Town of Claremont			
Titles				
GIS Details				

	DESCRIPTION
Current use	Residential
Former use	Residential
Constr. Materials	Brick and metal
Architectural style	Interwar Bungalow
Theme	1919-39: Interwar boom and bust
Values	
Statement of	Single-storey brick and iron house (c.1929), redeveloped in the 1980s to have something of the
Significance	appearance of Federation Queen Anne architecture. The place has aesthetic value for its contribution
	to the streetscape and the surrounding area. The interior of the building is not of cultural heritage
	significance.



	Included in the Heritage List for reasons of contributing to the townscape, meeting the requirements of Section 78 Clause 3(c) of LPS3.			nts of		
History	Originally 18 Brown Street, constructed c.1929 and first occupied by Reginald Charles Ogborne. The residence originally lacked front and side verandahs and was substantially smaller. Verandahs were added between 1985 and 1989 (aerial photographs) along with extensive additions to the rear, and the original tiles were replaced with metal in 2011.					
Integrity & Authenticity	Verandah added since original construction. Extensive additions to rear.					
Description	Single-storey house set high off the ground, symmetrical façade with central door with side and top lights, flanked by French doors. Central porch gable over steps, hipped roof, with separate verandah roof supported by timber posts with brackets and frieze. Two tall chimneys. Addition to rear.					
Condition						
Precinct/Parent Pl.	Heritage Precinct					
Listing types	<u> </u>		Adopted [DATE]			
	Heritage List Adopted [DATE] Heritage Council of Western Australia		TE]			
			-			
	National Trust of Australia (WA)					
Date	Start 1929	Fi	nish		Circa	$\overline{\mathbf{A}}$

	ADDITIONAL INFORMATION			
Archaeology				
Other keywords				
Demolition				
Designer				
Builder/maker				
References	Author	Title		
		Town of Claremont Rate Books		
		Post Office Directories		
Owners				

		ADDITIONA	L IMAGE/S		
Caption					
Image year		Image by		Copyright	
[PHOTO]					



RESIDENCE, 21 BROWN STREET



	SIGNIFICANCE
Significance Level	Moderate Significance: Category 3
Description	Contributes to the heritage of the locality. Lower integrity/authenticity, not necessarily detracting from
	the overall significance of the place.

	LOCATIONAL INFORMATION		
LHS No.	141		
Name of item	Residence		
HCWA No.	07635		
ToC Assess No.	753		
Address	21 Brown Street CLAREMONT 6010		
Location Desc.	Plan 83030 Lot 3		
Other names			
Place Type	Individual building		
Local Government	Town of Claremont		
Titles			
GIS Details			

	DESCRIPTION
Current use	Residential
Former use	Residential
Constr. Materials	Brick and metal
Architectural style	Interwar Bungalow
Theme	1919-39: Interwar boom and bust
Values	
Statement of	Single storey rendered brick and Zincalume roof example of the Bungalow style of architecture. The
Significance	place makes a moderate contribution to the streetscape, however some modifications to the fabric
	reduce its level of authenticity. It is historically significant as a typical residence in the Claremont area.
	The interior of the building is not of cultural heritage significance.



		Included in the Heritage List for reasons of contributing to the townscape, meeting the requirements of Section 78 Clause 3(c) of LPS3.		nts of			
History							
Integrity & Authenticity							
Description	Decorative timber fr around the house.	Single-storey rendered brick house with Zincalume roof with small gable and two chimneys. Decorative timber frieze and chamfered timber posts support a bull nose verandah roof that wraps around the house. Timber framed triple pane casement windows and French doors. Timber verandah. Recent carport addition to front built with matching timber detail to house. High painted brick wall.					
Condition							
Precinct/Parent Pl.	Heritage Precinct						
Listing types	Local Heritage Surv	ey		Adopted [I	DATE]		
	Heritage List			Adopted [I	DATE]		
	Heritage Council of Western Australia		-				
	National Trust of Australia (WA)						
Date	Start	1928		Finish		Circa	

ADDITIONAL INFORMATION			
Archaeology			
Other keywords			
Demolition			
Designer			
Builder/maker			
References	Author	Title	
		Town of Claremont Rate Books	
		Post Office Directories	
Owners			

	ADDITIONA	L IMAGE/S		
Caption				
Image year	Image by	Copyright		
[PHOTO]				



RESIDENCE, 22 BROWN STREET



	SIGNIFICANCE
Significance Level	Moderate Significance: Category 3
Description	Contributes to the heritage of the locality. Lower integrity/authenticity, not necessarily detracting from the overall significance of the place.

LOCATIONAL INFORMATION		
LHS No.	142	
Name of item	Residence	
HCWA No.	07636	
ToC Assess No.	761	
Address	22 Brown Street CLAREMONT 6010	
Location Desc.	Plan 16072 Lot 14	
Other names		
Place Type	Individual building	
Local Government	Town of Claremont	
Titles		
GIS Details		

	DESCRIPTION
Current use	Residential
Former use	Residential
Constr. Materials	Brick and metal
Architectural style	Victorian Georgian
Theme	1898-1918: Creating a Town
Values	
Statement of	Single-storey Victorian Georgian brick and iron house dating from 1901. The place has aesthetic value
Significance	for its contribution to the streetscape and the surrounding area. It is representative of the typical
	building stock located within the residential areas of Claremont. The interior of the building is not of
	cultural heritage significance.



	Included in the Heritage List for reasons of having been constructed before 1910, meeting the requirements of Section 78 Clause 3(a) of LPS3.						
History	Built 1904, valued a	Built 1904, valued at £55. (formerly No 80).					
	1955: Garage & add	ditions.					
	1965: Additions.						
Integrity & Authenticity	Moderate - addition	s, however detailir	ng intact, over	all original f	orm readable.		
Description	Single-storey rendered and painted brick house with a hipped Zincalume roof. Modified with additions and extended bullnose verandah at sides. Turned timber posts support dropped bull nose roof verandah that wraps around one side. Other side has been extended to incorporate a carport. Timber framed double hung sash windows. Brick corbelled chimney. Rear additions, however original form and roof line is readable. High brick wall.			nber			
Condition							
Precinct/Parent Pl.	Heritage Precinct						
Listing types	Local Heritage Survey			Adopted [DATE]		
	Heritage List Adopted [DATE]						
	Heritage Council of Western Australia						
	National Trust of Australia (WA)						
Date	Start	1901		Finish		Circa	

	ADDITIONAL INFORMATION			
Archaeology				
Other keywords				
Demolition				
Designer				
Builder/maker				
References	Author	Title		
		Town of Claremont Rate Books		
		Post Office Directories		
Owners				

	ADDITION A	L IMAGE/S	
Caption			
Image year	Image by	Copyright	
[PHOTO]			



RESIDENCE, 1/25 BROWN STREET



SIGNIFICANCE		
Significance Level	Moderate Significance: Category 3	
Description	Contributes to the heritage of the locality. Lower integrity/authenticity, not necessarily detracting from	
	the overall significance of the place.	

	LOCATIONAL INFORMATION		
LHS No.	143		
Name of item	Residence		
HCWA No.	07637		
ToC Assess No.	764		
Address	1/25 Brown Street CLAREMONT 6010		
Location Desc.	Plan 14444 Lot 1		
Other names			
Place Type	Individual building		
Local Government	Town of Claremont		
Titles			
GIS Details			

	DESCRIPTION
Current use	Residential
Former use	Residential
Constr. Materials	Brick and metal
Architectural style	Interwar Bungalow
Theme	1919-39: Interwar boom and bust
Values	
Statement of	Single-storey brick and iron house dating from 1932. The place makes a moderate contribution to the
Significance	streetscape, however some modifications to the fabric reduce its level of authenticity. It is
	representative of the typical building stock located within the residential areas of Claremont. The
	interior of the building is not of cultural heritage significance.



	Included in the Heritage List for reaso Section 78 Clause 3(c) of LPS3.	ns of contributi	ing to the to	ownscape, meeting	the requiremen	nts of
History	Built 1932.					
	1960: Garage.					
	1966: Additions.					
	1974: Verandah.					
	1975 & 1977: Additions.					
	1979: Shed.					
	1986: Units built to rear. House becar	ne 1/25 Brown	St.			
Integrity &						
Authenticity						
Description	Single-storey house set low to the gro timber posts support continuous roof				ber battens. Tu	irned
Condition						
Precinct/Parent Pl.	Heritage Precinct					
Listing types	Local Heritage Survey		Adopted [I	DATE]		
	Heritage List		Adopted [I	DATE]		
	Heritage Council of Western Australia					
	National Trust of Australia (WA)		<u>'</u>			
Date	Start 1932		Finish		Circa	

	ADDITIONAL INFORMATION			
Archaeology				
Other keywords				
Demolition				
Designer				
Builder/maker				
References	Author		Title	
			Town of Claremont Rate Books	
			Post Office Directories	
Owners	Kenneth Munro Kirkby	Original Owner		

	A	DDITIONAL	. IMAGE/S		
Caption					
Image year	Image	by		Copyright	
[PHOTO]					



RESIDENCE, 35 BROWN STREET



SIGNIFICANCE		
Significance Level	Considerable Significance: Category 2	
Description	Very important to the heritage of the locality. High degree of integrity/authenticity.	

LOCATIONAL INFORMATION		
LHS No.	144	
Name of item	Residence	
HCWA No.	17541	
ToC Assess No.	4989	
Address	35 Brown Street CLAREMONT 6010	
Location Desc.	Plan 50622 Lot 1	
Other names		
Place Type	Individual building	
Local Government	Town of Claremont	
Titles		
GIS Details		

	DESCRIPTION
Current use	Residential
Former use	Residential
Constr. Materials	Brick and tile
Architectural style	Interwar Mediterranean
Theme	1919-39: Interwar boom and bust
Values	
Statement of Significance	35 Brown Street is a fine, late example of the Arts & Crafts architectural style, designed by Marshall Clifton. The interior of the building is not of cultural heritage significance. Included in the Heritage List for reasons of having high intrinsic architectural merit, meeting the requirements of Section 78 Clause 3(b) of LPS3.
History	First occupant Eric Wright. Originally No. 23.



		The architect (Mr. Marshall Clifton) has accepted a private tender of £1,385 for the erection of a brick residence in Brown Street, Claremont. (West Australian 18 Sept 1937)			orick		
Integrity & Authenticity							
Description	The single-storey masonry residence has an expansive street frontage. The frontage is asymmetrical but balanced with two distinctive parapeted gables. The predominantly hipped roof breaks pitch over the verandah between the gables and at one end. Typical of the style is the gable wall with a central stepped chimney breast flanked by single vertical windows. The rendered walls are detailed in a face brick horizontal line and small groups of stepped bricks in the apex and as intermittent quoins on the corners of the front walls. The chimneys are tall square rendered with the same brick detail at the top.						
Condition							
Precinct/Parent Pl.	Heritage Precinct						
Listing types	Local Heritage Surv	rey		Adopted [DATE]		
	Heritage List Adopted [DATE]						
	Heritage Council of Western Australia						
	National Trust of Au	ıstralia (WA)					·
Date	Start	1937		Finish		Circa	V

	ADDITIONAL INFORMATION			
Archaeology				
Other keywords				
Demolition				
Designer	Marshall Clifton			
Builder/maker				
References	Author	Title		
		Town of Claremont Rate Books		
		Post Office Directories		
Owners		·		

		ADDITIONA	L IMAGE/S		
Caption					
Image year		Image by		Copyright	
[PHOTO]					



LANGSFORD STREET GROUP





SIGNIFICANCE	
Significance Level	Considerable Significance: Category 2
Description	Very important to the heritage of the locality. High degree of integrity/authenticity.

	LOCATIONAL INFORMATION		
LHS No.	308		
Name of item	Langsford Street Group		
HCWA No.			
ToC Assess No.			
Address	1a-18, 22, 24, 26, 28 Langsford Street CLAREMONT 6010		
Location Desc.			
Other names			
Place Type	Group		
Local Government	Town of Claremont		
Titles			
GIS Details			

	DESCRIPTION	
Current use	Residential	
Former use	Residential	
Constr. Materials		
Architectural style	Federation Bungalow	
Theme	1898-1918: Creating a Town	



Values						
Statement of Significance	Langsford Street Group demonstrates Federation architectural style demons through to the Interwar period. The pla Included in the Heritage List for reaso Section 78 Clause 3(c) of LPS3.	trating a consisted trating a consister a	stency of fo esthetic and	orm and fabric and v d historic values as	ariety of details a streetscape.	
History	Langsford Street was originally Notre Dame Street and adjacent to the Roman Catholic Reserve. In 1907, it was renamed Langsford Street in honour of Joseph Wood Langsford, accountant, Methodist lay preacher, member of the Road Board, second Mayor of Claremont and later MLC. Many of the pre-1914 houses in Langsford Street were built for newlyweds, or those with young families, who chose the street to be close to their families of origin in the immediately surrounding area. One of the early residents was Arthur Langsford, son of the street's namesake. Rowe Park was named after the former resident of Langsford Street, builder and Claremont identity Sam Rowe. Rowe Park was created on the 15 November 1901 as a public reserve from undeveloped crown land. Claremont Tennis Club created in 1898 moved to new clubrooms and tennis courts were created on the reserve in 1902. The reserve was known as Claremont Lawn Tennis Ground to 1920. Claremont Tennis Club is likely to have moved their clubrooms during 1920 although tennis courts were still present on the reserve in 1934. The park in its present shape and size was created in 1977 as Rowe Park. Many residences in the Langsford Street were constructed during a period of rapid growth within the Town. Population and housing grew steadily with 701 households and businesses in 1905, 872 in 1910 and 1,240 in 1915. The largest area containing houses of this period is the area bounded by Mary, Gugeri, Melville and Loch Streets and Stirling Highway. Surviving heritage homes from this period indicate that housing types were mainly Federation Bungalow and Federation Queen Anne with three to five rooms.					
Integrity & Authenticity						
Description						
Condition	Haritana Duanin et	T	1	Otro ot		
Precinct/Parent Pl.	Heritage Precinct		Langsford			
Listing types	Local Heritage Survey Heritage List		Adopted [[Adopted [[
	Heritage Council of Western Australia		Auopieu [I	אובן		
	National Trust of Australia (WA)					
Date	Start		Finish		Circa	П

	ADDITIONAL INFORMATION			
Archaeology				
Other keywords				
Demolition				
Designer				
Builder/maker				
References	Author	Title		
		Town of Claremont Rate Books		
		Post Office Directories		
Owners				

ADDITIONAL IMAGE/S				
Caption				
Image year	Image by		Copyright	
[PHOTO]				



RESIDENCE, 1A LANGSFORD STREET



	SIGNIFICANCE
Significance Level	Moderate Significance: Category 3
Description	Contributes to the heritage of the locality. Lower integrity/authenticity, not necessarily detracting from
	the overall significance of the place.

	LOCATIONAL INFORMATION		
LHS No.	309		
Name of item	Residence		
HCWA No.	17282		
ToC Assess No.	2321		
Address	1a Langsford Street CLAREMONT 6010		
Location Desc.	Plan 40506 Lot 61		
Other names			
Place Type	Individual building		
Local Government	Town of Claremont		
Titles			
GIS Details			

	DESCRIPTION
Current use	Residential
Former use	Residential
Constr. Materials	Brick and metal
Architectural style	Federation Bungalow
Theme	1898-1918: Creating a Town
Values	
Statement of	Good example of a Federation Bungalow contributing to the streetscape. The interior of the place is
Significance	not of heritage significance.
	Included in the Heritage List for reasons of contributing to the townscape, meeting the requirements of
	Section 78 Clause 3(c) of LPS3.



History	Langsford Street was originally Notre Dame Street and adjacent to the Roman Catholic Reserve. In 1907, it was renamed Langsford Street in honour of Joseph Wood Langsford, accountant, Methodist lay preacher, member of the Road Board, second Mayor of Claremont and later MLC. Many of the pre-1914 houses in Langsford Street were built for newlyweds, or those with young families, who chose the street to be close to their families of origin in the immediately surrounding area. One of the early residents was Arthur Langsford, son of the street's namesake. Rowe Park was named after the former resident of Langsford Street, builder and Claremont identity Sam Rowe. Rowe Park was created on the 15 November 1901 as a public reserve from undeveloped crown land. Claremont Tennis Club created in 1898 moved to new clubrooms and tennis courts were created on the reserve in 1902. The reserve was known as Claremont Lawn Tennis Ground to 1920. Claremont Tennis Club is likely to have moved their clubrooms during 1920 although tennis courts were still present on the reserve in 1934. The park in its present shape and size was created in 1977 as Rowe Park. Many residences in the Langsford Street were constructed during a period of rapid growth within the Town. Population and housing grew steadily with 701 households and businesses in 1905, 872 in 1910 and 1,240 in 1915. The largest area containing houses of this period is the area bounded by Mary, Gugeri, Melville and Loch Streets and Stirling Highway. Surviving heritage homes from this period indicate that housing types were mainly Federation Bungalow and Federation Queen Anne with					
Integrity & Authenticity						
Description	Single-storey painted brick building has symmetrical frontage with central front door flanked by aluminium framed windows. Gambrel-hipped roof is Zincalume clad. Full front verandah with concrete floor has separate hipped skillion supported by slender steel posts with decorative lace brackets. The painted chimney has moulded corbel detail and clay pots. There is a carport addition on the side.					
Condition						
Precinct/Parent Pl.	Heritage Precinct		Langsford	Street		
Listing types	Local Heritage Survey		Adopted [I	DATE]		
	Heritage List		Adopted [I	DATE]		
	Heritage Council of Western Australia					
	National Trust of Australia (WA)					
Date	Start 1914		Finish		Circa	

	ADDITIONAL INFORMATION			
Archaeology				
Other keywords				
Demolition				
Designer				
Builder/maker				
References	Author	Title		
		Town of Claremont Rate Books		
		Post Office Directories		
Owners				

		ADDITIONA	L IMAGE/S		
Caption					
Image year		Image by		Copyright	
[PHOTO]					



RESIDENCE, 2 LANGSFORD STREET



	SIGNIFICANCE
Significance Level	Moderate Significance: Category 3
Description	Contributes to the heritage of the locality. Lower integrity/authenticity, not necessarily detracting from
	the overall significance of the place.

LOCATIONAL INFORMATION		
LHS No.	310	
Name of item	Residence	
HCWA No.	07749	
ToC Assess No.	2322	
Address	2 Langsford Street CLAREMONT 6010	
Location Desc.	Plan 1234 Lot 17	
Other names		
Place Type	Individual building	
Local Government	Town of Claremont	
Titles		
GIS Details		

	DESCRIPTION
Current use	Residential
Former use	Residential
Constr. Materials	Brick and metal
Architectural style	Federation Bungalow
Theme	1898-1918: Creating a Town
Values	
Statement of	Good example of a Federation Bungalow contributing to the streetscape. The interior of the place is
Significance	not of heritage significance.
	Included in the Heritage List for reasons of having been constructed before 1910, meeting the
	requirements of Section 78 Clause 3(a) of LPS3.



History	Langsford Street was originally	Notre Dame Street	t and adjacent to the	Roman Cath	nolic Reserve. I	n
	1907, it was renamed Langsfor lay preacher, member of the R					ist
	Many of the pre-1914 houses in families, who chose the street that area. One of the early residents	o be close to their f	amilies of origin in th	e immediate	ly surrounding	
	Rowe Park was named after the former resident of Langsford Street, builder and Claremont identity Sam Rowe. Rowe Park was created on the 15 November 1901 as a public reserve from undeveloped crown land. Claremont Tennis Club created in 1898 moved to new clubrooms and tennis courts were created on the reserve in 1902. The reserve was known as Claremont Lawn Tennis Ground to 1920. Claremont Tennis Club is likely to have moved their clubrooms during 1920 although tennis courts were still present on the reserve in 1934. The park in its present shape and size was created in 1977 as Rowe Park.					
	Many residences in the Langsford Street were constructed during a period of rapid growth within the Town. Population and housing grew steadily with 701 households and businesses in 1905, 872 in 1910 and 1,240 in 1915. The largest area containing houses of this period is the area bounded by Mary, Gugeri, Melville and Loch Streets and Stirling Highway. Surviving heritage homes from this period indicate that housing types were mainly Federation Bungalow and Federation Queen Anne with three to five rooms.					
Integrity & Authenticity						
Description	Single-storey painted brick residence with hipped metal roof. Roof features half-timbered on roughcast gable frontage to both streets with bullnose verandah wrapping corner with hip detail at truncated corner. Concrete verandah has turned timber posts with decorative brackets. Gable wall on primary street has boxed bay window with hipped awning. Tall chimneys are painted and have rendered panel between mouldings with a pair of clay pots.			y		
Condition						
Precinct/Parent Pl.	Heritage Precinct		Langsford Street			
Listing types	Local Heritage Survey		Adopted [DATE]			
	Heritage List		Adopted [DATE]			
	Heritage Council of Western A					
D /	National Trust of Australia (WA)			•	
Date	Start 1907		Finish		Circa	Ш

	ADDITIONAL INFORMATION			
Archaeology				
Other keywords				
Demolition				
Designer				
Builder/maker				
References	Author	Title		
		Town of Claremont Rate Books		
		Post Office Directories		
Owners				

		ADDITIONA	L IMAGE/S		
Caption					
Image year		Image by		Copyright	
[PHOTO]					



RESIDENCE, 3 LANGSFORD STREET



	SIGNIFICANCE
Significance Level	Considerable Significance: Category 2
Description	Very important to the heritage of the locality. High degree of integrity/authenticity.

LOCATIONAL INFORMATION		
LHS No.	311	
Name of item	Residence	
HCWA No.	07750	
ToC Assess No.	2323	
Address	3 Langsford Street CLAREMONT 6010	
Location Desc.	Plan 3258 Lot 19	
Other names		
Place Type	Individual building	
Local Government	Town of Claremont	
Titles		
GIS Details		

DESCRIPTION		
Current use	Residential	
Former use	Residential	
Constr. Materials	Brick and tile	
Architectural style	Federation Bungalow	
Theme	1898-1918: Creating a Town	
Values		
Statement of	Fine example of a Federation Bungalow contributing to the streetscape. The interior of the place is not	
Significance	of heritage significance.	
	Included in the Heritage List for reasons of contributing to the townscape, meeting the requirements of	
	Section 78 Clause 3(c) of LPS3.	



	T					
History	Langsford Street was originally Notre Dame Street and adjacent to the Roman Catholic Reserve. In 1907, it was renamed Langsford Street in honour of Joseph Wood Langsford, accountant, Methodist lay preacher, member of the Road Board, second Mayor of Claremont and later MLC.					
	Many of the pre-1914 houses in Langsford Street were built for newlyweds, or those with young families, who chose the street to be close to their families of origin in the immediately surrounding area. One of the early residents was Arthur Langsford, son of the street's namesake.					
	Rowe Park was named after the former resident of Langsford Street, builder and Claremont identity Sam Rowe. Rowe Park was created on the 15 November 1901 as a public reserve from undeveloped crown land. Claremont Tennis Club created in 1898 moved to new clubrooms and tennis courts were created on the reserve in 1902. The reserve was known as Claremont Lawn Tennis Ground to 1920. Claremont Tennis Club is likely to have moved their clubrooms during 1920 although tennis courts were still present on the reserve in 1934. The park in its present shape and size was created in 1977 as Rowe Park.					
	Many residences in the Langsford Str. Town. Population and housing grew s 1910 and 1,240 in 1915. The largest a Mary, Gugeri, Melville and Loch Stree period indicate that housing types wer three to five rooms.	teadily with 70 area containing ts and Stirling)1 househol g houses of Highway. S	ds and businesses this period is the ar Surviving heritage ho	in 1905, 872 in ea bounded by omes from this	,
Integrity & Authenticity						
Description	Single-storey, face brick with rendered verandahs, with two dominant front gawith central protruding room while ent side. The timber verandah has square have a small rendered corbel at the rich	ables, one sma ry is recessed timber posts	aller one in t on the side and curved	ront of the other. Fr , as are French doo	ont gable align ors on the other	
Condition						
Precinct/Parent Pl.	Heritage Precinct		Langsford	Street		
Listing types	Local Heritage Survey Adopted [DATE]		-			
	Heritage List		Adopted [I	DATE]		
	Heritage Council of Western Australia					
	National Trust of Australia (WA)					
Date	Start 1915		Finish		Circa	

ADDITIONAL INFORMATION			
Archaeology			
Other keywords			
Demolition			
Designer			
Builder/maker			
References	Author	Title	
		Town of Claremont Rate Books	
		Post Office Directories	
Owners			

		ADDITIONA	L IMAGE/S		
Caption					
Image year		Image by		Copyright	
[PHOTO]					



RESIDENCE, 4 LANGSFORD STREET



SIGNIFICANCE		
Significance Level	Moderate Significance: Category 3	
Description	Contributes to the heritage of the locality. Lower integrity/authenticity, not necessarily detracting from	
	the overall significance of the place.	

	LOCATIONAL INFORMATION		
LHS No.	312		
Name of item	Residence		
HCWA No.	25699		
ToC Assess No.	2324		
Address	4 Langsford Street CLAREMONT 6010		
Location Desc.	Plan 1234 Lot 16		
Other names			
Place Type	Individual building		
Local Government	Town of Claremont		
Titles			
GIS Details			

DESCRIPTION		
Current use	Residential	
Former use	Residential	
Constr. Materials	Brick and tile	
Architectural style	Federation Bungalow	
Theme	1898-1918: Creating a Town	
Values		
Statement of	Good example of a Federation Bungalow contributing to the streetscape. The interior of the place is	
Significance	not of heritage significance.	
	Included in the Heritage List for reasons of having been constructed before 1910, meeting the	
	requirements of Section 78 Clause 3(a) of LPS3.	



History	Langsford Street was originally Notre 1907, it was renamed Langsford Street lay preacher, member of the Road Bo Many of the pre-1914 houses in Langfamilies, who chose the street to be clarea. One of the early residents was A Rowe Park was named after the forme Sam Rowe. Rowe Park was created or crown land. Claremont Tennis Club crown land. Claremont Tennis Club crown land. Claremont Tennis Club is likely to have were still present on the reserve in 1902. The reclaremont Tennis Club is likely to have were still present on the reserve in 1903. Many residences in the Langsford Street Town. Population and housing grew so 1910 and 1,240 in 1915. The largest a Mary, Gugeri, Melville and Loch Street.	et in honour of Joseph Vard, second Mayor of Cosford Street were built foose to their families of courthur Langsford, son of er resident of Langsford on the 15 November 190 eated in 1898 moved to eserve was known as Coe moved their clubroom 34. The park in its presented were constructed duteadily with 701 househurea containing houses	Vood Langsford, accordance and later MI or newlyweds, or thosorigin in the immediate the street's namesake Street, builder and Color as a public reservenew clubrooms and laremont Lawn Tennics during 1920 althougent shape and size was a period of rapid olds and businesses of this period is the ar	ountant, Method LC. se with young ely surrounding se. claremont identife from undevelop tennis courts we s Ground to 192 gh tennis courts as created in 19 growth within the in 1905, 872 in rea bounded by	ty ped ere 20. 377
Integrity & Authenticity	three to five rooms.				
Description	Single-storey painted brick residence curved half-timber detail on roughcast brackets extends across the return fro	and a facetted bay belo	ow. A separate tiled a		
Condition			,		
Precinct/Parent Pl.	Heritage Precinct	Langsfo	d Street		
Listing types	Local Heritage Survey	Adopted	[DATE]		
	Heritage List	Adopted	[DATE]	-	
	Heritage Council of Western Australia				
	National Trust of Australia (WA)				
Date	Start 1907	Finish	1	Circa	

ADDITIONAL INFORMATION			
Archaeology			
Other keywords			
Demolition			
Designer			
Builder/maker			
References	Author	Title	
		Town of Claremont Rate Books	
		Post Office Directories	
Owners		·	

	ADDITIONA	L IMAGE/S	
Caption			
Image year	Image by	Copyright	
[PHOTO]			



RESIDENCE, 5A&B LANGSFORD STREET



	SIGNIFICANCE
Significance Level	Moderate Significance: Category 3
Description	Contributes to the heritage of the locality. Lower integrity/authenticity, not necessarily detracting from
	the overall significance of the place.

LOCATIONAL INFORMATION		
LHS No.	313	
Name of item	Residence	
HCWA No.	25691	
ToC Assess No.	2325	
Address	5a&b Langsford Street CLAREMONT 6010	
Location Desc.	Plan 89605 Lot 102 & Plan 89605 Lot 100	
Other names		
Place Type	Individual building	
Local Government	Town of Claremont	
Titles		
GIS Details		

	DESCRIPTION
Current use	Residential
Former use	Residential
Constr. Materials	Brick and tile
Architectural style	Mid 20th Century architecture
Theme	1940-1965: An Old Suburb
Values	
Statement of	1942 duplex designed with Mediterranean style influences. The interior of the place is not of heritage
Significance	significance.
	Included in the Heritage List for reasons of contributing to the townscape, meeting the requirements of
	Section 78 Clause 3(c) of LPS3.



History	Langsford Street was originally Notre Dame Street and adjacent to the Roman Catholic Reserve. In 1907, it was renamed Langsford Street in honour of Joseph Wood Langsford, accountant, Methodist lay preacher, member of the Road Board, second Mayor of Claremont and later MLC. Many of the pre-1914 houses in Langsford Street were built for newlyweds, or those with young families, who chose the street to be close to their families of origin in the immediately surrounding area. One of the early residents was Arthur Langsford, son of the street's namesake. Rowe Park was named after the former resident of Langsford Street, builder and Claremont identity Sam Rowe. Rowe Park was created on the 15 November 1901 as a public reserve from undeveloped crown land. Claremont Tennis Club created in 1898 moved to new clubrooms and tennis courts were created on the reserve in 1902. The reserve was known as Claremont Lawn Tennis Ground to 1920. Claremont Tennis Club is likely to have moved their clubrooms during 1920 although tennis courts were still present on the reserve in 1934. The park in its present shape and size was created in 1977 as Rowe Park. Many residences in the Langsford Street were constructed during a period of rapid growth within the Town. Population and housing grew steadily with 701 households and businesses in 1905, 872 in 1910 and 1,240 in 1915. The largest area containing houses of this period is the area bounded by Mary, Gugeri, Melville and Loch Streets and Stirling Highway. Surviving heritage homes from this period indicate that housing types were mainly Federation Bungalow and Federation Queen Anne with				
Integrity & Authenticity					
Description	Single-storey masonry mirror front duplex pair residence with a hipped Marseille tiled roof. The masonry walls are face brick to dado and rendered above. The juncture of the duplex pair is seamless with the expansive front gable apex at the centre of the two. A timber framed tiled window awning extends horizontally across the frontage of both. Each side has a recessed arched porch entry.				
Condition					
Precinct/Parent Pl.	Heritage Precinct	Langsfo	rd Street		
Listing types	Local Heritage Survey	Adopted	Adopted [DATE]		
	Heritage List	Adopted	[DATE]		
	Heritage Council of Western Australia				
	National Trust of Australia (WA)				
Date	Start 1942	Finish	1	Circa	V

	ADDITIONAL INFORMATION				
Archaeology					
Other keywords					
Demolition					
Designer					
Builder/maker					
References	Author	Title			
		Town of Claremont Rate Books			
		Post Office Directories			
Owners					

	ADDITIONA	L IMAGE/S		
Caption				
Image year	Image by		Copyright	
	[PHO	TO]		



RESIDENCE, 6 LANGSFORD STREET



	SIGNIFICANCE
Significance Level	Moderate Significance: Category 3
Description	Contributes to the heritage of the locality. Lower integrity/authenticity, not necessarily detracting from
	the overall significance of the place.

	LOCATIONAL INFORMATION		
LHS No.	314		
Name of item	Residence		
HCWA No.	07751		
ToC Assess No.	2327		
Address	6 Langsford Street CLAREMONT 6010		
Location Desc.	Plan 1234 Lot 15		
Other names			
Place Type	Individual building		
Local Government	Town of Claremont		
Titles			
GIS Details			

	DESCRIPTION
Current use	Residential
Former use	Residential
Constr. Materials	Brick and metal
Architectural style	Federation Bungalow
Theme	1898-1918: Creating a Town
Values	
Statement of	Good example of a Federation Bungalow contributing to the streetscape. The interior of the place is
Significance	not of heritage significance.
	Included in the Heritage List for reasons of having been constructed before 1910, meeting the
	requirements of Section 78 Clause 3(a) of LPS3.



History	Langsford Street was originally Notre Dame Street and adjacent to the Roman Catholic Reserve. In 1907, it was renamed Langsford Street in honour of Joseph Wood Langsford, accountant, Methodist lay preacher, member of the Road Board, second Mayor of Claremont and later MLC. Many of the pre-1914 houses in Langsford Street were built for newlyweds, or those with young families, who chose the street to be close to their families of origin in the immediately surrounding area. One of the early residents was Arthur Langsford, son of the street's namesake. Rowe Park was named after the former resident of Langsford Street, builder and Claremont identity Sam Rowe. Rowe Park was created on the 15 November 1901 as a public reserve from undeveloped crown land. Claremont Tennis Club created in 1898 moved to new clubrooms and tennis courts were created on the reserve in 1902. The reserve was known as Claremont Lawn Tennis Ground to 1920. Claremont Tennis Club is likely to have moved their clubrooms during 1920 although tennis courts were still present on the reserve in 1934. The park in its present shape and size was created in 1977 as Rowe Park. Many residences in the Langsford Street were constructed during a period of rapid growth within the Town. Population and housing grew steadily with 701 households and businesses in 1905, 872 in 1910 and 1,240 in 1915. The largest area containing houses of this period is the area bounded by Mary, Gugeri, Melville and Loch Streets and Stirling Highway. Surviving heritage homes from this period indicate that housing types were mainly Federation Bungalow and Federation Queen Anne with three to five rooms.					
Integrity & Authenticity						
Description	Single-storey painted brick residence with hipped metal roof. Roof features a gable frontage with decorative patterned timber over roughcast, and an awning over the window. Return front verandah roof is at break pitch off the main roof. Gothic arched spaced vertical timber valance supported by turned timber posts. French doors open onto verandah. Tall-corbelled chimney has been painted. Lean-to carport adjoins side of the residence. Brick front fence.					
Condition						
Precinct/Parent Pl.	Heritage Precinct		Langsford Street			-
Listing types	Local Heritage Survey Heritage List		Adopted [DATE] Adopted [DATE]			
	Heritage List Heritage Council of Western Australia		Auopieu [i	DATE		
	National Trust of Australia (WA)					
Date	Start 1908		Finish		Circa	
Date	Start 1900		FIIIISII		Circa	

	ADDITIONAL INFORMATION			
Archaeology				
Other keywords				
Demolition				
Designer				
Builder/maker				
References	Author	Title		
		Town of Claremont Rate Books		
		Post Office Directories		
Owners				

		ADDITIONA	L IMAGE/S	
Caption				
Image year	Image by Copyright			
[PHOTO]				



LANGSFORD, 7 LANGSFORD STREET



	SIGNIFICANCE
Significance Level	Considerable Significance: Category 2
Description	Very important to the heritage of the locality. High degree of integrity/authenticity.

	LOCATIONAL INFORMATION		
LHS No.	315		
Name of item	Langsford		
HCWA No.	07752		
ToC Assess No.	2328		
Address	7 Langsford Street CLAREMONT 6010		
Location Desc.	Plan 3258 Lot 17		
Other names			
Place Type	Individual building		
Local Government	Town of Claremont		
Titles			
GIS Details			

DESCRIPTION		
Current use	Residential	
Former use	Residential	
Constr. Materials	Brick and metal	
Architectural style	Federation Bungalow	
Theme	1898-1918: Creating a Town	
Values		
Statement of	Fine example of a Federation Bungalow contributing to the streetscape. The interior of the place is not	
Significance	of heritage significance.	
	Included in the Heritage List for reasons of contributing to the townscape, meeting the requirements of	
	Section 78 Clause 3(c) of LPS3.	



History	Langsford Street was originally Notre 1907, it was renamed Langsford Street lay preacher, member of the Road Bo Many of the pre-1914 houses in Langfamilies, who chose the street to be cl area. One of the early residents was A Rowe Park was named after the formed Sam Rowe. Rowe Park was created on the reserve in 1902. The recommendation of the comment Tennis Club is likely to have were still present on the reserve in 1903. The recommendation of the Langsford Str. Many residences in the Langsford Str. Town. Population and housing grew sometimes of the language of the la	et in honour of ard, second Mard, second Mardon Street wose to their factor resident of an the 15 November 15 Nove	f Joseph Wo Mayor of Cla rere built for milies of ori ord, son of the Langsford S ember 1901 Is moved to no nown as Cla relubrooms in its present structed duri 01 househol g houses of Highway. S	and Langsford, accorement and later MI newlyweds, or those in the immediate the street's namesake treet, builder and Cas a public reserve new clubrooms and remont Lawn Tenniduring 1920 althought shape and size was a period of rapid ds and businesses this period is the arcurviving heritage here	suntant, Method LC. e with young ely surrounding e. laremont identi- from undevelo- tennis courts was s Ground to 192 gh tennis courts as created in 192 growth within to in 1905, 872 in the bounded by the bounded by the bounded by the bounded by the bounded by	ty ped ere 20. 377
Integrity & Authenticity						
Description	Single-storey tuckpointed brick with rendered banding and a hipped Zincalume roof. The roof features a half-timbered on roughcast gable frontage with a bracketed awning over the pair of double hung windows on the gable wall. The return front verandah has a bullnose roof with a decorative turned timber valance, curved brackets and turned timber posts. Original front fence: timber frame and chainlink mesh. Tall face brick chimneys have moulded corbelling.					
Condition						
Precinct/Parent Pl.	Heritage Precinct		Langsford Street			
Listing types	Local Heritage Survey		Adopted [DATE]			
	Heritage List		Adopted [DATE]			
	Heritage Council of Western Australia					
	National Trust of Australia (WA)					
Date	Start 1916		Finish		Circa	

ADDITIONAL INFORMATION				
Archaeology				
Other keywords				
Demolition				
Designer				
Builder/maker				
References	Author	Title		
		Town of Claremont Rate Books		
		Post Office Directories		
Owners				

ADDITIONAL IMAGE/S					
Caption					
Image year		Image by		Copyright	
[PHOTO]					



RESIDENCE, 8 LANGSFORD STREET



SIGNIFICANCE			
Significance Level	Moderate Significance: Category 3		
Description	Contributes to the heritage of the locality. Lower integrity/authenticity, not necessarily detracting from		
	the overall significance of the place.		

LOCATIONAL INFORMATION		
LHS No.	316	
Name of item	Residence	
HCWA No.	07753	
ToC Assess No.	2329	
Address	8 Langsford Street CLAREMONT 6010	
Location Desc.	Plan 1234 Lot 14	
Other names		
Place Type	Individual building	
Local Government	Town of Claremont	
Titles		
GIS Details		

DESCRIPTION		
Current use	Residential	
Former use	Residential	
Constr. Materials	Brick and metal	
Architectural style	Federation Bungalow	
Theme	1898-1918: Creating a Town	
Values		
Statement of	Good example of a Federation Bungalow contributing to the streetscape. The interior of the place is	
Significance	not of heritage significance.	
	Included in the Heritage List for reasons of having been constructed before 1910, meeting the	
	requirements of Section 78 Clause 3(a) of LPS3.	



History	Langsford Street was originally Notre Dame Street and adjacent to the Roman Catholic Reserve. In 1907, it was renamed Langsford Street in honour of Joseph Wood Langsford, accountant, Methodist lay preacher, member of the Road Board, second Mayor of Claremont and later MLC. Many of the pre-1914 houses in Langsford Street were built for newlyweds, or those with young families, who chose the street to be close to their families of origin in the immediately surrounding area. One of the early residents was Arthur Langsford, son of the street's namesake. Rowe Park was named after the former resident of Langsford Street, builder and Claremont identity Sam Rowe. Rowe Park was created on the 15 November 1901 as a public reserve from undeveloped crown land. Claremont Tennis Club created in 1898 moved to new clubrooms and tennis courts were created on the reserve in 1902. The reserve was known as Claremont Lawn Tennis Ground to 1920. Claremont Tennis Club is likely to have moved their clubrooms during 1920 although tennis courts were still present on the reserve in 1934. The park in its present shape and size was created in 1977 as Rowe Park. Many residences in the Langsford Street were constructed during a period of rapid growth within the Town. Population and housing grew steadily with 701 households and businesses in 1905, 872 in 1910 and 1,240 in 1915. The largest area containing houses of this period is the area bounded by Mary, Gugeri, Melville and Loch Streets and Stirling Highway. Surviving heritage homes from this period indicate that housing types were mainly Federation Bungalow and Federation Queen Anne with three to five rooms.					
Integrity & Authenticity						
Description	The single-storey painted brick and rendered banded building has a symmetrical frontage and the simple hipped roof is Zincalume clad. The full front verandah with a concrete floor has a separate hipped bullnose roof supported by slender square posts with decorative lace brackets and valance. The painted chimney has moulded corbel detail.					
Condition						
Precinct/Parent Pl.	Heritage Precinct		Langsford	Street		
Listing types	Local Heritage Survey		Adopted [I	DATE]		
	Heritage List		Adopted [I	DATE]		
	Heritage Council of Western Australia					
	National Trust of Australia (WA)					
Date	Start 1904		Finish		Circa	

	ADDITIONAL INFORMATION			
Archaeology				
Other keywords				
Demolition				
Designer				
Builder/maker				
References	Author	Title		
		Town of Claremont Rate Books		
		Post Office Directories		
Owners				

		ADDITIONA	L IMAGE/S		
Caption					
Image year		Image by		Copyright	
[PHOTO]					



RESIDENCE, 9 LANGSFORD STREET



	SIGNIFICANCE
Significance Level	Moderate Significance: Category 3
Description	Contributes to the heritage of the locality. Lower integrity/authenticity, not necessarily detracting from
	the overall significance of the place.

	LOCATIONAL INFORMATION		
LHS No.	317		
Name of item	Residence		
HCWA No.	07754		
ToC Assess No.	2330		
Address	9 Langsford Street CLAREMONT 6010		
Location Desc.	Plan 3258 Lot 16		
Other names			
Place Type	Individual building		
Local Government	Town of Claremont		
Titles			
GIS Details			

	DESCRIPTION
Current use	Residential
Former use	Residential
Constr. Materials	Brick and metal
Architectural style	Federation Bungalow
Theme	1898-1918: Creating a Town
Values	
Statement of	Good example of a Federation Bungalow contributing to the streetscape. The interior of the place is
Significance	not of heritage significance.
	Included in the Heritage List for reasons of having been constructed before 1910, meeting the
	requirements of Section 78 Clause 3(a) of LPS3.



History	Langsford Street was originally Notre 1907, it was renamed Langsford Stree					
	lay preacher, member of the Road Bo					
	Many of the pre-1914 houses in Langsford Street were built for newlyweds, or those with young families, who chose the street to be close to their families of origin in the immediately surrounding area. One of the early residents was Arthur Langsford, son of the street's namesake.				١	
	Rowe Park was named after the former resident of Langsford Street, builder and Claremont identity Sam Rowe. Rowe Park was created on the 15 November 1901 as a public reserve from undeveloped crown land. Claremont Tennis Club created in 1898 moved to new clubrooms and tennis courts were created on the reserve in 1902. The reserve was known as Claremont Lawn Tennis Ground to 1920. Claremont Tennis Club is likely to have moved their clubrooms during 1920 although tennis courts were still present on the reserve in 1934. The park in its present shape and size was created in 1977 as Rowe Park					
	Many residences in the Langsford Street were constructed during a period of rapid growth within the Town. Population and housing grew steadily with 701 households and businesses in 1905, 872 in 1910 and 1,240 in 1915. The largest area containing houses of this period is the area bounded by Mary, Gugeri, Melville and Loch Streets and Stirling Highway. Surviving heritage homes from this period indicate that housing types were mainly Federation Bungalow and Federation Queen Anne with three to five rooms.					
Integrity & Authenticity						
Description	The single-storey tuckpointed brick an hipped roof is Zincalume clad. The full timbered gablets over the stepped bay hung sash windows, and the front doc The timber verandah is accessed by a unusual decorative brackets. The vera brick chimney has moulded corbel det	I front veranda ys that flank the or has a staine a sweeping se andah is enclo	ah is an extended control from the contr	ension of the main ro ont door. The bays h ail as for the sideligh anked by square tim	oof with two ha nave pairs of do nts and fanlight ber posts with	lf- ouble s.
Condition	•					
Precinct/Parent Pl.	Heritage Precinct		Langsford	Street		
Listing types	Local Heritage Survey		Adopted [I	DATE]		
	Heritage List		Adopted [I	DATE]		
	Heritage Council of Western Australia					
	National Trust of Australia (WA)					
Date	Start 1912		Finish		Circa	

	ADDITIONAL INFORMATION				
Archaeology					
Other keywords					
Demolition					
Designer					
Builder/maker					
References	Author	Title			
		Town of Claremont Rate Books			
		Post Office Directories			
Owners					

ADDITIONAL IMAGE/S				
Caption				
Image year		Image by	Copyright	
[PHOTO]				



RESIDENCE, 10 LANGSFORD STREET



	SIGNIFICANCE
Significance Level	Moderate Significance: Category 3
Description	Contributes to the heritage of the locality. Lower integrity/authenticity, not necessarily detracting from
	the overall significance of the place.

LOCATIONAL INFORMATION		
LHS No.	318	
Name of item	Residence	
HCWA No.	07755	
ToC Assess No.	2331	
Address	10 Langsford Street CLAREMONT 6010	
Location Desc.	Plan 1234 Lot 13	
Other names		
Place Type	Individual building	
Local Government	Town of Claremont	
Titles		
GIS Details		

	DESCRIPTION
Current use	Residential
Former use	Residential
Constr. Materials	Brick and metal
Architectural style	Federation Bungalow
Theme	1898-1918: Creating a Town
Values	
Statement of	Good example of a Federation Bungalow contributing to the streetscape. The interior of the place is
Significance	not of heritage significance.
	Included in the Heritage List for reasons of having been constructed before 1910, meeting the
	requirements of Section 78 Clause 3(a) of LPS3.



History	Langsford Street was originally Notre 1907, it was renamed Langsford Street lay preacher, member of the Road Bo Many of the pre-1914 houses in Langfamilies, who chose the street to be clarea. One of the early residents was A Rowe Park was named after the forme Sam Rowe. Rowe Park was created or crown land. Claremont Tennis Club or created on the reserve in 1902. The reclaremont Tennis Club is likely to have were still present on the reserve in 19 as Rowe Park. Many residences in the Langsford Str. Town. Population and housing grew s 1910 and 1,240 in 1915. The largest a Mary, Gugeri, Melville and Loch Stree period indicate that housing types wer	et in honour of Joseph ard, second Mayor of sford Street were built ose to their families of arthur Langsford, son of er resident of Langsfor in the 15 November 19 eated in 1898 moved eserve was known as of e moved their clubroo 34. The park in its present eet were constructed of teadily with 701 house area containing houses ts and Stirling Highwa	Wood Langsford, according to the street, builder and Control and public reserved on new clubrooms and Claremont Lawn Tenning during 1920 although the shape and size wouring a period of rapid holds and businesses of this period is the all of Control and period is the all of Surviving heritage h	countant, Method LC. See with young ely surrounding see. Claremont identite from undevelop tennis courts we see Ground to 192 gh tennis courts as created in 194 growth within the in 1905, 872 in rea bounded by omes from this	ty ped ere 20.
Integrity & Authenticity					
Description	Single-storey painted brick with a hipped Zincalume roof. The roof features a half-timbered on roughcast gable frontage with finial above a facetted bay window. The return front verandah has a skillion roof with decorative brackets and turned timber posts. Tall face brick chimneys have moulded corbelling and clay pots.				
Condition					
Precinct/Parent Pl.	Heritage Precinct	Langsf	ord Street		
Listing types	Local Heritage Survey	Adopte	d [DATE]		
	Heritage List		d [DATE]		
	Heritage Council of Western Australia	,	<u>.</u>		
	National Trust of Australia (WA)				
Date	Start 1905	Finis	h	Circa	П

	ADDITIONAL INFORMATION				
Archaeology					
Other keywords					
Demolition					
Designer					
Builder/maker					
References	Author	Title			
		Town of Claremont Rate Books			
		Post Office Directories			
Owners					

ADDITIONAL IMAGE/S					
Caption					
Image year		Image by		Copyright	
[PHOTO]					



RESIDENCE, 11 LANGSFORD STREET



	SIGNIFICANCE
Significance Level	Moderate Significance: Category 3
Description	Contributes to the heritage of the locality. Lower integrity/authenticity, not necessarily detracting from
	the overall significance of the place.

	LOCATIONAL INFORMATION
LHS No.	319
Name of item	Residence
HCWA No.	07756
ToC Assess No.	2332
Address	11 Langsford Street CLAREMONT 6010
Location Desc.	Plan 41725 Lot 40
Other names	
Place Type	Individual building
Local Government	Town of Claremont
Titles	
GIS Details	

	DESCRIPTION
Current use	Residential
Former use	Residential
Constr. Materials	Brick and metal
Architectural style	Federation Bungalow
Theme	1898-1918: Creating a Town
Values	
Statement of	Good example of a Federation Bungalow contributing to the streetscape. The interior of the place is
Significance	not of heritage significance.
	Included in the Heritage List for reasons of contributing to the townscape, meeting the requirements of
	Section 78 Clause 3(c) of LPS3.



History	Langsford Street was originally Notre Dame Street and adjacent to the Roman Catholic Reserve. In 1907, it was renamed Langsford Street in honour of Joseph Wood Langsford, accountant, Methodist lay preacher, member of the Road Board, second Mayor of Claremont and later MLC. Many of the pre-1914 houses in Langsford Street were built for newlyweds, or those with young families, who chose the street to be close to their families of origin in the immediately surrounding area. One of the early residents was Arthur Langsford, son of the street's namesake. Rowe Park was named after the former resident of Langsford Street, builder and Claremont identity Sam Rowe. Rowe Park was created on the 15 November 1901 as a public reserve from undeveloped crown land. Claremont Tennis Club created in 1898 moved to new clubrooms and tennis courts were created on the reserve in 1902. The reserve was known as Claremont Lawn Tennis Ground to 1920. Claremont Tennis Club is likely to have moved their clubrooms during 1920 although tennis courts were still present on the reserve in 1934. The park in its present shape and size was created in 1977 as Rowe Park. Many residences in the Langsford Street were constructed during a period of rapid growth within the Town. Population and housing grew steadily with 701 households and businesses in 1905, 872 in 1910 and 1,240 in 1915. The largest area containing houses of this period is the area bounded by Mary, Gugeri, Melville and Loch Streets and Stirling Highway. Surviving heritage homes from this				ty ped ere 20. 3	
Integrity &	period indicate that housing types were mainly Federation Bungalow and Federation Queen Anne with three to five rooms. Substantial additions to street frontage (1995-2000, aerial photography). Low to moderate authenticity.					
Authenticity	22223 2223 to 53.00t normage (1000 2000), donat protography). 2011 to moderate dathornoity.					
Description	Single-storey with painted brickwork and rendered band. The hipped roof is clad with Zincalume sheeting. The roof features two small gables on corner truncations, and a break pitch over verandahs. The turned timber posts have triangle brackets with vertical timber infill.					
Condition						
Precinct/Parent Pl.	Heritage Precinct		Langsford Street			
Listing types	Local Heritage Survey		Adopted [DATE]			
	Heritage List		Adopted [DATE]			
	Heritage Council of Western Australia					
	National Trust of Australia (WA)					
Date	Start 1913		Finish		Circa	

	ADDITIONAL INFORMATION				
Archaeology					
Other keywords					
Demolition					
Designer					
Builder/maker					
References	Author	Title			
		Town of Claremont Rate Books			
		Post Office Directories			
Owners					

		ADDITIONA	L IMAGE/S		
Caption					
Image year		Image by		Copyright	
	[PHOTO]				



RESIDENCE, 12 LANGSFORD STREET



	SIGNIFICANCE
Significance Level	Considerable Significance: Category 2
Description	Very important to the heritage of the locality. High degree of integrity/authenticity.

	LOCATIONAL INFORMATION		
LHS No.	320		
Name of item	Residence		
HCWA No.	07757		
ToC Assess No.	2336		
Address	12 Langsford Street CLAREMONT 6010		
Location Desc.	Plan 1234 Lot 12		
Other names			
Place Type	Individual building		
Local Government	Town of Claremont		
Titles			
GIS Details			

	DESCRIPTION
Current use	Residential
Former use	Residential
Constr. Materials	Brick and metal
Architectural style	Federation Queen Anne
Theme	1898-1918: Creating a Town
Values	
Statement of	Fine example of a Federation Queen Anne residence contributing to the streetscape. The interior of
Significance	the place is not of heritage significance.
	Included in the Heritage List for reasons of contributing to the townscape, meeting the requirements of
	Section 78 Clause 3(c) of LPS3.



History	Langsford Street was originally Notre 1907, it was renamed Langsford Street lay preacher, member of the Road Bo Many of the pre-1914 houses in Langfamilies, who chose the street to be clarea. One of the early residents was A Rowe Park was named after the form Sam Rowe. Rowe Park was created or crown land. Claremont Tennis Club crown land. Claremont Tennis Club is likely to have were still present on the reserve in 19 as Rowe Park. Many residences in the Langsford Str. Town. Population and housing grew s 1910 and 1,240 in 1915. The largest a Mary, Gugeri, Melville and Loch Stree period indicate that housing types wer three to five rooms.	et in honour of ard, second Nard, second Nard, second Nard Street was to their factor resident of an the 15 Noveleated in 1898 eserve was knew moved their 34. The park is eet were consteadily with 70 area containints and Stirling	f Joseph Wo Mayor of Cla were built for milies of ori ord, son of the Langsford Sember 1901 moved to reason as Cla reclubrooms in its present structed duri Of household g houses of g Highway. S	pod Langsford, accorrement and later MI newlyweds, or those gin in the immediate the street, builder and Cas a public reserve new clubrooms and remont Lawn Tenniduring 1920 althought shape and size was a period of rapid distant businesses this period is the ansourcing heritage here.	suntant, Method LC. se with young ely surrounding se. slaremont identi from undevelo tennis courts w s Ground to 19 gh tennis courts as created in 19 growth within to in 1905, 872 in rea bounded by omes from this	ity pped ere 20. s 977
Integrity & Authenticity						
Description	Single-storey painted brick and quoine truncated corner gable, with the same and side flanking the truncation. The tarched vertical timbered valance between front door has stained glass panelling	vented detail runcated oper een, as for th	and finial. <i>A</i> ning forms t e remaining	A bullnose verandah hree bays with turne bay along the flank	wraps the fror ed timber posts	nt and
Condition						
Precinct/Parent Pl.	Heritage Precinct		Langsford			
Listing types	Local Heritage Survey		Adopted [DATE]			
	Heritage List		Adopted [I	DATE]		
	Heritage Council of Western Australia					
	National Trust of Australia (WA)			T	T	
Date	Start 1912		Finish		Circa	

	ADDITIONAL INFORMATION			
Archaeology				
Other keywords				
Demolition				
Designer				
Builder/maker				
References	Author	Title		
		Town of Claremont Rate Books		
		Post Office Directories		
Owners				

		ADDITIONA	L IMAGE/S		
Caption					
Image year		Image by		Copyright	
[PHOTO]					



RESIDENCE, 13 LANGSFORD STREET



	SIGNIFICANCE
Significance Level	Moderate Significance: Category 3
Description	Contributes to the heritage of the locality. Lower integrity/authenticity, not necessarily detracting from
	the overall significance of the place.

	LOCATIONAL INFORMATION		
LHS No.	321		
Name of item	Residence		
HCWA No.	25701		
ToC Assess No.	2332		
Address	13 Langsford Street CLAREMONT 6010		
Location Desc.	Plan 3258 Lot 13		
Other names			
Place Type	Individual building		
Local Government	Town of Claremont		
Titles			
GIS Details			

	DESCRIPTION
Current use	Residential
Former use	Residential
Constr. Materials	Brick and tile
Architectural style	Interwar California Bungalow
Theme	1919-39: Interwar boom and bust
Values	
Statement of	Although clearly modified, 13 Langsford Street is still easily readable as an Interwar California
Significance	Bungalow and contributes towards the streetscape. The interior of the place is not of heritage significance. Included in the Heritage List for reasons of contributing to the townscape, meeting the requirements of Section 78 Clause 3(c) of LPS3.



History	Rear extension and carport constructed	ed 1978.				
	Langsford Street was originally Notre Dame Street and adjacent to the Roman Catholic Reserve. In 1907, it was renamed Langsford Street in honour of Joseph Wood Langsford, accountant, Methodist lay preacher, member of the Road Board, second Mayor of Claremont and later MLC.					
	families, who chose the street to be cl	Many of the pre-1914 houses in Langsford Street were built for newlyweds, or those with young families, who chose the street to be close to their families of origin in the immediately surrounding area. One of the early residents was Arthur Langsford, son of the street's namesake.			j	
	Surviving heritage homes from this pe Bungalow and Federation Queen Ann				Federation	
Integrity & Authenticity						
Description	Single-storey masonry residence with a hipped Marseille tiled roof and expansive asymmetrical gable frontage. The masonry walls are face brick to dado and rendered above. The single front wall includes recessed verandah with columns as for main wall.					
Condition						
Precinct/Parent Pl.	Heritage Precinct		Langsford	Street		
Listing types	Local Heritage Survey		Adopted [DATE]			
	Heritage List		Adopted [DATE]			
	Heritage Council of Western Australia					
	National Trust of Australia (WA)			1		
Date	Start 1924		Finish		Circa	

	ADDITIONAL INFORMATION			
Archaeology				
Other keywords				
Demolition				
Designer				
Builder/maker				
References	Author	Title		
		Town of Claremont Rate Books		
		Post Office Directories		
Owners				

ADDITIONAL IMAGE/S			
Caption			
Image year	Image by	Copyright	
[PHOTO]			



RESIDENCE, 14 LANGSFORD STREET



	SIGNIFICANCE
Significance Level	Moderate Significance: Category 3
Description	Contributes to the heritage of the locality. Lower integrity/authenticity, not necessarily detracting from
	the overall significance of the place.

	LOCATIONAL INFORMATION		
LHS No.	322		
Name of item	Residence		
HCWA No.	07758		
ToC Assess No.	2338		
Address	14 Langsford Street CLAREMONT 6010		
Location Desc.	Plan 1234 Lot 11		
Other names			
Place Type	Individual building		
Local Government	Town of Claremont		
Titles			
GIS Details			

	DESCRIPTION
Current use	Residential
Former use	Residential
Constr. Materials	Brick and metal
Architectural style	Federation Bungalow
Theme	1898-1918: Creating a Town
Values	
Statement of	Good example of a Federation Bungalow contributing to the streetscape. The interior of the place is
Significance	not of heritage significance.
	Included in the Heritage List for reasons of having been constructed before 1910, meeting the
	requirements of Section 78 Clause 3(a) of LPS3.



History	Langsford Street was originally Notre Dame Street and adjacent to the Roman Catholic Reserve. In 1907, it was renamed Langsford Street in honour of Joseph Wood Langsford, accountant, Methodist lay preacher, member of the Road Board, second Mayor of Claremont and later MLC. Many of the pre-1914 houses in Langsford Street were built for newlyweds, or those with young families, who chose the street to be close to their families of origin in the immediately surrounding area. One of the early residents was Arthur Langsford, son of the street's namesake. Rowe Park was named after the former resident of Langsford Street, builder and Claremont identity Sam Rowe. Rowe Park was created on the 15 November 1901 as a public reserve from undeveloped crown land. Claremont Tennis Club created in 1898 moved to new clubrooms and tennis courts were created on the reserve in 1902. The reserve was known as Claremont Lawn Tennis Ground to 1920. Claremont Tennis Club is likely to have moved their clubrooms during 1920 although tennis courts were still present on the reserve in 1934. The park in its present shape and size was created in 1977 as Rowe Park. Many residences in the Langsford Street were constructed during a period of rapid growth within the Town. Population and housing grew steadily with 701 households and businesses in 1905, 872 in 1910 and 1,240 in 1915. The largest area containing houses of this period is the area bounded by Mary, Gugeri, Melville and Loch Streets and Stirling Highway. Surviving heritage homes from this period indicate that housing types were mainly Federation Bungalow and Federation Queen Anne with three to five rooms.			ity pped vere 20. s 977		
Integrity & Authenticity						
Description	Single-storey painted brick with rende half-timbered on roughcast gable from windows. The return front verandah hadiamond shaped detail and turned tim double carport in the setback space re	tage with a bra as a bullnose ber posts. Tal	acketed awi roof with de I face brick	ning over a set of th corative turned timb chimneys have mod	ree casement per valance with ulded corbelling	h
Condition						
Precinct/Parent Pl.	Heritage Precinct		Langsford			
Listing types	Local Heritage Survey		Adopted [I	DATE]		
	Heritage List		Adopted [I	DATE]		
	Heritage Council of Western Australia					
	National Trust of Australia (WA)					
Date	Start 1908		Finish		Circa	

	ADDITIONAL INFORMATION				
Archaeology					
Other keywords					
Demolition					
Designer					
Builder/maker					
References	Author	Title			
		Town of Claremont Rate Books			
		Post Office Directories			
Owners					

		ADDITIONA	L IMAGE/S		
Caption					
Image year		Image by		Copyright	
[PHOTO]					



RESIDENCE, 15 LANGSFORD STREET



	SIGNIFICANCE
Significance Level	Considerable Significance: Category 2
Description	Very important to the heritage of the locality. High degree of integrity/authenticity.

	LOCATIONAL INFORMATION		
LHS No.	323		
Name of item	Residence		
HCWA No.	07759		
ToC Assess No.	2339		
Address	15 Langsford Street CLAREMONT 6010		
Location Desc.	Plan 3258 Lot 12		
Other names			
Place Type	Individual building		
Local Government	Town of Claremont		
Titles			
GIS Details			

	DESCRIPTION
Current use	Residential
Former use	Residential
Constr. Materials	Brick and metal
Architectural style	Federation Bungalow
Theme	1898-1918: Creating a Town
Values	
Statement of	Fine example of a Federation Bungalow contributing to the streetscape. The interior of the place is not
Significance	of heritage significance.
	Included in the Heritage List for reasons of contributing to the townscape, meeting the requirements of
	Section 78 Clause 3(c) of LPS3.



History	Langsford Street was originally Notre Dame Street and adjacent to the Roman Catholic Reserve. In 1907, it was renamed Langsford Street in honour of Joseph Wood Langsford, accountant, Methodist lay preacher, member of the Road Board, second Mayor of Claremont and later MLC. Many of the pre-1914 houses in Langsford Street were built for newlyweds, or those with young families, who chose the street to be close to their families of origin in the immediately surrounding area. One of the early residents was Arthur Langsford, son of the street's namesake. Rowe Park was named after the former resident of Langsford Street, builder and Claremont identity Sam Rowe. Rowe Park was created on the 15 November 1901 as a public reserve from undeveloped crown land. Claremont Tennis Club created in 1898 moved to new clubrooms and tennis courts were created on the reserve in 1902. The reserve was known as Claremont Lawn Tennis Ground to 1920. Claremont Tennis Club is likely to have moved their clubrooms during 1920 although tennis courts were still present on the reserve in 1934. The park in its present shape and size was created in 1977 as Rowe Park. Many residences in the Langsford Street were constructed during a period of rapid growth within the Town. Population and housing grew steadily with 701 households and businesses in 1905, 872 in 1910 and 1,240 in 1915. The largest area containing houses of this period is the area bounded by Mary, Gugeri, Melville and Loch Streets and Stirling Highway. Surviving heritage homes from this period indicate that housing types were mainly Federation Bungalow and Federation Queen Anne with three to five rooms.			dist dist pped vere 920. s 977 the		
Integrity & Authenticity						
Description	Single-storey tuckpointed brick with rendered banding and gambrel hipped Zincalume roof. Roof features half-timbered on roughcast gable frontage with a decorative bracketed awning over the pair of double hung windows on the gable wall. The return front verandah has a bullnose roof with decorative vertical timber valance detailed in a flat curve incorporating the brackets to the chamfered posts. The verandah continues along the side. Landscaped garden.					
Condition						
Precinct/Parent Pl.	Heritage Precinct		Langsford			
Listing types	Local Heritage Survey		Adopted [DATE]			
	Heritage List		Adopted [DATE]		
	Heritage Council of Western Australia					
	National Trust of Australia (WA)			1		
Date	Start 1914		Finish		Circa	

	ADDITIONAL INFORMATION				
Archaeology					
Other keywords					
Demolition					
Designer					
Builder/maker					
References	Author	Title			
		Town of Claremont Rate Books			
		Post Office Directories			
Owners					

		ADDITIONA	L IMAGE/S		
Caption					
Image year		Image by		Copyright	
[PHOTO]					



RESIDENCE, 16 LANGSFORD STREET



	SIGNIFICANCE
Significance Level	Considerable Significance: Category 2
Description	Very important to the heritage of the locality. High degree of integrity/authenticity.

	LOCATIONAL INFORMATION		
LHS No.	324		
Name of item	Residence		
HCWA No.	07760		
ToC Assess No.	2340		
Address	16 Langsford Street CLAREMONT 6010		
Location Desc.	Plan 1234 Lot 10		
Other names			
Place Type	Individual building		
Local Government	Town of Claremont		
Titles			
GIS Details			

	DESCRIPTION
Current use	Residential
Former use	Residential
Constr. Materials	Brick and metal
Architectural style	Federation Bungalow
Theme	1898-1918: Creating a Town
Values	
Statement of	Fine example of a Federation Bungalow contributing to the streetscape. The interior of the place is not
Significance	of heritage significance.
	Included in the Heritage List for reasons of having been constructed before 1910, meeting the
	requirements of Section 78 Clause 3(a) of LPS3.



History	Langsford Street was originally Notre 1 1907, it was renamed Langsford Street lay preacher, member of the Road Box Many of the pre-1914 houses in Langs families, who chose the street to be clearea. One of the early residents was A Rowe Park was named after the formed Sam Rowe. Rowe Park was created on crown land. Claremont Tennis Club created on the reserve in 1902. The recommend Tennis Club is likely to have were still present on the reserve in 1903 as Rowe Park. Many residences in the Langsford Street Town. Population and housing grew standard, Gugeri, Melville and Loch Street period indicate that housing types were three to five rooms.	et in honour of ard, second Mard, second Mard, second Mardon Street wose to their factor and the 15 Novement of 1898 eserve was knew moved their 34. The park in the area containing ts and Stirling	f Joseph Wo Mayor of Clar rere built for milies of orig ord, son of the Langsford S ember 1901 8 moved to n nown as Clar clubrooms in its present structed during 10 householing houses of 10 Highway. S	and Langsford, accorement and later MI newlyweds, or thos gin in the immediate the street's namesake treet, builder and C as a public reserve new clubrooms and remont Lawn Tennis during 1920 althought shape and size was a period of rapid ds and businesses this period is the arcurviving heritage here	e with young ely surrounding e. laremont identifrom undevelotennis courts was Ground to 192 gh tennis courts as created in 192 growth within the in 1905, 872 in ea bounded by omes from this	ty ped ere 20. 377
Integrity & Authenticity						
Description	Single-storey painted brick with a hipp features a curved decorative half-timb with a double hung sash window in ea decorative vertical turned timber valan continues down the side to a recessed	ered on rough sch facet. The sce, decorative	ncast gable t return front e brackets a	frontage and finial a verandah has a bul and turned timber po	bove a facetted Inose roof with ests. The verand	a dah
Condition						
Precinct/Parent Pl.	Heritage Precinct		Langsford			
Listing types	Local Heritage Survey Heritage List		Adopted [[Adopted [[
	Heritage Council of Western Australia			- j		
	National Trust of Australia (WA)					

	ADDITIONAL INFORMATION				
Archaeology					
Other keywords					
Demolition					
Designer					
Builder/maker					
References	Author	Title			
		Town of Claremont Rate Books			
		Post Office Directories			
Owners					

		ADDITIONA	L IMAGE/S		
Caption					
Image year		Image by		Copyright	
[PHOTO]					



RESIDENCE, 17 LANGSFORD STREET



	SIGNIFICANCE
Significance Level	Moderate Significance: Category 3
Description	Contributes to the heritage of the locality. Lower integrity/authenticity, not necessarily detracting from
	the overall significance of the place.

LOCATIONAL INFORMATION		
LHS No.	325	
Name of item	Residence	
HCWA No.	07761	
ToC Assess No.	2341	
Address	17 Langsford Street CLAREMONT 6010	
Location Desc.	Plan 3258 Lot 11 & Lot 10	
Other names		
Place Type	Individual building	
Local Government	Town of Claremont	
Titles		
GIS Details		

	DESCRIPTION
Current use	Residential
Former use	Residential
Constr. Materials	Brick and metal
Architectural style	Interwar Bungalow
Theme	1919-39: Interwar boom and bust
Values	
Statement of	Good example of an Interwar Bungalow contributing to the streetscape. The interior of the place is not
Significance	of heritage significance.
	Included in the Heritage List for reasons of contributing to the townscape, meeting the requirements of
	Section 78 Clause 3(c) of LPS3.



History	Langsford Street was originally Notre I 1907, it was renamed Langsford Street lay preacher, member of the Road Box Many of the pre-1914 houses in Langs families, who chose the street to be cluarea. One of the early residents was A Rowe Park was named after the formed Sam Rowe. Rowe Park was created on crown land. Claremont Tennis Club created on the reserve in 1902. The recommendation of the claremont Tennis Club is likely to have were still present on the reserve in 1903 as Rowe Park. Many residences in the Langsford Street Town. Population and housing grew standard, Gugeri, Melville and Loch Street period indicate that housing types were three to five rooms.	at in honour of Jard, second Marsford Street were constructed in 1898 neserve was known and the park in the 15 November of the moved their of 34. The park in the account of the construction of the park in the p	Joseph Wo ayor of Clai re built for nilies of orig d, son of the angsford S mber 1901 moved to n wn as Clai clubrooms its presen ructed durin I househol houses of Highway. S	and Langsford, accoremont and later ML newlyweds, or those in the immediate ne street's namesake treet, builder and Class a public reserve ew clubrooms and tremont Lawn Tennis during 1920 althought shape and size was a period of rapid ds and businesses in this period is the areas areas and size and surviving heritage hours and size was and s	untant, Method LC. e with young ely surrounding e. laremont identif from undeveloptennis courts we so Ground to 192 th tennis courts as created in 19 growth within the in 1905, 872 in ea bounded by omes from this	ty ped ere 20.
Integrity & Authenticity						
Description	Single-storey painted brick with hipped simple timber valance incorporating th					fwith
Condition						·
Precinct/Parent Pl.	Heritage Precinct		Langsford	Street		
Listing types	Local Heritage Survey		Adopted [[
	Heritage List		Adopted [DATE]			
	Heritage Council of Western Australia					
	National Trust of Australia (WA)					
Date	Start 1922		Finish		Circa	

ADDITIONAL INFORMATION				
Archaeology				
Other keywords				
Demolition				
Designer				
Builder/maker				
References	Author	Title		
		Town of Claremont Rate Books		
		Post Office Directories		
Owners				

		ADDITIONA	L IMAGE/S		
Caption					
Image year		Image by		Copyright	
[PHOTO]					



RESIDENCE, 18 LANGSFORD STREET



	SIGNIFICANCE
Significance Level	Moderate Significance: Category 3
Description	Contributes to the heritage of the locality. Lower integrity/authenticity, not necessarily detracting from
	the overall significance of the place.

LOCATIONAL INFORMATION		
LHS No.	326	
Name of item	Residence	
HCWA No.	07762	
ToC Assess No.	2342	
Address	18 Langsford Street CLAREMONT 6010	
Location Desc.	Plan 1234 Lot 9	
Other names		
Place Type	Individual building	
Local Government	Town of Claremont	
Titles		
GIS Details		

	DESCRIPTION
Current use	Residential
Former use	Residential
Constr. Materials	Brick and metal
Architectural style	Interwar California Bungalow
Theme	1919-39: Interwar boom and bust
Values	
Statement of	Good example of an Interwar California Bungalow contributing to the streetscape. The interior of the
Significance	place is not of heritage significance.
	Included in the Heritage List for reasons of contributing to the townscape, meeting the requirements of
	Section 78 Clause 3(c) of LPS3.



112.4	T					1
History	Langsford Street was originally Notre 1907, it was renamed Langsford Stree lay preacher, member of the Road Bo	et in honour of	Joseph Wo	ood Langsford, acco	untant, Method	
	Many of the pre-1914 houses in Langsford Street were built for newlyweds, or those with young families, who chose the street to be close to their families of origin in the immediately surrounding area. One of the early residents was Arthur Langsford, son of the street's namesake.					
	Rowe Park was named after the former resident of Langsford Street, builder and Claremont identity Sam Rowe. Rowe Park was created on the 15 November 1901 as a public reserve from undeveloped crown land. Claremont Tennis Club created in 1898 moved to new clubrooms and tennis courts were created on the reserve in 1902. The reserve was known as Claremont Lawn Tennis Ground to 1920. Claremont Tennis Club is likely to have moved their clubrooms during 1920 although tennis courts were still present on the reserve in 1934. The park in its present shape and size was created in 1977 as Rowe Park					
	Many residences in the Langsford Street were constructed during a period of rapid growth within the Town. Population and housing grew steadily with 701 households and businesses in 1905, 872 in 1910 and 1,240 in 1915. The largest area containing houses of this period is the area bounded by Mary, Gugeri, Melville and Loch Streets and Stirling Highway. Surviving heritage homes from this period indicate that housing types were mainly Federation Bungalow and Federation Queen Anne with three to five rooms.					
Integrity & Authenticity						
Description	Single-storey rendered brick with band vertical half-timbered on roughcast ga over set of three casement windows. I simple timber posts and brackets.	bles with mair	n front wall a	and gable having br	acketed awning	Ī
Condition						
Precinct/Parent Pl.	Heritage Precinct		Langsford			
Listing types	Local Heritage Survey		Adopted [I	DATE]		
	Heritage List		Adopted [I	DATE]		
	Heritage Council of Western Australia					
	National Trust of Australia (WA)					
Date	Start 1927		Finish		Circa	

	ADDITIONAL INFORMATION				
Archaeology					
Other keywords					
Demolition					
Designer					
Builder/maker					
References	Author	Title			
		Town of Claremont Rate Books			
		Post Office Directories			
Owners					

ADDITIONAL IMAGE/S				
Caption				
Image year		Image by	Copyright	
[PHOTO]				



LISSADELL, 20 LANGSFORD STREET



	SIGNIFICANCE
Significance Level	Considerable Significance: Category 2
Description	Very important to the heritage of the locality. High degree of integrity/authenticity.

	LOCATIONAL INFORMATION		
LHS No.	327		
Name of item	Lissadell		
HCWA No.	07763		
ToC Assess No.	2344		
Address	20 Langsford Street CLAREMONT 6010		
Location Desc.	Plan 1234 Lot 8		
Other names			
Place Type	Individual building		
Local Government	Town of Claremont		
Titles			
GIS Details			

	DESCRIPTION
Current use	Residential
Former use	Residential
Constr. Materials	Brick and metal
Architectural style	Federation Bungalow
Theme	1898-1918: Creating a Town
Values	
Statement of	Fine example of a Federation Bungalow contributing to the streetscape. The interior of the place is not
Significance	of heritage significance.
	Included in the Heritage List for reasons of having been constructed before 1910, meeting the requirements of Section 78 Clause 3(a) of LPS3.



History	Langsford Street was originally Notre Dame Street and adjacent to the Ri 1907, it was renamed Langsford Street in honour of Joseph Wood Langs lay preacher, member of the Road Board, second Mayor of Claremont ar Many of the pre-1914 houses in Langsford Street were built for newlywed families, who chose the street to be close to their families of origin in the area. One of the early residents was Arthur Langsford, son of the street's			ood Langsford, acco remont and later MI newlyweds, or thos gin in the immediate	ountant, Method _C. e with young ely surrounding	list
	Rowe Park was named after the former resident of Langsford Street, builder and Claremont identity Sam Rowe. Rowe Park was created on the 15 November 1901 as a public reserve from undeveloped crown land. Claremont Tennis Club created in 1898 moved to new clubrooms and tennis courts were created on the reserve in 1902. The reserve was known as Claremont Lawn Tennis Ground to 1920. Claremont Tennis Club is likely to have moved their clubrooms during 1920 although tennis courts were still present on the reserve in 1934. The park in its present shape and size was created in 1977 as Rowe Park					
	Many residences in the Langsford Street were constructed during a period of rapid growth within the Town. Population and housing grew steadily with 701 households and businesses in 1905, 872 in 1910 and 1,240 in 1915. The largest area containing houses of this period is the area bounded by Mary, Gugeri, Melville and Loch Streets and Stirling Highway. Surviving heritage homes from this period indicate that housing types were mainly Federation Bungalow and Federation Queen Anne with three to five rooms.					
Integrity & Authenticity						
Description	Single-storey painted brick with a high-pitched gable pavilion roof extending over the full front verandah. The verandah is detailed with decorative vertical timber valance in a curve incorporating the brackets to the square posts. Balustrade with spaced vertical timbers match the valance.			g the		
Condition						
Precinct/Parent Pl.	Heritage Precinct		Langsford	Street		
Listing types	Local Heritage Survey		Adopted [DATE]		
	Heritage List		Adopted [DATE]		
	Heritage Council of Western Australia					
	National Trust of Australia (WA)					_
Date	Start 1905		Finish		Circa	

	ADDITIONAL INFORMATION				
Archaeology					
Other keywords					
Demolition					
Designer					
Builder/maker					
References	Author	Title			
		Town of Claremont Rate Books			
		Post Office Directories			
Owners					

ADDITIONAL IMAGE/S					
Caption					
Image year		Image by		Copyright	
	[PHOTO]				



RESIDENCE, 22 LANGSFORD STREET



	SIGNIFICANCE
Significance Level	Considerable Significance: Category 2
Description	Very important to the heritage of the locality. High degree of integrity/authenticity.

	LOCATIONAL INFORMATION		
LHS No.	328		
Name of item	Residence		
HCWA No.	07764		
ToC Assess No.	2345		
Address	22 Langsford Street CLAREMONT 6010		
Location Desc.	Plan 1234 Lot 7		
Other names			
Place Type	Individual building		
Local Government	Town of Claremont		
Titles			
GIS Details			

	DESCRIPTION
Current use	Residential
Former use	Residential
Constr. Materials	Brick and metal
Architectural style	Federation Bungalow
Theme	1898-1918: Creating a Town
Values	
Statement of	Fine example of a Federation Bungalow contributing to the streetscape. The interior of the place is not
Significance	of heritage significance.
	Included in the Heritage List for reasons of having been constructed before 1910, meeting the requirements of Section 78 Clause 3(a) of LPS3.



History	Langsford Street was originally Notre 1907, it was renamed Langsford Street lay preacher, member of the Road Bo Many of the pre-1914 houses in Langfamilies, who chose the street to be clarea. One of the early residents was A Rowe Park was named after the forms Sam Rowe. Rowe Park was created or crown land. Claremont Tennis Club or created on the reserve in 1902. The reclaremont Tennis Club is likely to have were still present on the reserve in 19 as Rowe Park. Many residences in the Langsford Str. Town. Population and housing grews 1910 and 1,240 in 1915. The largest a Mary, Gugeri, Melville and Loch Stree period indicate that housing types were three to five rooms.	et in honour of ard, second Mard, second Mardon Street was to their fair Arthur Langsform resident of Long the 15 Nove eated in 1898 eserve was knie moved their 34. The park in the active consiste addity with 70 area containing ts and Stirling	Joseph Wolayor of Clayor of Clayor of Claere built for milies of ori rd, son of the Langsford Sember 1901 moved to rown as Claclubrooms in its present tructed during houses of Highway. S	remont and later MI newlyweds, or thos gin in the immediate he street's namesak street, builder and C as a public reserve new clubrooms and remont Lawn Tennis during 1920 althought shape and size was a period of rapid ds and businesses this period is the ar Surviving heritage he	e with young ely surrounding e. laremont identifrom undevelotennis courts was Ground to 19 gh tennis courts as created in 19 growth within the in 1905, 872 in ea bounded by omes from this	ty pped ere 20. s 277
Integrity & Authenticity						
Description	Single-storey painted brick with rendered banding and a gambrel hipped Zincalume roof. The roof features a half-timbered on roughcast gable over a boxed bay window. A bullnose verandah supported by square timber posts covers the entire front verandah.					
Condition						
Precinct/Parent Pl.	Heritage Precinct		Langsford	Street		
Listing types	Local Heritage Survey		Adopted [DATE]			
	Heritage List		Adopted [I	DATE]		
	Heritage Council of Western Australia					
	National Trust of Australia (WA)					
Date	Start 1907		Finish		Circa	

	ADDITIONAL INFORMATION				
Archaeology					
Other keywords					
Demolition					
Designer					
Builder/maker					
References	Author	Title			
		Town of Claremont Rate Books			
		Post Office Directories			
Owners					

	ADDITIONA	L IMAGE/S	
Caption			
Image year	Image by	Copyright	
[PHOTO]			



RESIDENCE, 24 LANGSFORD STREET



	SIGNIFICANCE
Significance Level	Considerable Significance: Category 2
Description	Very important to the heritage of the locality. High degree of integrity/authenticity.

LOCATIONAL INFORMATION		
LHS No.	329	
Name of item	Residence	
HCWA No.	07765	
ToC Assess No.	2346	
Address	24 Langsford Street CLAREMONT 6010	
Location Desc.	Plan 1234 Lot 6	
Other names		
Place Type	Individual building	
Local Government	Town of Claremont	
Titles		
GIS Details		

	DESCRIPTION
Current use	Residential
Former use	Residential
Constr. Materials	Brick and metal
Architectural style	Federation Bungalow
Theme	1898-1918: Creating a Town
Values	
Statement of	Fine example of a Federation Bungalow contributing to the streetscape. The interior of the place is not
Significance	of heritage significance.
	Included in the Heritage List for reasons of having been constructed before 1910, meeting the
	requirements of Section 78 Clause 3(a) of LPS3.



History	Langsford Street was originally Notre 1907, it was renamed Langsford Street lay preacher, member of the Road Bo Many of the pre-1914 houses in Langfamilies, who chose the street to be clarea. One of the early residents was A Rowe Park was named after the formed Sam Rowe. Rowe Park was created on the reserve in 1902. The recommendation of the commendation of the co	et in honour of ard, second Mard, second Mard, second Mardon Street woose to their fall Arthur Langsform resident of Lon the 15 Novemented in 1898 reserve was known and their 34. The park in the par	Joseph Wolayor of Cla ere built for milies of ori rd, son of the Langsford Sember 1901 moved to rown as Cla clubrooms n its present tructed duri of household g houses of Highway. S	pod Langsford, accorrement and later MI newlyweds, or those gin in the immediate the street, builder and C as a public reserve new clubrooms and remont Lawn Tenni during 1920 althought shape and size was a period of rapid less and businesses this period is the are Surviving heritage here.	e with young ely surrounding e. laremont ident from undevelotennis courts was Ground to 19 gh tennis courts as created in 19 growth within in 1905, 872 in the abounded by the surrounding from this	ity pped vere 20. s 977
Integrity & Authenticity						
Description	Single-storey painted brick with a hipped Zincalume roof. Central front half-timbered on roughcast gable aligned with the central entry that is flanked by pairs of double hung sash windows. The separate skillion verandahs extend across the frontage. It is supported by turned timber posts with simple brackets to the vertical timbered valance. Tall painted and corbelled chimneys. Carport addition on the side with same valance detail as residence.					
Condition						
Precinct/Parent Pl.	Heritage Precinct		Langsford			
Listing types	Local Heritage Survey		Adopted [DATE]		
	Heritage List		Adopted [DATE]		
	Heritage Council of Western Australia					
	National Trust of Australia (WA)					
Date	Start 1905		Finish		Circa	

	ADDITIONAL INFORMATION				
Archaeology					
Other keywords					
Demolition					
Designer					
Builder/maker					
References	Author	Title			
		Town of Claremont Rate Books			
		Post Office Directories			
Owners					

		ADDITIONA	L IMAGE/S		
Caption					
Image year		Image by		Copyright	
[PHOTO]					



RESIDENCE, 26 LANGSFORD STREET



	SIGNIFICANCE
Significance Level	Moderate Significance: Category 3
Description	Contributes to the heritage of the locality. Lower integrity/authenticity, not necessarily detracting from
	the overall significance of the place.

	LOCATIONAL INFORMATION		
LHS No.	330		
Name of item	Residence		
HCWA No.	07766		
ToC Assess No.	2347		
Address	26 Langsford Street CLAREMONT 6010		
Location Desc.	Plan 1234 Lot 5		
Other names			
Place Type	Individual building		
Local Government	Town of Claremont		
Titles			
GIS Details			

	DESCRIPTION
Current use	Residential
Former use	Residential
Constr. Materials	Brick and metal
Architectural style	Federation Bungalow
Theme	1898-1918: Creating a Town
Values	
Statement of	Good example of a Federation Bungalow contributing to the streetscape. The interior of the place is
Significance	not of heritage significance.
	Included in the Heritage List for reasons of having been constructed before 1910, meeting the
	requirements of Section 78 Clause 3(a) of LPS3.



History	Langsford Street was originally Notre Dame Street and adjacent to the Roman Catholic Reserve. In 1907, it was renamed Langsford Street in honour of Joseph Wood Langsford, accountant, Methodist lay preacher, member of the Road Board, second Mayor of Claremont and later MLC. Many of the pre-1914 houses in Langsford Street were built for newlyweds, or those with young families, who chose the street to be close to their families of origin in the immediately surrounding area. One of the early residents was Arthur Langsford, son of the street's namesake. Rowe Park was named after the former resident of Langsford Street, builder and Claremont identity Sam Rowe. Rowe Park was created on the 15 November 1901 as a public reserve from undeveloped crown land. Claremont Tennis Club created in 1898 moved to new clubrooms and tennis courts were created on the reserve in 1902. The reserve was known as Claremont Lawn Tennis Ground to 1920. Claremont Tennis Club is likely to have moved their clubrooms during 1920 although tennis courts were still present on the reserve in 1934. The park in its present shape and size was created in 1977 as Rowe Park. Many residences in the Langsford Street were constructed during a period of rapid growth within the Town. Population and housing grew steadily with 701 households and businesses in 1905, 872 in 1910 and 1,240 in 1915. The largest area containing houses of this period is the area bounded by Mary, Gugeri, Melville and Loch Streets and Stirling Highway. Surviving heritage homes from this period indicate that housing types were mainly Federation Bungalow and Federation Queen Anne with					
Integrity & Authenticity						
Description	Single-storey painted brick with a hipped Zincalume roof that features a half-timbered on roughcast gable frontage with a bracketed awning over a set of three casement windows. The return front verandah has a bullnose roof with decorative filigree timber valance and brackets on square timber posts. Tall face brick corbelled chimneys. Carport addition on the side, and extension at the rear.					
Condition		•		,		
Precinct/Parent Pl.	Heritage Precinct		Langsford	Street		
Listing types	Local Heritage Survey		Adopted [I	DATE]		
	Heritage List		Adopted [DATE]			
	Heritage Council of Western Australia					
	National Trust of Australia (WA)					
Date	Start 1908		Finish		Circa	

	ADDITIONAL INFORMATION				
Archaeology					
Other keywords					
Demolition					
Designer					
Builder/maker					
References	Author	Title			
		Town of Claremont Rate Books			
		Post Office Directories			
Owners					

ADDITIONAL IMAGE/S					
Caption					
Image year		Image by		Copyright	
[PHOTO]					



RESIDENCE, 45A LOCH STREET



	SIGNIFICANCE
Significance Level	Moderate Significance: Category 3
Description	Contributes to the heritage of the locality. Lower integrity/authenticity, not necessarily detracting from
	the overall significance of the place.

	LOCATIONAL INFORMATION		
LHS No.	339		
Name of item	Residence		
HCWA No.	25645		
ToC Assess No.	320		
Address	45a Loch Street CLAREMONT 6010		
Location Desc.	Plan 34911 Lot 1		
Other names			
Place Type	Individual building		
Local Government	Town of Claremont		
Titles			
GIS Details			

	DESCRIPTION
Current use	Residential
Former use	Residential
Constr. Materials	Brick and tile
Architectural style	Interwar California Bungalow
Theme	1919-39: Interwar boom and bust
Values	
Statement of	Good example of an Interwar California Bungalow contributing to the streetscape. The interior of the
Significance	place is not of heritage significance.
	Included in the Heritage List for reasons of contributing to the townscape, meeting the requirements of
	Section 78 Clause 3(c) of LPS3.



History						
Integrity & Authenticity	Moderate – despite additions and garage to front, detailing intact, original roof form intact, overall original form readable.					
Description	Rendered masonry with brick quoining, with a tiled hipped and gabled roof. Front projecting room with tiled awning over windows. Pairs of square timber posts support verandah which is under a continuous roof. Front door with fan and side lights, and timber framed multi paned casement windows. Chimney. High brick wall to boundary.					
Condition						
Precinct/Parent Pl.	Heritage Precinct					
Listing types	Local Heritage Survey Adopted [DATE]					
	Heritage List Adopted [DATE]					
	Heritage Council of Western Australia					
	National Trust of Australia (WA)					
Date	Start 1930	F	inish		Circa	

	ADDITIONAL INFORMATION				
Archaeology					
Other keywords					
Demolition					
Designer					
Builder/maker					
References	Author	Title			
		Town of Claremont Rate Books			
		Post Office Directories			
Owners					

ADDITIONAL IMAGE/S					
Caption					
Image year		Image by		Copyright	
[PHOTO]					



RESIDENCE, 51 LOCH STREET



	SIGNIFICANCE
Significance Level	Moderate Significance: Category 3
Description	Contributes to the heritage of the locality. Lower integrity/authenticity, not necessarily detracting from
	the overall significance of the place.

	LOCATIONAL INFORMATION		
LHS No.	340		
Name of item	Residence		
HCWA No.	25698		
ToC Assess No.	2422		
Address	51 Loch Street CLAREMONT 6010		
Location Desc.	Plan 31785 Lot 223		
Other names			
Place Type	Individual building		
Local Government	Town of Claremont		
Titles			
GIS Details			

	DESCRIPTION
Current use	Residential
Former use	Residential
Constr. Materials	Brick and metal
Architectural style	Interwar California Bungalow
Theme	1919-39: Interwar boom and bust
Values	
Statement of	Good example of an Interwar California Bungalow contributing to the streetscape. The interior of the
Significance	place is not of heritage significance.
	Included in the Heritage List for reasons of contributing to the townscape, meeting the requirements of
	Section 78 Clause 3(c) of LPS3.



History	Loch Street was originally the boundary between Locations 717 and 624. It is not known exactly when the street was created but the first person noted as living there is blacksmith Thomas Golding who had a house and forge in Loch Street in 1898. Golding was the only blacksmith in Claremont during this period. Golding was joined by another in 1899 but only four households, including Golding's, are shown by 1903, a date which marks the start of the next major development period in Claremont. Loch Street was only marginally affected by the 1903-15 development period and only four households were living on the Claremont side of the street by 1915. These homes are likely to have clustered south of Melville Street as by 1931 only two of ten households were located north of Melville Street. However the number of households had doubled by 1940 with most of the new development taking place to the north of Melville. Therefore the 'Interwar' period is the main period of historic development for Loch Street.			o had is ve lville		
Integrity & Authenticity						
Description	Single-storey rendered masonry residence with a hipped corrugated iron roof that features an expansive front half-timbered gable over a protruding front verandah. Similar to No. 55.					
Condition						
Precinct/Parent Pl.	Heritage Precinct					
Listing types	Local Heritage Survey		Adopted [I	DATE]		
	Heritage List		Adopted [I	DATE]		
	Heritage Council of Western Australia			·		
	National Trust of Australia (WA)					
Date	Start 1939		Finish		Circa	V

	ADDITIONAL INFORMATION				
Archaeology					
Other keywords					
Demolition					
Designer					
Builder/maker					
References	Author	Title			
		Town of Claremont Rate Books			
		Post Office Directories			
Owners					

ADDITIONAL IMAGE/S					
Caption					
Image year		Image by		Copyright	
[PHOTO]					



RESIDENCE, 53 LOCH STREET



SIGNIFICANCE		
Significance Level	Moderate Significance: Category 3	
Description	Contributes to the heritage of the locality. Lower integrity/authenticity, not necessarily detracting from	
	the overall significance of the place.	

LOCATIONAL INFORMATION		
LHS No.	341	
Name of item	Residence	
HCWA No.		
ToC Assess No.	2423	
Address	53 Loch Street CLAREMONT 6010	
Location Desc.	Plan 13900 Lot 9	
Other names		
Place Type	Individual building	
Local Government	Town of Claremont	
Titles		
GIS Details		

	DESCRIPTION
Current use	Residential
Former use	Residential
Constr. Materials	Brick and metal
Architectural style	Federation Bungalow
Theme	1898-1918: Creating a Town
Values	
Statement of	Good example of a Federation Bungalow contributing to the streetscape. The interior of the place is
Significance	not of heritage significance.
	Included in the Heritage List for reasons of contributing to the townscape, meeting the requirements of
	Section 78 Clause 3(c) of LPS3.



History	Loch Street was originally the boundary between Locations 717 and 624. It is not known exactly when the street was created but the first person noted as living there is blacksmith Thomas Golding who had a house and forge in Loch Street in 1898. Golding was the only blacksmith in Claremont during this period. Golding was joined by another in 1899 but only four households, including Golding's, are shown by 1903, a date which marks the start of the next major development period in Claremont. Loch Street was only marginally affected by the 1903-15 development period and only four households were living on the Claremont side of the street by 1915. These homes are likely to have clustered south of Melville Street as by 1931 only two of ten households were located north of Melville Street. However the number of households had doubled by 1940 with most of the new development taking place to the north of Melville. Therefore the 'Interwar' period is the main period of historic development for Loch Street.						
Integrity & Authenticity							
Description	Single-storey masonry residence with a symmetrical hipped roof that extends over a perimeter verandah. The verandah is detailed with a flat arch valance.						
Condition							
Precinct/Parent Pl.	Heritage Precinct						
Listing types	Local Heritage Survey Ad			Adopted [DATE]		
	Heritage List Ad			Adopted [DATE]	·	
	Heritage Council of Western Australia						
	National Trust of Au						
Date	Start	1913		Finish		Circa	

	ADDITIONAL INFORMATION				
Archaeology					
Other keywords					
Demolition					
Designer					
Builder/maker					
References	Author	Title			
		Town of Claremont Rate Books			
		Post Office Directories			
Owners					

ADDITIONAL IMAGE/S					
Caption					
Image year		Image by		Copyright	
[PHOTO]					



RESIDENCE, 55 LOCH STREET



	SIGNIFICANCE
Significance Level	Moderate Significance: Category 3
Description	Contributes to the heritage of the locality. Lower integrity/authenticity, not necessarily detracting from
	the overall significance of the place.

LOCATIONAL INFORMATION		
LHS No.	342	
Name of item	Residence	
HCWA No.	07769	
ToC Assess No.	2424	
Address	55 Loch Street CLAREMONT 6010	
Location Desc.	Plan 31785 Lot 225	
Other names		
Place Type	Individual building	
Local Government	Town of Claremont	
Titles		
GIS Details		

	DESCRIPTION
Current use	Residential
Former use	Residential
Constr. Materials	Brick and tile
Architectural style	Interwar California Bungalow
Theme	1919-39: Interwar boom and bust
Values	
Statement of	Good example of an Interwar California Bungalow contributing to the streetscape. The interior of the
Significance	place is not of heritage significance.
	Included in the Heritage List for reasons of contributing to the townscape, meeting the requirements of
	Section 78 Clause 3(c) of LPS3.



History	Loch Street was originally the boundary between Locations 717 and 624. It is not known exactly when the street was created but the first person noted as living there is blacksmith Thomas Golding who had a house and forge in Loch Street in 1898. Golding was the only blacksmith in Claremont during this period. Golding was joined by another in 1899 but only four households, including Golding's, are shown by 1903, a date which marks the start of the next major development period in Claremont. Loch Street was only marginally affected by the 1903-15 development period and only four households were living on the Claremont side of the street by 1915. These homes are likely to have clustered south of Melville Street as by 1931 only two of ten households were located north of Melville Street. However the number of households had doubled by 1940 with most of the new development taking place to the north of Melville. Therefore the 'Interwar' period is the main period of historic development for Loch Street.					
Integrity & Authenticity						
Description	Single-storey rendered masonry residence with hipped tiled roof that features expansive front half-timbered gable over protruding front verandah. Similar to No. 51.			-		
Condition						
Precinct/Parent Pl.	Heritage Precinct					
Listing types	Local Heritage Survey		Adopted [DATE]		
	Heritage List		Adopted [DATE]		
	Heritage Council of Western Australia					
	National Trust of Australia (WA)					
Date	Start 1938		Finish		Circa	\square

	ADDITIONAL INFORMATION		
Archaeology			
Other keywords			
Demolition			
Designer			
Builder/maker			
References	Author	Title	
		Town of Claremont Rate Books	
		Post Office Directories	
Owners			

		ADDITIONA	L IMAGE/S		
Caption					
Image year		Image by		Copyright	
[PHOTO]					



RESIDENCE, 59 LOCH STREET



	SIGNIFICANCE
Significance Level	Moderate Significance: Category 3
Description	Contributes to the heritage of the locality. Lower integrity/authenticity, not necessarily detracting from
	the overall significance of the place.

LOCATIONAL INFORMATION		
LHS No.	343	
Name of item	Residence	
HCWA No.	07770	
ToC Assess No.	2427	
Address	59 Loch Street CLAREMONT 6010	
Location Desc.	Plan 12944 Lot 5	
Other names		
Place Type	Individual building	
Local Government	Town of Claremont	
Titles		
GIS Details		

	DESCRIPTION
Current use	Residential
Former use	Residential
Constr. Materials	Brick and metal
Architectural style	Federation Bungalow
Theme	1898-1918: Creating a Town
Values	
Statement of	Good example of a Federation Bungalow contributing to the streetscape. The interior of the place is
Significance	not of heritage significance.
	Included in the Heritage List for reasons of having been constructed before 1910, meeting the
	requirements of Section 78 Clause 3(a) of LPS3.



History	Loch Street was originally the boundary between Locations 717 and 624. It is not known exactly when the street was created but the first person noted as living there is blacksmith Thomas Golding who had a house and forge in Loch Street in 1898. Golding was the only blacksmith in Claremont during this period. Golding was joined by another in 1899 but only four households, including Golding's, are shown by 1903, a date which marks the start of the next major development period in Claremont. Loch Street was only marginally affected by the 1903-15 development period and only four households were living on the Claremont side of the street by 1915. These homes are likely to have clustered south of Melville Street as by 1931 only two of ten households were located north of Melville Street. However the number of households had doubled by 1940 with most of the new development taking place to the north of Melville. Therefore the 'Interwar' period is the main period of historic development for Loch Street.				
Integrity & Authenticity					
Description	Single-storey masonry residence with a hipped roof that features a protruding half-timbered gable and return side verandah with entry on the side of the protruding room. The gable detail curves into a rectangular bay window.				
Condition					
Precinct/Parent Pl.	Heritage Precinct				
Listing types	Local Heritage Survey	Adopted [Adopted [DATE]		
	Heritage List	Adopted [DATE]		
	Heritage Council of Western Australia				
	National Trust of Australia (WA)				
Date	Start 1906	Finish		Circa	

	ADDITIONAL INFORMATION		
Archaeology			
Other keywords			
Demolition			
Designer			
Builder/maker			
References	Author	Title	
		Town of Claremont Rate Books	
		Post Office Directories	
Owners			

	ADDITIONA	L IMAGE/S		
Caption				
Image year	Image by		Copyright	
	[PHO	TO]		



RESIDENCE, 63 LOCH STREET



	SIGNIFICANCE
Significance Level	Considerable Significance: Category 2
Description	Very important to the heritage of the locality. High degree of integrity/authenticity.

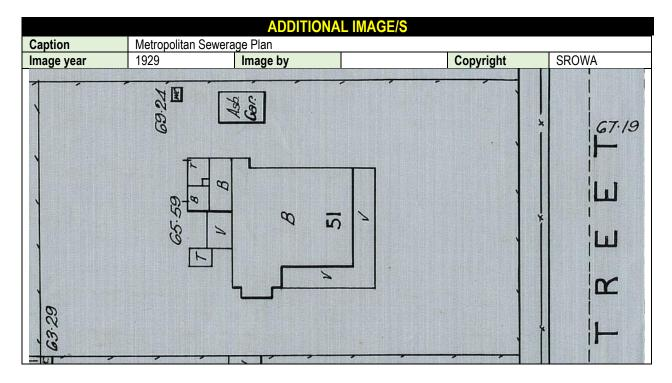
LOCATIONAL INFORMATION		
LHS No.	344	
Name of item	Residence	
HCWA No.	07771	
ToC Assess No.	2429	
Address	63 Loch Street CLAREMONT 6010	
Location Desc.	Plan 539 Lot 4 & 5	
Other names	St Maur	
Place Type	Individual building	
Local Government	Town of Claremont	
Titles		
GIS Details		


	DESCRIPTION
Current use	Residential
Former use	Residential
Constr. Materials	Stone and metal
Architectural style	Victorian Georgian
Theme	1898-1918: Creating a Town
Values	
Statement of	Fine intact authentic representative example of pre-1900 Federation Bungalow residence constructed
Significance	of random coursed pointed limestone. The interior of the place is not of heritage significance. Included in the Heritage List for reasons of having been constructed before 1910, meeting the
	requirements of Section 78 Clause 3(a) of LPS3.
History	In 1916, the place was described as: "The improvements include a brick and stone bungalow of 6 rooms, laundry, bath, fine fernery, exceptionally large aviary, workshop, verandah on two sides and




	back, with ample sleeping-out accommodation; lawns, garden, hedge, fruit trees, windmill." (West Australian 14 June 1916)						
Integrity & Authenticity							
Description	The random course The windows are si	The single-storey residence has an expansive hipped roof that extends over the perimeter verandahs. The random coursed pointed face stone remains unpainted although the rendered quoins are painted. The windows are single full-length bachelor windows with security mesh over. The verandah is supported by square timber posts with sections of crisscross timber balustrade.					
Condition							
Precinct/Parent Pl.	Heritage Precinct						
Listing types	Local Heritage Surv	еу		Adopted [DATE]		
	Heritage List Adopted [DATE]						
	Heritage Council of Western Australia				_		
	National Trust of Au	National Trust of Australia (WA)					
Date	Start	1898		Finish		Circa	

	ADDITIONAL INFORMATION				
Archaeology					
Other keywords					
Demolition					
Designer					
Builder/maker					
References	Author	Title			
		Town of Claremont Rate Books			
		Post Office Directories			
Owners	A. T. Ratten – Original owner				





MARY STREET GROUP





SIGNIFICANCE			
Significance Level	Considerable Significance: Category 2		
Description	Very important to the heritage of the locality. High degree of integrity/authenticity.		

	LOCATIONAL INFORMATION			
LHS No.	346			
Name of item	Mary Street Group			
HCWA No.				
ToC Assess No.				
Address	10, 14, 15, 17, 18, 19, 21, 22, 23, 24, 25 Mary Street CLAREMONT 6010			
Location Desc.				
Other names				
Place Type	Group			
Local Government	Town of Claremont			
Titles				
GIS Details				

	DESCRIPTION
Current use	Residential
Former use	Residential
Constr. Materials	
Architectural style	
Theme	



Values						
Statement of Significance	Demonstrates a diversity of the Federation and Interwar residences that developed in proximity and highlight the development of the styles during the intersecting periods. The quality of design, detail, and decoration during the latter part of the 'Federation' period is demonstrated in the residences at Nos. 14, 18 culminating in Nos. 23 and 25, while the Interwar California Bungalows revert to austerity and similarity of design and detail as shown by Nos. 10 and 24. Overall, the residences collectively form an aesthetically cohesive streetscape. Included in the Heritage List for reasons of contributing to the townscape, meeting the requirements of Section 78 Clause 3(c) of LPS3.					
History						
Integrity & Authenticity						
Description						
Condition						
Precinct/Parent Pl.	Heritage Precinct					
Listing types	Local Heritage Survey		Adopted [I	DATE]		
	Heritage List		Adopted [I	DATE]		
	Heritage Council of Western Australia					_
	National Trust of Australia (WA)					
Date	Start		Finish		Circa	

	ADDITIONAL INFORMATION				
Archaeology					
Other keywords					
Demolition					
Designer					
Builder/maker					
References	Author	Title			
		Town of Claremont Rate Books			
		Post Office Directories			
Owners					

ADDITIONAL IMAGE/S					
Caption					
Image year	Image by		Copyright		
[PHOTO]					



RESIDENCE, 2 MARY STREET



SIGNIFICANCE			
Significance Level	Considerable Significance: Category 2		
Description	Very important to the heritage of the locality. High degree of integrity/authenticity.		

LOCATIONAL INFORMATION			
LHS No.	345		
Name of item	Residence		
HCWA No.	07772		
ToC Assess No.	2438		
Address	2 Mary Street CLAREMONT 6010		
Location Desc.	Plan 3258 Lot 23		
Other names			
Place Type	Individual building		
Local Government	Town of Claremont		
Titles			
GIS Details			

	DESCRIPTION			
Current use	Residential			
Former use	Residential			
Constr. Materials	Brick and tile			
Architectural style	Interwar California Bungalow			
Theme	1919-39: Interwar boom and bust			
Values				
Statement of	Fine representative example of an Interwar California Bungalow residence. The interior of the place is			
Significance	not of heritage significance.			
	Included in the Heritage List for reasons of contributing to the townscape, meeting the requirements of			
	Section 78 Clause 3(c) of LPS3.			
History				



Integrity & Authenticity							
Description	The single-storey building has a broad hipped roof clad with Marseille clay tiles. The tuckpointed brick work extends to a high dado at window head height detailed in a soldier course, with roughcast wall treatment above. Timber framed casement windows are multi-paned in sets of three and four, and have bracketed sills and timber bracketed tiled awnings over. The corner verandah has a vertical timbered balustrade. There is a half-timbered gable on the front facade. The streetscape view is obscured by plantings and a high face brick fence on front boundary.						
Condition					•		
Precinct/Parent Pl.	Heritage Precinct						
Listing types	Local Heritage Surv	rey	Adopted [DATE]				
	Heritage List						
	Heritage Council of Western Australia						
	National Trust of Australia (WA)						
Date	Start	1928		Finish		Circa	

ADDITIONAL INFORMATION				
Archaeology				
Other keywords				
Demolition				
Designer				
Builder/maker				
References	Author	Title		
		Town of Claremont Rate Books		
		Post Office Directories		
Owners				

ADDITIONAL IMAGE/S						
Caption						
Image year	Image by	Copyright				
[PHOTO]						



RESIDENCE, 10 MARY STREET



SIGNIFICANCE			
Significance Level	Moderate Significance: Category 3		
Description	Contributes to the heritage of the locality. Lower integrity/authenticity, not necessarily detracting from		
	the overall significance of the place.		

LOCATIONAL INFORMATION			
LHS No.	347		
Name of item	Residence		
HCWA No.	07773		
ToC Assess No.	2451		
Address	10 Mary Street CLAREMONT 6010		
Location Desc.	Plan P0032 Lots 27 & 28		
Other names			
Place Type	Individual building		
Local Government	Town of Claremont		
Titles			
GIS Details			

DESCRIPTION			
Current use	Residential		
Former use	Residential		
Constr. Materials	Brick and metal		
Architectural style	Interwar California Bungalow		
Theme	1919-39: Interwar boom and bust		
Values			
Statement of	Good representative example of an Interwar California Bungalow residence. The interior of the place is		
Significance	not of heritage significance.		
	Included in the Heritage List for reasons of contributing to the townscape, meeting the requirements of		
	Section 78 Clause 3(c) of LPS3.		



History	The street location is older than the residential occupation of it, being originally a private right of way between Location 701 and Location 621 which appears to date to the 1890s. Residential development of Mary Street appears to have started in 1902 and was part of a burst of development between 1903-15 which filled in the area between Stirling Highway and the railway line between Mary and Loch Streets. This was the main area of new development for the 1903-15 period and contains most of the Town's stock of housing from this era. By the end of the 1903-15 development period there were 1,240 houses within the town with housing types that were mainly brick Federation Bungalow and Federation Queen Anne with three to five rooms.					
Integrity & Authenticity						
Description	Single-storey face brick with an expansive hipped Zincalume roof with a half-timbered front gablet. Verandah is evident under the main roof to front and side, and has square timber posts on a face limestone foundation.					
Condition						
Precinct/Parent Pl.	Heritage Precinct		Mary Stree	et		
Listing types	Local Heritage Survey Adopted [DATE]					
	Heritage List		Adopted [DATE]			
	Heritage Council of Western Australia					
	National Trust of Australia (WA)					
Date	Start 1921		Finish		Circa	

ADDITIONAL INFORMATION				
Archaeology				
Other keywords				
Demolition				
Designer				
Builder/maker				
References	Author	Title		
		Town of Claremont Rate Books		
		Post Office Directories		
Owners				

ADDITIONAL IMAGE/S						
Caption						
Image year		Image by		Copyright		
[PHOTO]						



RESIDENCE, 14 MARY STREET



SIGNIFICANCE			
Significance Level	Considerable Significance: Category 2		
Description	Very important to the heritage of the locality. High degree of integrity/authenticity.		

LOCATIONAL INFORMATION			
LHS No.	348		
Name of item	Residence		
HCWA No.	07774		
ToC Assess No.	2455		
Address	14 Mary Street CLAREMONT 6010		
Location Desc.	Plan 3258 Lot 30		
Other names			
Place Type	Individual building		
Local Government	Town of Claremont		
Titles			
GIS Details			

DESCRIPTION			
Current use	Residential		
Former use	Residential		
Constr. Materials	Brick and metal		
Architectural style	Federation Bungalow		
Theme	1898-1918: Creating a Town		
Values			
Statement of	Fine example of a Federation Bungalow contributing to the streetscape. The interior of the place is not		
Significance	of heritage significance.		
	Included in the Heritage List for reasons of contributing to the townscape, meeting the requirements of		
	Section 78 Clause 3(c) of LPS3.		
History	The street location is older than the residential occupation of it, being originally a private right of way between Location 701 and Location 621 which appears to date to the 1890s. Residential development		
	between Location 701 and Location oz i which appears to date to the 1690s. Residential development		



	of Mary Street appears to have started in 1902 and was part of a burst of development between 1903- 15 which filled in the area between Stirling Highway and the railway line between Mary and Loch Streets. This was the main area of new development for the 1903-15 period and contains most of the Town's stock of housing from this era. By the end of the 1903-15 development period there were 1,240 houses within the town with housing types that were mainly brick Federation Bungalow and Federation Queen Anne with three to five rooms.				
Integrity & Authenticity					
Description	Single-storey tuckpointed brickwork with a hipped Zincalume roof that extends over the full width front verandah. The symmetrical front has a central front door flanked by windows. Decorative elliptical fretwork valance flanks a central arched detail with vertical spaced timbers within the curved brackets.				
Condition					
Precinct/Parent Pl.	Heritage Precinct	Mary Str	eet		
Listing types	Local Heritage Survey		Adopted [DATE]		
	Heritage List	[DATE]	DATE]		
	Heritage Council of Western Australia				
	National Trust of Australia (WA)				
Date	Start 1912	Finish		Circa	

ADDITIONAL INFORMATION					
Archaeology					
Other keywords					
Demolition					
Designer					
Builder/maker					
References	Author	Title			
		Town of Claremont Rate Books			
		Post Office Directories			
Owners		·			

ADDITIONAL IMAGE/S					
Caption					
Image year	Image by	Copyright			
[РНОТО]					



RESIDENCE, 15 MARY STREET



SIGNIFICANCE			
Significance Level	Moderate Significance: Category 3		
Description	Contributes to the heritage of the locality. Lower integrity/authenticity, not necessarily detracting from		
	the overall significance of the place.		

LOCATIONAL INFORMATION				
LHS No.	349			
Name of item	Residence			
HCWA No.	25702			
ToC Assess No.	2456			
Address	15 Mary Street CLAREMONT 6010			
Location Desc.	Plan 4345 Lot 3			
Other names				
Place Type	Individual building			
Local Government	Town of Claremont			
Titles				
GIS Details				

DESCRIPTION			
Current use	Residential		
Former use	Residential		
Constr. Materials	Brick and metal		
Architectural style	Federation Bungalow		
Theme	1898-1918: Creating a Town		
Values			
Statement of	Good example of a Federation Bungalow contributing to the streetscape. The interior of the place is		
Significance	not of heritage significance.		
	Included in the Heritage List for reasons of having been constructed before 1910, meeting the		
	requirements of Section 78 Clause 3(a) of LPS3.		



History	The street location is older than the residential occupation of it, being originally a private right of way between Location 701 and Location 621 which appears to date to the 1890s. Residential development of Mary Street appears to have started in 1902 and was part of a burst of development between 1903-15 which filled in the area between Stirling Highway and the railway line between Mary and Loch Streets. This was the main area of new development for the 1903-15 period and contains most of the Town's stock of housing from this era. By the end of the 1903-15 development period there were 1,240 houses within the town with housing types that were mainly brick Federation Bungalow and Federation Queen Anne with three to five rooms.				
Integrity & Authenticity					
Description	Single-storey painted brickwork with a hipped Zincalume roof that extends over the full width front verandah and carport addition on the side. The symmetrical front has a central front door flanked by sets of three casement windows. The verandah is supported by rendered pillars with pairs of fluted columns.				
Condition					
Precinct/Parent PI.	Heritage Precinct Mary Street				
Listing types	Local Heritage Survey Adopted [DATE]				
	Heritage List Adopted [DATE]				
	Heritage Council of Western Australia				
	National Trust of Australia (WA)				
Date	Start 1908 Finish Circa [

ADDITIONAL INFORMATION				
Archaeology				
Other keywords				
Demolition				
Designer				
Builder/maker				
References	Author	Title		
		Town of Claremont Rate Books		
		Post Office Directories		
Owners				

ADDITIONAL IMAGE/S						
Caption						
Image year	Ir	mage by		Copyright		
[PHOTO]						



RESIDENCE, 17 MARY STREET



SIGNIFICANCE			
Significance Level	Moderate Significance: Category 3		
Description	Contributes to the heritage of the locality. Lower integrity/authenticity, not necessarily detracting from		
	the overall significance of the place.		

LOCATIONAL INFORMATION				
LHS No.	350			
Name of item	Residence			
HCWA No.	07775			
ToC Assess No.	2458			
Address	17 Mary Street CLAREMONT 6010			
Location Desc.	Plan 403 Lot 1			
Other names				
Place Type	Individual building			
Local Government	Town of Claremont			
Titles				
GIS Details				

DESCRIPTION				
Current use	Residential			
Former use	Residential			
Constr. Materials	Brick and metal			
Architectural style	Federation Bungalow			
Theme	1898-1918: Creating a Town			
Values				
Statement of	Good example of a Federation Bungalow contributing to the streetscape. The interior of the place is			
Significance	not of heritage significance.			
	Included in the Heritage List for reasons of having been constructed before 1910, meeting the			
	requirements of Section 78 Clause 3(a) of LPS3.			



History	The street location is older than the residential occupation of it, being originally a private right of way between Location 701 and Location 621 which appears to date to the 1890s. Residential development of Mary Street appears to have started in 1902 and was part of a burst of development between 1903-15 which filled in the area between Stirling Highway and the railway line between Mary and Loch Streets. This was the main area of new development for the 1903-15 period and contains most of the Town's stock of housing from this era. By the end of the 1903-15 development period there were 1,240 houses within the town with housing types that were mainly brick Federation Bungalow and Federation Queen Anne with three to five rooms.						
Integrity & Authenticity							
Description	Single-storey, painted brickwork and a Zincalume roof. There is a protruding parapeted frontispiece. A double carport with hipped roof with vented hip at apex is in the immediate setback of the property.						
Condition							
Precinct/Parent Pl.	Heritage Precinct			Mary Street			
Listing types	Local Heritage Survey			Adopted [DATE]			
	Heritage List Adopted [DATE]						
	Heritage Council of Western Australia						
	National Trust of Australia (WA)						
Date	Start	1908		Finish		Circa	

	ADDITIONAL INFORMATION				
Archaeology					
Other keywords					
Demolition					
Designer					
Builder/maker					
References	Author	Title			
		Town of Claremont Rate Books			
		Post Office Directories			
Owners					

ADDITIONAL IMAGE/S					
Caption					
Image year	Image by		Copyright		
[PHOTO]					



RESIDENCE, 18 MARY STREET



SIGNIFICANCE			
Significance Level	Considerable Significance: Category 2		
Description	Very important to the heritage of the locality. High degree of integrity/authenticity.		

LOCATIONAL INFORMATION			
LHS No.	351		
Name of item	Residence		
HCWA No.	07776		
ToC Assess No.	2459		
Address	18 Mary Street CLAREMONT 6010		
Location Desc.	Plan 40971 Lot 801		
Other names			
Place Type	Individual building		
Local Government	Town of Claremont		
Titles			
GIS Details			

	DESCRIPTION
Current use	Residential
Former use	Residential
Constr. Materials	Brick and metal
Architectural style	Federation Bungalow
Theme	1898-1918: Creating a Town
Values	
Statement of	Fine example of a Federation Bungalow contributing to the streetscape. The interior of the place is not
Significance	of heritage significance.
	Included in the Heritage List for reasons of contributing to the townscape, meeting the requirements of
	Section 78 Clause 3(c) of LPS3.
History	The street location is older than the residential occupation of it, being originally a private right of way between Location 701 and Location 621 which appears to date to the 1890s. Residential development



	of Mary Street appears to have started in 1902 and was part of a burst of development between 1903- 15 which filled in the area between Stirling Highway and the railway line between Mary and Loch Streets. This was the main area of new development for the 1903-15 period and contains most of the Town's stock of housing from this era. By the end of the 1903-15 development period there were 1,240 houses within the town with housing types that were mainly brick Federation Bungalow and Federation Queen Anne with three to five rooms.					
Integrity & Authenticity						
Description	Single-storey face brick with an expansive hipped Zincalume roof with a decorative front gable detail with shadow timbers in a curved design against a roughcast wall that is part of the rectangular bay window below comprising three casement windows with diamond leadlight glazing. The bay window is under the full width hipped skillion verandah that extends across the front. The verandah evidences exposed eaves and deep turned post brackets infilled with vertical spaced timbers. Tall face brick chimney with a deep rendered panel and clay pot.					
Condition						
Precinct/Parent Pl.	Heritage Precinct Mary Street					
Listing types	Local Heritage Survey Adopted [DATE]					
	Heritage List Adopted [DATE]					
	Heritage Council of Western Australia			·		
	National Trust of Australia (WA)					
Date	Start 1913		Finish		Circa	

	ADDITIONAL INFORMATION				
Archaeology					
Other keywords					
Demolition					
Designer					
Builder/maker					
References	Author	Title			
		Town of Claremont Rate Books			
		Post Office Directories			
Owners					

ADDITIONAL IMAGE/S						
Caption						
Image year		Image by		Copyright		
[PHOTO]						



RESIDENCE, 19 MARY STREET



SIGNIFICANCE			
Significance Level	Moderate Significance: Category 3		
Description	Contributes to the heritage of the locality. Lower integrity/authenticity, not necessarily detracting from		
	the overall significance of the place.		

	LOCATIONAL INFORMATION			
LHS No.	352			
Name of item	Residence			
HCWA No.	07777			
ToC Assess No.	2460			
Address	19 Mary Street CLAREMONT 6010			
Location Desc.	Plan 4903 Lot 2			
Other names				
Place Type	Individual building			
Local Government	Town of Claremont			
Titles				
GIS Details				

	DESCRIPTION			
Current use	Residential			
Former use	Residential			
Constr. Materials	Brick and metal			
Architectural style	Federation Bungalow			
Theme	1898-1918: Creating a Town			
Values				
Statement of	Good example of a Federation Bungalow contributing to the streetscape. The interior of the place is			
Significance	not of heritage significance.			
	Included in the Heritage List for reasons of having been constructed before 1910, meeting the			
	requirements of Section 78 Clause 3(a) of LPS3.			



History	The street location is older than the residential occupation of it, being originally a private right of way between Location 701 and Location 621 which appears to date to the 1890s. Residential development of Mary Street appears to have started in 1902 and was part of a burst of development between 1903-15 which filled in the area between Stirling Highway and the railway line between Mary and Loch Streets. This was the main area of new development for the 1903-15 period and contains most of the Town's stock of housing from this era. By the end of the 1903-15 development period there were 1,240 houses within the town with housing types that were mainly brick Federation Bungalow and Federation Queen Anne with three to five rooms.						
Integrity & Authenticity	High level of auther	High level of authenticity.					
Description	, ,	Single-storey brick with a hipped roof clad with Zincalume sheeting that extends over the full width verandah at break pitch.					
Condition							
Precinct/Parent Pl.	Heritage Precinct			Mary Stre	et		
Listing types	Local Heritage Survey			Adopted [DATE]			
	Heritage List Adopted [DATE]						
	Heritage Council of Western Australia						
	National Trust of Australia (WA)						
Date	Start	1908		Finish		Circa	

	ADDITIONAL INFORMATION				
Archaeology					
Other keywords					
Demolition					
Designer					
Builder/maker					
References	Author	Title			
		Town of Claremont Rate Books			
		Post Office Directories			
Owners					

ADDITIONAL IMAGE/S						
Caption						
Image year	Image by		Copyright			
[PHOTO]						



RESIDENCE, 21 MARY STREET



SIGNIFICANCE			
Significance Level	Considerable Significance: Category 2		
Description	Very important to the heritage of the locality. High degree of integrity/authenticity.		

	LOCATIONAL INFORMATION			
LHS No.	353			
Name of item	Residence			
HCWA No.	07778			
ToC Assess No.	2462			
Address	21 Mary Street CLAREMONT 6010			
Location Desc.	Plan 4596 Lot 25			
Other names				
Place Type	Individual building			
Local Government	Town of Claremont			
Titles				
GIS Details				

	DESCRIPTION
Current use	Residential
Former use	Residential
Constr. Materials	Brick and tile
Architectural style	Interwar California Bungalow
Theme	1919-39: Interwar boom and bust
Values	
Statement of	Fine representative example of an Interwar California Bungalow residence. The interior of the place is
Significance	not of heritage significance.
	Included in the Heritage List for reasons of contributing to the townscape, meeting the requirements of
	Section 78 Clause 3(c) of LPS3.
History	The street location is older than the residential occupation of it, being originally a private right of way between Location 701 and Location 621 which appears to date to the 1890s. Residential development



	of Mary Street appears to have started in 1902 and was part of a burst of development between 1903-15 which filled in the area between Stirling Highway and the railway line between Mary and Loch Streets. This was the main area of new development for the 1903-15 period and contains most of the Town's stock of housing from this era. By the end of the 1903-15 development period there were 1,240 houses within the town with housing types that were mainly brick Federation Bungalow and Federation Queen Anne with three to five rooms.					
Integrity & Authenticity						
Description	Single-storey painted brickwork. Hipped roof is clad with terracotta tiles and features front half-timbered gable and two smaller gables on side. Roof breaks pitch over verandah that covers half front and extends down side between front and side gables. Verandah is supported by sturdy square posts and spaced vertical timbered balustrade. The gable frontage has a pair of double hung sash windows with multi-paned upper sashes and a timber bracketed tiled awning over.					
Condition						
Precinct/Parent Pl.	Heritage Precinct		Mary Stree	et		
Listing types	Local Heritage Survey		Adopted [[DATE]		
	Heritage List	1	Adopted [DATE]			
	Heritage Council of Western Australia					
	National Trust of Australia (WA)					
Date	Start 1923		Finish		Circa	

	ADDITIONAL INFORMATION				
Archaeology					
Other keywords					
Demolition					
Designer					
Builder/maker					
References	Author	Title			
		Town of Claremont Rate Books			
		Post Office Directories			
Owners					

ADDITIONAL IMAGE/S						
Caption						
Image year		Image by		Copyright		
[PHOTO]						



RESIDENCE, 22 MARY STREET



SIGNIFICANCE			
Significance Level	Considerable Significance: Category 2		
Description	Very important to the heritage of the locality. High degree of integrity/authenticity.		

	LOCATIONAL INFORMATION			
LHS No.	354			
Name of item	Residence			
HCWA No.	07779			
ToC Assess No.	2463			
Address	22 Mary Street CLAREMONT 6010			
Location Desc.	Plan 3258 Lot 34			
Other names				
Place Type	Individual building			
Local Government	Town of Claremont			
Titles				
GIS Details				

	DESCRIPTION
Current use	Residential
Former use	Residential
Constr. Materials	Brick and metal
Architectural style	Federation Bungalow
Theme	1898-1918: Creating a Town
Values	
Statement of	Fine example of a Federation Bungalow contributing to the streetscape. The interior of the place is not
Significance	of heritage significance.
	Included in the Heritage List for reasons of contributing to the townscape, meeting the requirements of
	Section 78 Clause 3(c) of LPS3.
History	The street location is older than the residential occupation of it, being originally a private right of way between Location 701 and Location 621 which appears to date to the 1890s. Residential development



	of Mary Street appears to have started in 1902 and was part of a burst of development between 1903- 15 which filled in the area between Stirling Highway and the railway line between Mary and Loch Streets. This was the main area of new development for the 1903-15 period and contains most of the Town's stock of housing from this era. By the end of the 1903-15 development period there were 1,240 houses within the town with housing types that were mainly brick Federation Bungalow and Federation Queen Anne with three to five rooms.						
Integrity & Authenticity							
Description	Single-storey, face brickwork, with a hipped Zincalume roof, and a central front face brick chimney, with moulded corbel top. The roof features a half-timbered front protruding gable with a set of three casement windows with a bracket at the base and covered at the top by a decorative bracketed awning. A bullnose verandah extends across the front and covers a narrow verandah along the side to the front entry that is recessed. The front wall evidences a bachelor window. The timber-floored verandah is accessed by a flight of three steps.						
Condition		•	•				
Precinct/Parent Pl.	Heritage Precinct			Mary Stre	et		
Listing types	Local Heritage Surv	rey		Adopted [DATE]			
	Heritage List			Adopted [DATE]			
	Heritage Council of	Western Australia					
	National Trust of Au	ıstralia (WA)					
Date	Start	1914		Finish		Circa	

	ADDITIONAL INFORMATION				
Archaeology					
Other keywords					
Demolition					
Designer					
Builder/maker					
References	Author	Title			
		Town of Claremont Rate Books			
		Post Office Directories			
Owners					

ADDITIONAL IMAGE/S						
Caption						
Image year		Image by		Copyright		
[PHOTO]						



RESIDENCE, 23 MARY STREET



	SIGNIFICANCE
Significance Level	Considerable Significance: Category 2
Description	Very important to the heritage of the locality. High degree of integrity/authenticity.

LOCATIONAL INFORMATION			
LHS No.	355		
Name of item	Residence		
HCWA No.	07780		
ToC Assess No.	2464		
Address	23 Mary Street CLAREMONT 6010		
Location Desc.	Plan 678 Lot 7		
Other names			
Place Type	Individual building		
Local Government	Town of Claremont		
Titles			
GIS Details			

	DESCRIPTION			
Current use	Residential			
Former use	Residential			
Constr. Materials	Brick and metal			
Architectural style	Federation Bungalow			
Theme	1898-1918: Creating a Town			
Values				
Statement of	Fine example of a Federation Bungalow contributing to the streetscape. The interior of the place is not			
Significance	of heritage significance.			
	Included in the Heritage List for reasons of having been constructed before 1910, meeting the requirements of Section 78 Clause 3(a) of LPS3.			
History	The street location is older than the residential occupation of it, being originally a private right of way between Location 701 and Location 621 which appears to date to the 1890s. Residential development			



	National Trust of Australia (WA)				
	Heritage Council of Western Australia				
	Heritage List		Adopted [DATE]		
Listing types	Local Heritage Survey Adopted [DATE]				
Precinct/Parent Pl.	Heritage Precinct	Mary Stre	eet		
Condition					
Authenticity Description	Single-storey tuckpointed brickwork with rendered band. Gambrel, hipped Zincalume roof has front half-timbered gable. Face brick chimney has deep rendered and moulded corbel top. Bullnose verandah extends across the front and down non-gable side. Verandah is detailed in decorative lattice and vertical valance with deep curved brackets to turned timber posts. Criss-cross balustrade is in front bays of verandah with lattice enclosure above at the end bay (both sides) and further enclosures along side. Timber-floor verandah is elevated on limestone foundation and accessed by flight of curved concrete steps.				
Integrity &	of Mary Street appears to have started in 1902 and was part of a burst of development between 1903- 15 which filled in the area between Stirling Highway and the railway line between Mary and Loch Streets. This was the main area of new development for the 1903-15 period and contains most of the Town's stock of housing from this era. By the end of the 1903-15 development period there were 1,240 houses within the town with housing types that were mainly brick Federation Bungalow and Federation Queen Anne with three to five rooms.				

	ADDITIONAL INFORMATION			
Archaeology				
Other keywords				
Demolition				
Designer				
Builder/maker				
References	Author	Title		
		Town of Claremont Rate Books		
		Post Office Directories		
Owners				

ADDITIONAL IMAGE/S						
Caption						
Image year		Image by		Copyright		
[PHOTO]						



RESIDENCE, 24 MARY STREET



	SIGNIFICANCE
Significance Level	Considerable Significance: Category 2
Description	Very important to the heritage of the locality. High degree of integrity/authenticity.

LOCATIONAL INFORMATION			
LHS No.	356		
Name of item	Residence		
HCWA No.	07781		
ToC Assess No.	2465		
Address	24 Mary Street CLAREMONT 6010		
Location Desc.	Plan 3258 Lot 35		
Other names			
Place Type	Individual building		
Local Government	Town of Claremont		
Titles			
GIS Details			

	DESCRIPTION
Current use	Residential
Former use	Residential
Constr. Materials	Brick and tile
Architectural style	Interwar California Bungalow
Theme	1919-39: Interwar boom and bust
Values	
Statement of	Fine representative example of an Interwar California Bungalow residence. The interior of the place is
Significance	not of heritage significance.
	Included in the Heritage List for reasons of contributing to the townscape, meeting the requirements of
	Section 78 Clause 3(c) of LPS3.
History	The street location is older than the residential occupation of it, being originally a private right of way between Location 701 and Location 621 which appears to date to the 1890s. Residential development



	of Mary Street appears to have started in 1902 and was part of a burst of development between 1903-15 which filled in the area between Stirling Highway and the railway line between Mary and Loch Streets. This was the main area of new development for the 1903-15 period and contains most of the Town's stock of housing from this era. By the end of the 1903-15 development period there were 1,240 houses within the town with housing types that were mainly brick Federation Bungalow and Federation Queen Anne with three to five rooms.					
Integrity & Authenticity						
Description	Single-storey painted brick with a low pitch hipped terracotta tiled roof with a small gablet over a truncated corner. The roof extends over verandahs to the front and one side. It is supported by splayed square timber posts with brackets stepped along the beam. A set of three multi-paned casement windows is on the truncated wall with a multi-paned pair of French doors on the front.					
Condition						
Precinct/Parent Pl.	Heritage Precinct		Mary Street			
Listing types	Local Heritage Survey		Adopted [DATE]			
	Heritage List		Adopted [DATE]			
	Heritage Council of Western Australia					
	National Trust of Australia (WA)					
Date	Start 1923		Finish		Circa	

ADDITIONAL INFORMATION				
Archaeology				
Other keywords				
Demolition				
Designer				
Builder/maker				
References	Author	Title		
		Town of Claremont Rate Books		
		Post Office Directories		
Owners				

ADDITIONAL IMAGE/S					
Caption					
Image year		Image by		Copyright	
[PHOTO]					



RESIDENCE, 25 MARY STREET



	SIGNIFICANCE
Significance Level	Considerable Significance: Category 2
Description	Very important to the heritage of the locality. High degree of integrity/authenticity.

LOCATIONAL INFORMATION			
LHS No.	357		
Name of item	Residence		
HCWA No.	07782		
ToC Assess No.	2466		
Address	25 Mary Street CLAREMONT 6010		
Location Desc.	Plan 678 Lot 6		
Other names			
Place Type	Individual building		
Local Government	Town of Claremont		
Titles			
GIS Details			

	DESCRIPTION
Current use	Residential
Former use	Residential
Constr. Materials	Brick and metal
Architectural style	Federation Queen Anne
Theme	1898-1918: Creating a Town
Values	
Statement of	Fine example of a Federation Queen Anne residence contributing to the streetscape. The interior of
Significance	the place is not of heritage significance.
	Included in the Heritage List for reasons of having been constructed before 1910, meeting the requirements of Section 78 Clause 3(a) of LPS3.
History	The street location is older than the residential occupation of it, being originally a private right of way between Location 701 and Location 621 which appears to date to the 1890s. Residential development



Date	Start 1909		Finish		Circa	Ιп
	National Trust of Australia (WA)					
	Heritage Council of Western Australia		idopica [L	2/ (TE)		
	Heritage List Adopted [DATE]			-		
Listing types	Local Heritage Survey		Adopted [[
Precinct/Parent Pl.	Heritage Precinct	l N	Mary Stree	et		
Condition	, ,					
Authenticity Description	Single-storey painted brickwork with a rendered band. The gambrel hipped Zincalume roof features three half-timbered gables, namely on two protruding gable walls at front and side, linked by a bullnose verandah, and a gable over the truncated corner under the verandah. The verandah is detailed with a decorative circle pattern valance, turned timber posts and vertical timber balustrade with regular decorative verticals. A tall rectangular painted brick chimney is dominant on the front with a deep-corbelled moulding at the top. The timber-floored verandah is elevated on a limestone foundation and accessed by a flight of curved concrete steps. Landscaped garden.					
Integrity &	of Mary Street appears to have started in 1902 and was part of a burst of development between 1903- 15 which filled in the area between Stirling Highway and the railway line between Mary and Loch Streets. This was the main area of new development for the 1903-15 period and contains most of the Town's stock of housing from this era. By the end of the 1903-15 development period there were 1,240 houses within the town with housing types that were mainly brick Federation Bungalow and Federation Queen Anne with three to five rooms.					

	ADDITIONAL INFORMATION			
Archaeology				
Other keywords				
Demolition				
Designer				
Builder/maker				
References	Author	Title		
		Town of Claremont Rate Books		
		Post Office Directories		
Owners				

ADDITIONAL IMAGE/S						
Caption						
Image year		Image by		Copyright		
[PHOTO]						



WYANDRA, 4 MELVILLE STREET



	SIGNIFICANCE
Significance Level	Considerable Significance: Category 2
Description	Very important to the heritage of the locality. High degree of integrity/authenticity.

LOCATIONAL INFORMATION			
LHS No.	358		
Name of item	Wyandra		
HCWA No.	17545		
ToC Assess No.	2146		
Address	4 Melville Street CLAREMONT 6010		
Location Desc.	Plan 42309 Lot 4		
Other names			
Place Type	Individual building		
Local Government	Town of Claremont		
Titles			
GIS Details			

	DESCRIPTION			
Current use	Residential			
Former use	Residential			
Constr. Materials	Brick and tile			
Architectural style	Federation Bungalow			
Theme	1898-1918: Creating a Town			
Values				
Statement of Significance	Wyandra is a fine example of a Federation Bungalow. The historical value of the various hospital and medical facilities located there is significant for the Town of Claremont. The interior of the place is not of heritage significance. Included in the Heritage List for reasons of having been constructed before 1910, meeting the requirements of Section 78 Clause 3(a) of LPS3.			



History	1951- 1972 preventorium for infants on anti-tuberculosis campaign 1978-2001 and Residential Hostel For Intellectually Disabled Women 1910-1932. Edwin Charles Stott founder of Stott & Co Business College one of best known in Western Australia during the 20th century. Stott retained ownership until 1940s.					
Integrity & Authenticity						
Description	The single-storey brick residence has an expansive frontage with a prominent half-timbered gable. Walls have rendered bands. The face brick walls have recently been tuckpointed. Face limestone foundations are evident due to the elevated location of the residence. The hipped tile roof has an apex gablet. The roof extends over the return front verandah and side verandah at break pitch. The verandah has a new turned timber balustrade and a similar valance with turned timber posts. A curved concrete staircase leads to the entry on the verandah. The chimneys are pointed face brick with deep-corbelled moulding. There is a weatherboard clad skillion extension on the side of the gable frontage.					
Condition						
Precinct/Parent Pl.	Heritage Precinct					
Listing types	Local Heritage Survey		Adopted [DATE]			
	Heritage List		Adopted [DATE]			
	Heritage Council of Western Australia	•				
	National Trust of Australia (WA)					
Date	Start 1907		Finish	1970	Circa	

ADDITIONAL INFORMATION				
Archaeology				
Other keywords				
Demolition				
Designer				
Builder/maker				
References	Author	Title		
		Town of Claremont Rate Books		
	Post Office Directories			
Owners	Sydney Roberts, Registrar of Mines Original Owner			
	Edwin Stott, founder of Stott & Co Business College 1940s owner			

	ADDITIO	NAL IMAGE/S		
Caption				
Image year	Image by		Copyright	
[PHOTO]				



RESIDENCE, 13 MELVILLE STREET



	SIGNIFICANCE
Significance Level	Considerable Significance: Category 2
Description	Very important to the heritage of the locality. High degree of integrity/authenticity.

LOCATIONAL INFORMATION		
LHS No.	359	
Name of item	Residence	
HCWA No.	17544	
ToC Assess No.	2478	
Address	13 Melville Street CLAREMONT 6010	
Location Desc.	Plan 22914 Lot 1	
Other names		
Place Type	Individual building	
Local Government	Town of Claremont	
Titles		
GIS Details		

	DESCRIPTION
Current use	Residential
Former use	Residential
Constr. Materials	Timber and metal
Architectural style	Federation Bungalow
Theme	1898-1918: Creating a Town
Values	
Statement of	A fine representative example of a weatherboard clad Federation Bungalow residence. The interior of
Significance	the place is not of heritage significance.
	Included in the Heritage List for reasons of having been constructed before 1910, meeting the
	requirements of Section 78 Clause 3(a) of LPS3.
History	



Integrity & Authenticity							
Description	The single-storey weath front skillion verandah whigh limestone fence.						
Condition							
Precinct/Parent Pl.	Heritage Precinct						
Listing types	Local Heritage Survey Adopte		Adopted [[Adopted [DATE]			
	Heritage List			Adopted [DATE]			
	Heritage Council of Western Australia						
	National Trust of Austra	alia (WA)					
Date	Start 19	903		Finish		Circa	

	ADDITIONAL INFORMATION				
Archaeology					
Other keywords					
Demolition					
Designer					
Builder/maker					
References	Author	Title			
		Town of Claremont Rate Books			
		Post Office Directories			
Owners					

		ADDITIONA	L IMAGE/S		
Caption					
Image year		Image by		Copyright	
[PHOTO]					



RESIDENCE, 21 MELVILLE STREET



	SIGNIFICANCE
Significance Level	Considerable Significance: Category 2
Description	Very important to the heritage of the locality. High degree of integrity/authenticity.

LOCATIONAL INFORMATION		
LHS No.	360	
Name of item	Residence	
HCWA No.	07784	
ToC Assess No.	5146	
Address	21 Melville Street CLAREMONT 6010	
Location Desc.	Plan 57174 Lot 1	
Other names		
Place Type	Individual building	
Local Government	Town of Claremont	
Titles		
GIS Details		

	DESCRIPTION
Current use	Residential
Former use	Residential
Constr. Materials	Brick and metal
Architectural style	Federation Bungalow
Theme	1898-1918: Creating a Town
Values	
Statement of Significance	A fine representative example of a weatherboard clad Federation Bungalow residence, with historic associations as a private hospital. The interior of the place is not of heritage significance. Included in the Heritage List for reasons of contributing to the townscape, meeting the requirements of Section 78 Clause 3(c) of LPS3.
History	



Integrity & Authenticity							
Description	detailing. There is e	The single-storey residence has a verandah with an arched timber valance with spaced vertical timber detailing. There is evidence of long profile steel cladding to the roof. The residence is obscured from the street view by mature plantings and a high Colorbond fence on the boundary.					
Condition							
Precinct/Parent Pl.	Heritage Precinct						
Listing types	Local Heritage Survey Adopted [DATE]						
	Heritage List Adopted [DATE]						
	Heritage Council of Western Australia						
	National Trust of Au	stralia (WA)					
Date	Start	1917		Finish		Circa	

	ADDITIONAL INFORMATION			
Archaeology				
Other keywords				
Demolition				
Designer				
Builder/maker				
References	Author	Title		
		Town of Claremont Rate Books		
		Post Office Directories		
Owners				

ADDITIONAL IMAGE/S					
Caption					
Image year	Image year Copyright				
[PHOTO]					



RESIDENCE, 23 MELVILLE STREET



	SIGNIFICANCE
Significance Level	Moderate Significance: Category 3
Description	Contributes to the heritage of the locality. Lower integrity/authenticity, not necessarily detracting from
	the overall significance of the place.

	LOCATIONAL INFORMATION		
LHS No.	361		
Name of item	Residence		
HCWA No.	07785		
ToC Assess No.	2488		
Address	23 Melville Street CLAREMONT 6010		
Location Desc.	Plan 4625 Lot 3		
Other names			
Place Type	Individual building		
Local Government	Town of Claremont		
Titles			
GIS Details			

	DESCRIPTION
Current use	Residential
Former use	Residential
Constr. Materials	Brick and metal
Architectural style	Federation Bungalow
Theme	1919-39: Interwar boom and bust
Values	
Statement of	A good example of the Federation Bungalow style of architecture which contributes to the streetscape.
Significance	The interior of the place is not of heritage significance.
	Included in the Heritage List for reasons of contributing to the townscape, meeting the requirements of
	Section 78 Clause 3(c) of LPS3.



History	Built 1919 for L. H.	Whitewood					
	1992: Additions and	1992: Additions and garage					
Integrity & Authenticity							
Description	with two tall roughca Eaves are lined with length verandah is u	Single-storey smooth rendered house in Federation Queen Anne style of architecture. Roof is hipped with two tall roughcast rendered chimneys, and a gable over the projecting bay with timber struts. Eaves are lined with timber. Projecting bay has two timber sash windows with rendered sills. Half-length verandah is under continuous metal roof supported by turned timber posts and filigree brackets. Entry door has top and side light panes. Low timber picket fence to boundaries (corner block). There is a rear single-storey addition.			ckets.		
Condition							
Precinct/Parent Pl.	Heritage Precinct						
Listing types	Local Heritage Survey			Adopted [I	DATE]		
	Heritage List Adopted [DATE]						
	Heritage Council of Western Australia						
	National Trust of Australia (WA)						
Date	Start	1919	Finish Circa		Circa		

	ADDITIONAL INFORMATION			
Archaeology				
Other keywords				
Demolition				
Designer				
Builder/maker				
References	Author	Title		
		Town of Claremont Rate Books		
		Post Office Directories		
Owners				

	ADDITIONA	L IMAGE/S	
Caption			
Image year	Image by	Copyright	
[PHOTO]			



RESERVE STREET GROUP





	SIGNIFICANCE
Significance Level	Considerable Significance: Category 2
Description	Very important to the heritage of the locality. High degree of integrity/authenticity.

	LOCATIONAL INFORMATION
LHS No.	441
Name of item	Reserve Street Group
HCWA No.	
ToC Assess No.	
Address	4, 6, 10, 12, 14, 16, 18, 22, 24-26, 28-33, 36, 37, 41 Reserve Street CLAREMONT 6010
Location Desc.	
Other names	
Place Type	Group
Local Government	Town of Claremont
Titles	
GIS Details	

	DESCRIPTION
Current use	Residential
Former use	Residential
Constr. Materials	
Architectural style	
Theme	



Values						
Statement of Significance	Reserve Street Group represents a substantial, consistent, and identifiable aesthetic of Federation architecture being predominantly quality residences with fine examples being No. 6 associated with the Presentation College, No. 10, and the home of the builder William Williams at No. 25, in demonstrating the calibre of the residential environment. Together the residences form a significant Federation streetscape environment. Included in the Heritage List for reasons of contributing to the townscape, meeting the requirements of Section 78 Clause 3(c) of LPS3, and classified by the National Trust of Australia (WA), meeting the requirements of Section 78 Clause 4 of LPS3.					
History						
Integrity & Authenticity						
Description						
Condition						
Precinct/Parent Pl.	Heritage Precinct Reserve Street		treet			
Listing types	Local Heritage Survey		Adopted [DATE]			
	Heritage List		Adopted [DATE]			
	Heritage Council of Western Australia					
	National Trust of Australia (WA) Classified 8 June 1982					
Date	Start		Finish		Circa	

	ADDITIONAL INFORMATION			
Archaeology				
Other keywords				
Demolition				
Designer				
Builder/maker				
References	Author	Title		
		Town of Claremont Rate Books		
		Post Office Directories		
Owners				

	ADDITIO	NAL IMAGE/S		
Caption				
Image year	Image by		Copyright	
[PHOTO]				



RESIDENCE, 4 RESERVE STREET



	SIGNIFICANCE
Significance Level	Moderate Significance: Category 3
Description	Contributes to the heritage of the locality. Lower integrity/authenticity, not necessarily detracting from
	the overall significance of the place.

	LOCATIONAL INFORMATION
LHS No.	442
Name of item	Residence
HCWA No.	08055
ToC Assess No.	2984
Address	4 Reserve Street CLAREMONT 6010
Location Desc.	Plan 4854 Lot 1
Other names	
Place Type	Individual building
Local Government	Town of Claremont
Titles	
GIS Details	

	DESCRIPTION
Current use	Residential
Former use	Residential
Constr. Materials	Brick and metal
Architectural style	Interwar California Bungalow
Theme	1919-39: Interwar boom and bust
Values	
Statement of	Good representative example of an Interwar California Bungalow residence. The interior of the place is
Significance	not of heritage significance.
	Included in the Heritage List for reasons of contributing to the townscape, meeting the requirements of
	Section 78 Clause 3(c) of LPS3.



History	Many residences in the Reserve Street were constructed during a period of rapid growth in the Town. Population and housing grew steadily with 701 households and businesses in 1905, 872 in 1910 and 1,240 in 1915. The largest area containing houses of this period is the area bounded by Mary, Gugeri, Melville and Loch Streets and Stirling Highway. Surviving heritage homes from this period indicate that housing types were mainly Federation Bungalow and Federation Queen Anne with three to five rooms.			and igeri, e that			
Integrity &							
Authenticity							
Description	Single-storey painted brick residence with symmetrical hipped Zincalume roof and separate hipped skillion perimeter verandah. Timber verandah floor. Tall painted brick chimneys with moulded corbelling and clay pots. Front brick fence.			ed			
Condition							
Precinct/Parent Pl.	Heritage Precinct			Reserve Street			
Listing types	Local Heritage Survey			Adopted [DATE]			
	Heritage List			Adopted [DATE]			
	Heritage Council of Western Australia						
	National Trust of Au	ational Trust of Australia (WA) Classified 8 June 1982					
Date	Start	1920	Finish Circa		Circa		

	ADDITIONAL INFORMATION			
Archaeology				
Other keywords				
Demolition				
Designer				
Builder/maker				
References	Author	Title		
		Town of Claremont Rate Books		
		Post Office Directories		
Owners				

	ADDITION	AL IMAGE/S		
Caption				
Image year	Image by		Copyright	
[PHOTO]				



PRESENTATION CONVENT, 6 RESERVE STREET



	SIGNIFICANCE
Significance Level	Considerable Significance: Category 2
Description	Very important to the heritage of the locality. High degree of integrity/authenticity.

	LOCATIONAL INFORMATION		
LHS No.	443		
Name of item	Presentation Convent		
HCWA No.	25771		
ToC Assess No.	307		
Address	6 Reserve Street CLAREMONT 6010		
Location Desc.	Plan 4854 Lot 2		
Other names	Rose Villa		
Place Type	Individual building		
Local Government	Town of Claremont		
Titles			
GIS Details			

	DESCRIPTION
Current use	Religious
Former use	Residential
Constr. Materials	Brick and metal
Architectural style	Federation Bungalow
Theme	1898-1918: Creating a Town
Values	
Statement of	
Significance	
History	Owned by the Order of Presentation Nuns since the early 1940s
	Many residences in the Reserve Street were constructed during a period of rapid growth in the Town. Population and housing grew steadily with 701 households and businesses in 1905, 872 in 1910 and



	1,240 in 1915. The largest area containing houses of this period is the area bounded by Mary, Gugeri, Melville and Loch Streets and Stirling Highway. Surviving heritage homes from this period indicate that housing types were mainly Federation Bungalow and Federation Queen Anne with three to five rooms.			that		
Integrity & Authenticity						
Description	Single-storey, face brick with rendered banding on a face limestone foundation. The hipped Zincalume clad roof has a dominant gable bracketed to the wall above a facetted window bay. The half front and side return verandah has a bullnose roof, spaced vertical timber valance, decorative brackets, pairs of turned timber posts and spaced timber balustrade. Decorative c.1970s block fence.					
Condition						
Precinct/Parent Pl.	Heritage Precinct		Reserve S	Street		
Listing types	Local Heritage Survey		Adopted [I	DATE]		
	Heritage List		Adopted [I	DATE]		
	Heritage Council of Western Australia					
	National Trust of Australia (WA) Classified 8 June 1982					
Date	Start 1902		Finish		Circa	$\overline{\mathbf{A}}$

		ADDITIONAL INFORMA	ATION
Archaeology			
Other keywords			
Demolition			
Designer			
Builder/maker			
References	Author		Title
			Town of Claremont Rate Books
			Post Office Directories
Owners	Bernard Stein	Original owner (1902-16)	

		ADDITIONA	L IMAGE/S		
Caption					
Image year		Image by		Copyright	
[PHOTO]					



RESIDENCE, 10 RESERVE STREET



	SIGNIFICANCE
Significance Level	Considerable Significance: Category 2
Description	Very important to the heritage of the locality. High degree of integrity/authenticity.

LOCATIONAL INFORMATION		
LHS No.	444	
Name of item	Residence	
HCWA No.	08056	
ToC Assess No.	2986	
Address	10 Reserve Street CLAREMONT 6010	
Location Desc.	Plan 31780 Lot 200	
Other names		
Place Type	Individual building	
Local Government	Town of Claremont	
Titles		
GIS Details		

	DESCRIPTION
Current use	Residential
Former use	Residential
Constr. Materials	Brick and metal
Architectural style	Federation Bungalow
Theme	1898-1918: Creating a Town
Values	
Statement of Significance	Fine example of a 1914 Federation Bungalow, with associations to the Order of Presentation Nuns since the early 1940s. The interior of the place is not of heritage significance. Included in the Heritage List for reasons of contributing to the townscape, meeting the requirements of Section 78 Clause 3(c) of LPS3, and classified by the National Trust of Australia (WA), meeting the requirements of Section 78 Clause 4 of LPS3.



History	Many residences in the Reserve Street were constructed during a period of rapid growth in the Town. Population and housing grew steadily with 701 households and businesses in 1905, 872 in 1910 and 1,240 in 1915. The largest area containing houses of this period is the area bounded by Mary, Gugeri, Melville and Loch Streets and Stirling Highway. Surviving heritage homes from this period indicate that housing types were mainly Federation Bungalow and Federation Queen Anne with three to five rooms.		
Integrity & Authenticity			
Description	Single-storey, face brick with rendered banding on a face limestone foundation. The hipped Zincalume clad roof has a dominant gable with decorative half-timber on roughcast, and a gable over the truncated verandah corner. A bullnose verandah is facetted around a bay window aligned with the front gable, and extends across the front, truncation and along the side. The verandah has decorative brackets and turned timber posts with a spaced vertical timber valance between the entry posts at the top of the splayed staircase.		
Condition			
Precinct/Parent Pl.	Heritage Precinct	Reserve Street	
Listing types	Local Heritage Survey	Adopted [DATE]	
	Heritage List	Adopted [DATE]	
	Heritage Council of Western Australia		
	National Trust of Australia (WA)	Classified 8 June 1982	
Date	Start 1914	Finish Circa	

ADDITIONAL INFORMATION			
Archaeology			
Other keywords			
Demolition			
Designer			
Builder/maker			
References	Author	Title	
		Town of Claremont Rate Books	
		Post Office Directories	
Owners			

		ADDITIONA	L IMAGE/S		
Caption					
Image year		Image by		Copyright	
[PHOTO]					



ST THOMAS CHURCH (FMR), 12 RESERVE STREET



	SIGNIFICANCE
Significance Level	Considerable Significance: Category 2
Description	Very important to the heritage of the locality. High degree of integrity/authenticity.

LOCATIONAL INFORMATION		
LHS No.	445	
Name of item	St Thomas' Church (fmr)	
HCWA No.	08057	
ToC Assess No.	2987	
Address	12 Reserve Street CLAREMONT 6010	
Location Desc.	Plan 70230 Lot 503	
Other names		
Place Type	Individual building	
Local Government	Town of Claremont	
Titles		
GIS Details		

	DESCRIPTION
Current use	Residential
Former use	Religious
Constr. Materials	Brick and metal
Architectural style	Federation Gothic
Theme	1898-1918: Creating a Town
Values	
Statement of	Fine, simple example of the Federation Gothic applied to a church later converted in the 1970s to a
Significance	residence. Associated with Claremont's Catholic community. The interior of the place is not of heritage
	significance.



	Included in the Heritage List for reasons of contributing to the townscape, meeting the requirements of Section 78 Clause 3(c) of LPS3, and classified by the National Trust of Australia (WA), meeting the requirements of Section 78 Clause 4 of LPS3.						
History	·						
Integrity & Authenticity							
Description	Double volume gable roof with smaller gable entry porch central on the frontage. Brick rendered front fence.						
Condition							
Precinct/Parent Pl.	Heritage Precinct	Heritage Precinct		Reserve S	Street		
Listing types	Local Heritage Survey			Adopted [I	DATE]		
	Heritage List	Heritage List		Adopted [DATE]			
	Heritage Council of Western Australia			_			
	National Trust of Australia (WA)			Classified	8 June 1982		
Date	Start 19	912		Finish		Circa	

ADDITIONAL INFORMATION				
Archaeology				
Other keywords				
Demolition				
Designer				
Builder/maker				
References	Author	Title		
		Town of Claremont Rate Books		
		Post Office Directories		
Owners				

		ADDITIONA	L IMAGE/S		
Caption					
Image year		Image by		Copyright	
	[PHOTO]				



RESIDENCE, 14 RESERVE STREET



SIGNIFICANCE		
Significance Level	Considerable Significance: Category 2	
Description	Very important to the heritage of the locality. High degree of integrity/authenticity.	

	LOCATIONAL INFORMATION	
LHS No.	446	
Name of item	Residence	
HCWA No.	08058	
ToC Assess No.	2988	
Address	14 Reserve Street CLAREMONT 6010	
Location Desc.	Plan 31780 Lot 204	
Other names		
Place Type	Individual building	
Local Government	Town of Claremont	
Titles		
GIS Details		

	DESCRIPTION	
Current use	Residential	
Former use	Residential	
Constr. Materials	Brick and metal	
Architectural style	Federation Georgian	
Theme	Theme 1898-1918: Creating a Town	
Values		
Statement of	Statement of Fine example of the 1902 Federation Georgian style. The interior of the place is not of heritage	
Significance	Significance significance.	
	Included in the Heritage List for reasons of having been constructed before 1910, meeting the	
	requirements of Section 78 Clause 3(a) of LPS3. Classified by the National Trust of Australia (WA),	
	meeting the requirements of Section 78 Clause 4 of LPS3.	



History	Many residences in the Reserve Street were constructed during a period of rapid growth in the Town. Population and housing grew steadily with 701 households and businesses in 1905, 872 in 1910 and 1,240 in 1915. The largest area containing houses of this period is the area bounded by Mary, Gugeri, Melville and Loch Streets and Stirling Highway. Surviving heritage homes from this period indicate that housing types were mainly Federation Bungalow and Federation Queen Anne with three to five rooms.				
Integrity & Authenticity					
Description	Single-storey, face brick with a hipped Zincalume roof and bullnose verandah. The symmetrical residence has a central entry flanked by double hung sash windows. The verandah has decorative brackets and collared timber posts with vertical timber balustrade between. Central splayed entry steps. Face brick chimney with moulded corbel.				
Condition					
Precinct/Parent Pl.	Heritage Precinct	Reserve	Street		
Listing types	Local Heritage Survey	Adopted	[DATE]		
	Heritage List	Adopted	Adopted [DATE]		
	Heritage Council of Western Australia				
	National Trust of Australia (WA) Classified 8 June 1982				
Date	Start 1902	Finish		Circa	

	ADDITIONAL INFORMATION			
Archaeology				
Other keywords				
Demolition				
Designer				
Builder/maker				
References	Author	Title		
		Town of Claremont Rate Books		
		Post Office Directories		
Owners				

		ADDITIONA	L IMAGE/S		
Caption					
Image year		Image by		Copyright	
[PHOTO]					



RESIDENCE, 16 RESERVE STREET



SIGNIFICANCE		
Significance Level	Moderate Significance: Category 3	
Description Contributes to the heritage of the locality. Lower integrity/authenticity, not necessarily detracting from		
	the overall significance of the place.	

	LOCATIONAL INFORMATION		
LHS No.	447		
Name of item	Residence		
HCWA No.	08059		
ToC Assess No.	2989		
Address	16 Reserve Street CLAREMONT 6010		
Location Desc.	Plan 6104 Lots 1 & 5		
Other names			
Place Type	Individual building		
Local Government	Town of Claremont		
Titles			
GIS Details			

	DESCRIPTION
Current use	Residential
Former use	Residential
Constr. Materials	Brick and metal
Architectural style	Federation Bungalow
Theme	1898-1918: Creating a Town
Values	
Statement of	Good example of a 1910 Federation Bungalow. The interior of the place is not of heritage significance.
Significance	Included in the Heritage List for reasons of contributing to the townscape, meeting the requirements of
	Section 78 Clause 3(c) of LPS3, and classified by the National Trust of Australia (WA), meeting the
	requirements of Section 78 Clause 4 of LPS3.



History	Many residences in the Reserve Street were constructed during a period of rapid growth in the Town. Population and housing grew steadily with 701 households and businesses in 1905, 872 in 1910 and 1,240 in 1915. The largest area containing houses of this period is the area bounded by Mary, Gugeri, Melville and Loch Streets and Stirling Highway. Surviving heritage homes from this period indicate that housing types were mainly Federation Bungalow and Federation Queen Anne with three to five rooms.					
Integrity & Authenticity						
Description	Single-storey, face brick and rendered banding with a hipped Zincalume clad roof with a dominant decorative half-timbered gable detail. The half front and side return verandah has a bullnose roof and square posts. The roof evidences extensions and interventions.					
Condition						
Precinct/Parent Pl.	Heritage Precinct		Reserve Street			
Listing types	Local Heritage Survey		Adopted [DATE]			
	Heritage List		Adopted [DATE]			
	Heritage Council of Western Australia					
	National Trust of Australia (WA) Classified 8 June 1982					
Date	Start 1910		Finish		Circa	

ADDITIONAL INFORMATION			
Archaeology			
Other keywords			
Demolition			
Designer			
Builder/maker			
References	Author	Title	
		Town of Claremont Rate Books	
		Post Office Directories	
Owners			

	ADDITION	AL IMAGE/S		
Caption				
Image year	Image by		Copyright	
		ЮТО]		



RESIDENCE, 18 RESERVE STREET



	SIGNIFICANCE
Significance Level	Moderate Significance: Category 3
Description	Contributes to the heritage of the locality. Lower integrity/authenticity, not necessarily detracting from
	the overall significance of the place.

	LOCATIONAL INFORMATION		
LHS No.	448		
Name of item	Residence		
HCWA No.	08060		
ToC Assess No.	2990		
Address	18 Reserve Street CLAREMONT 6010		
Location Desc.	Plan 6104 Lot 2		
Other names			
Place Type	Individual building		
Local Government	Town of Claremont		
Titles			
GIS Details			

	DESCRIPTION
Current use	Residential
Former use	Residential
Constr. Materials	Brick and metal
Architectural style	Federation Bungalow
Theme	1898-1918: Creating a Town
Values	
Statement of	Good example of a 1909 Federation Bungalow. The interior of the place is not of heritage significance.
Significance	Included in the Heritage List for reasons of having been constructed before 1910, meeting the
	requirements of Section 78 Clause 3(a) of LPS3. Classified by the National Trust of Australia (WA),
	meeting the requirements of Section 78 Clause 4 of LPS3.



History	Many residences in the Reserve Street were constructed during a period of rapid growth in the Town. Population and housing grew steadily with 701 households and businesses in 1905, 872 in 1910 and 1,240 in 1915. The largest area containing houses of this period is the area bounded by Mary, Gugeri, Melville and Loch Streets and Stirling Highway. Surviving heritage homes from this period indicate that housing types were mainly Federation Bungalow and Federation Queen Anne with three to five rooms.					
Integrity & Authenticity						
Description	Single-storey painted brick with a hipped Zincalume clad roof with a dominant decorative half-timbered gable detail. The half front and side return verandah has a bullnose roof and decorative valance. The roof evidences extensions and interventions.					
Condition						
Precinct/Parent Pl.	Heritage Precinct		Reserve Street			
Listing types	Local Heritage Survey		Adopted [DATE]			
	Heritage List		Adopted [DATE]			
	Heritage Council of Western Australia					
	National Trust of Australia (WA) Classified 8 June 1982					
Date	Start 1909		Finish		Circa	

ADDITIONAL INFORMATION			
Archaeology			
Other keywords			
Demolition			
Designer			
Builder/maker			
References	Author	Title	
		Town of Claremont Rate Books	
		Post Office Directories	
Owners			

	ADDITION	AL IMAGE/S		
Caption				
Image year	Image by		Copyright	
	[PI	ЮТО]		



RESIDENCE, 22 RESERVE STREET



	SIGNIFICANCE
Significance Level	Moderate Significance: Category 3
Description	Contributes to the heritage of the locality. Lower integrity/authenticity, not necessarily detracting from
	the overall significance of the place.

	LOCATIONAL INFORMATION		
LHS No.	449		
Name of item	Residence		
HCWA No.	08061		
ToC Assess No.	2992		
Address	22 Reserve Street CLAREMONT 6010		
Location Desc.	Plan 57240 Lot 100		
Other names			
Place Type	Individual building		
Local Government	Town of Claremont		
Titles			
GIS Details			

	DESCRIPTION
Current use	Residential
Former use	Residential
Constr. Materials	Brick and tile
Architectural style	Federation Bungalow
Theme	1898-1918: Creating a Town
Values	
Statement of	Good example of a 1908 Federation Bungalow. The interior of the place is not of heritage significance.
Significance	Included in the Heritage List for reasons of having been constructed before 1910, meeting the
	requirements of Section 78 Clause 3(a) of LPS3. Classified by the National Trust of Australia (WA),
	meeting the requirements of Section 78 Clause 4 of LPS3.



History	Many residences in the Reserve Street were constructed during a period of rapid growth in the Town. Population and housing grew steadily with 701 households and businesses in 1905, 872 in 1910 and 1,240 in 1915. The largest area containing houses of this period is the area bounded by Mary, Gugeri, Melville and Loch Streets and Stirling Highway. Surviving heritage homes from this period indicate that housing types were mainly Federation Bungalow and Federation Queen Anne with three to five rooms.		
Integrity & Authenticity			
Description	Single-storey painted brick with a hipped cement tile roof with a dominant decorative half-timbered gable detail above a pair of double hung sash windows with a timbered-bracketed awning over. The half front and side return verandah has a break pitch roof and is supported by collared square posts and vertical spaced board valance.		
Condition			
Precinct/Parent Pl.	Heritage Precinct	Reserve Street	
Listing types	Local Heritage Survey	Adopted [DATE]	
	Heritage List	Adopted [DATE]	
	Heritage Council of Western Australia		
	National Trust of Australia (WA)	Classified 8 June 1982	
Date	Start 1908	Finish Circa	

ADDITIONAL INFORMATION				
Archaeology				
Other keywords				
Demolition				
Designer				
Builder/maker				
References	Author	Title		
		Town of Claremont Rate Books		
		Post Office Directories		
Owners		·		

		ADDITIONA	L IMAGE/S		
Caption					
Image year		Image by		Copyright	
[PHOTO]					



RESIDENCE, 24 RESERVE STREET



	SIGNIFICANCE
Significance Level	Considerable Significance: Category 2
Description	Very important to the heritage of the locality. High degree of integrity/authenticity.

LOCATIONAL INFORMATION		
LHS No.	450	
Name of item	Residence	
HCWA No.	08062	
ToC Assess No.	5145	
Address	24 Reserve Street CLAREMONT 6010	
Location Desc.	Plan 31783 Lot 209	
Other names		
Place Type	Individual building	
Local Government	Town of Claremont	
Titles		
GIS Details		

	DESCRIPTION
Current use	Residential
Former use	Residential
Constr. Materials	Brick and metal
Architectural style	Federation Bungalow
Theme	1898-1918: Creating a Town
Values	
Statement of	Fine example of a 1905 Federation Bungalow. The interior of the place is not of heritage significance.
Significance	Included in the Heritage List for reasons of having been constructed before 1910, meeting the requirements of Section 78 Clause 3(a) of LPS3. Classified by the National Trust of Australia (WA), meeting the requirements of Section 78 Clause 4 of LPS3.
History	Many residences in the Reserve Street were constructed during a period of rapid growth in the Town. Population and housing grew steadily with 701 households and businesses in 1905, 872 in 1910 and



	1,240 in 1915. The largest area containing houses of this period is the area bounded by Mary, Gugeri, Melville and Loch Streets and Stirling Highway. Surviving heritage homes from this period indicate that housing types were mainly Federation Bungalow and Federation Queen Anne with three to five rooms.		that			
Integrity & Authenticity						
Description	Single-storey with double storey addition in 1918. Unpainted brick with a hipped corrugated iron roof.			of.		
Condition						
Precinct/Parent Pl.	Heritage Precinct		Reserve S	Street		
Listing types	Local Heritage Survey Adopted [DATE]					
	Heritage List Adopted [DATE]					
	Heritage Council of Western Australi	а	•			
	National Trust of Australia (WA)		Classified	8 June 1982		•
Date	Start 1905		Finish	1918	Circa	V

ADDITIONAL INFORMATION				
Archaeology				
Other keywords				
Demolition				
Designer				
Builder/maker				
References	Author	Title		
		Town of Claremont Rate Books		
		Post Office Directories		
Owners				

	ADDITIONA	L IMAGE/S		
Caption				
Image year	Image by		Copyright	
	[PHO	TO]		



RESIDENCE, 25 RESERVE STREET



	SIGNIFICANCE
Significance Level	Considerable Significance: Category 2
Description	Very important to the heritage of the locality. High degree of integrity/authenticity.

LOCATIONAL INFORMATION		
LHS No.	451	
Name of item	Residence	
HCWA No.	08063	
ToC Assess No.	2994	
Address	25 Reserve Street CLAREMONT 6010	
Location Desc.	Plan 55016 Lot 100	
Other names		
Place Type	Individual building	
Local Government	Town of Claremont	
Titles		
GIS Details		

	DESCRIPTION
Current use	Residential
Former use	Residential
Constr. Materials	Brick and metal
Architectural style	Federation Bungalow
Theme	1898-1918: Creating a Town
Values	
Statement of	Fine example of a 1902 Federation Bungalow. The interior of the place is not of heritage significance.
Significance	Included in the Heritage List for reasons of having been constructed before 1910, meeting the requirements of Section 78 Clause 3(a) of LPS3. Classified by the National Trust of Australia (WA), meeting the requirements of Section 78 Clause 4 of LPS3.
History	Many residences in the Reserve Street were constructed during a period of rapid growth in the Town. Population and housing grew steadily with 701 households and businesses in 1905, 872 in 1910 and



	1,240 in 1915. The largest area containing houses of this period is the area bounded by Mary, Gugeri, Melville and Loch Streets and Stirling Highway. Surviving heritage homes from this period indicate that housing types were mainly Federation Bungalow and Federation Queen Anne with three to five rooms.			e that			
Integrity & Authenticity							
Description	Single-storey painted brick with hipped gambrel Zincalume clad roof with dominant decorative half-timbered gable detail. Gable detail includes decorative fretwork in circular pattern and gale overhangs facetted bay window below. Window comprises three facets each with pair of casement windows with coloured fanlights above forming continuum. Another gable identifies truncated corner of bullnose verandah that wraps front and side, and there is another gable on the outside edge of the truncated verandah at the entry. The tall painted chimney has moulded corbelling. There is a dormer window in the main roof.						
Condition							
Precinct/Parent Pl.	Heritage Precinct			Reserve S	Street		
Listing types	Local Heritage Survey			Adopted [DATE]			
	Heritage List Adopted [DATE]						
	Heritage Council of Western Australia						
	National Trust of Australia (WA) Classified 8 June 1982						
Date	Start 1902			Finish		Circa	

ADDITIONAL INFORMATION			
Archaeology			
Other keywords			
Demolition			
Designer			
Builder/maker			
References	Author	Title	
		Town of Claremont Rate Books	
		Post Office Directories	
Owners			

ADDITIONAL IMAGE/S					
Caption					
Image year		Image by		Copyright	
[PHOTO]					



RESIDENCE, 26 RESERVE STREET



	SIGNIFICANCE
Significance Level	Considerable Significance: Category 2
Description	Very important to the heritage of the locality. High degree of integrity/authenticity.

LOCATIONAL INFORMATION		
LHS No.	452	
Name of item	Residence	
HCWA No.	08064	
ToC Assess No.	2995	
Address	26 Reserve Street CLAREMONT 6010	
Location Desc.	Plan 77525 Lot 101	
Other names		
Place Type	Individual building	
Local Government	Town of Claremont	
Titles		
GIS Details		

	DESCRIPTION
Current use	Residential
Former use	Residential
Constr. Materials	Brick and metal
Architectural style	Federation Bungalow
Theme	1898-1918: Creating a Town
Values	
Statement of	Fine example of a 1907 Federation Bungalow. The interior of the place is not of heritage significance.
Significance	Included in the Heritage List for reasons of having been constructed before 1910, meeting the requirements of Section 78 Clause 3(a) of LPS3. Classified by the National Trust of Australia (WA), meeting the requirements of Section 78 Clause 4 of LPS3.
History	Many residences in the Reserve Street were constructed during a period of rapid growth in the Town. Population and housing grew steadily with 701 households and businesses in 1905, 872 in 1910 and



	1,240 in 1915. The largest area containing houses of this period is the area bounded by Mary, Gugeri, Melville and Loch Streets and Stirling Highway. Surviving heritage homes from this period indicate that housing types were mainly Federation Bungalow and Federation Queen Anne with three to five rooms.		
Integrity & Authenticity			
Description	Single-storey tuckpointed brick with rendered banding and hipped Colorbond roof with decorative half-timbered gables to front and side, terminating the break pitch verandah running between. Three-part frontage evidences set of three double hung sash windows on gable wall, with timber bracketed concave roofed awning over, French doors, and on furthest recessed, front door with side lights and fanlight. Verandah has curved brackets and turned timber posts. Tall painted chimney has moulded corbelling.		
Condition			
Precinct/Parent Pl.	Heritage Precinct	Reserve Street	
Listing types	Local Heritage Survey	Adopted [DATE]	
	Heritage List	Adopted [DATE]	
	Heritage Council of Western Australia		
	National Trust of Australia (WA) Classified 8 June 1982		
Date	Start 1907	Finish Circa	

ADDITIONAL INFORMATION			
Archaeology			
Other keywords			
Demolition			
Designer			
Builder/maker			
References	Author	Title	
		Town of Claremont Rate Books	
		Post Office Directories	
Owners			

		ADDITIONA	L IMAGE/S		1
Caption					
Image year		Image by		Copyright	
[PHOTO]					



RESIDENCE, 27 RESERVE STREET



SIGNIFICANCE		
Significance Level	Moderate Significance: Category 3	
Description	Contributes to the heritage of the locality. Lower integrity/authenticity, not necessarily detracting from	
	the overall significance of the place.	

LOCATIONAL INFORMATION		
LHS No.	453	
Name of item	Residence	
HCWA No.	08065	
ToC Assess No.	2996	
Address	27 Reserve Street CLAREMONT 6010	
Location Desc.	Plan 22094 Lot 2	
Other names		
Place Type	Individual building	
Local Government	Town of Claremont	
Titles		
GIS Details		

	DESCRIPTION
Current use	Residential
Former use	Residential
Constr. Materials	Brick and metal
Architectural style	Interwar California Bungalow
Theme	1919-39: Interwar boom and bust
Values	
Statement of	Good representative example of an Interwar California Bungalow residence. The interior of the place is
Significance	not of heritage significance.
	Included in the Heritage List for reasons of contributing to the townscape, meeting the requirements of
	Section 78 Clause 3(c) of LPS3. Classified by the National Trust of Australia (WA), meeting the requirements of Section 78 Clause 4 of LPS3.



History	Many residences in the Reserve Street were constructed during a period of rapid growth in the Town. Population and housing grew steadily with 701 households and businesses in 1905, 872 in 1910 and 1,240 in 1915. The largest area containing houses of this period is the area bounded by Mary, Gugeri, Melville and Loch Streets and Stirling Highway. Surviving heritage homes from this period indicate that housing types were mainly Federation Bungalow and Federation Queen Anne with three to five rooms.						
Integrity & Authenticity							
Description	Single-storey rendered masonry and iron gable roofed house with asymmetrical façade. Front room and verandah under large main gabled roof. Verandah to two sides supported by pairs of square timber posts on rendered masonry half pillars. Timber valance to verandah. Large two storey addition to rear c.1995, and 1992 single carport to front, however original form is readable. Tiled roof replaced with Zincalume since 1995.						
Condition							
Precinct/Parent Pl.	Heritage Precinct						
Listing types	Local Heritage Survey			Adopted [DATE]		
	Heritage List Adopt			Adopted [DATE]		
	Heritage Council of Western Australia						
	National Trust of Australia (WA)						
Date	Start	Start 1928 Finish Circa		Circa			

	ADDITIONAL INFORMATION			
Archaeology				
Other keywords				
Demolition				
Designer				
Builder/maker				
References	Author	Title		
		Town of Claremont Rate Books		
		Post Office Directories		
Owners	Alice Beatrice Linda Yole Original Owner			

ADDITIONAL IMAGE/S				
Caption				
Image year	Image by		Copyright	
[PHOTO]				



RESIDENCE, 28 RESERVE STREET



	SIGNIFICANCE
Significance Level	Considerable Significance: Category 2
Description	Very important to the heritage of the locality. High degree of integrity/authenticity.

LOCATIONAL INFORMATION		
LHS No.	454	
Name of item	Residence	
HCWA No.	08066	
ToC Assess No.	2997	
Address	28 Reserve Street CLAREMONT 6010	
Location Desc.	Plan 77524 Lot 102	
Other names		
Place Type	Individual building	
Local Government	Town of Claremont	
Titles		
GIS Details		

	DESCRIPTION
Current use	Residential
Former use	Residential
Constr. Materials	Brick and metal
Architectural style	Federation Bungalow
Theme	1898-1918: Creating a Town
Values	
Statement of	Fine example of a 1904 Federation Bungalow. The interior of the place is not of heritage significance.
Significance	Included in the Heritage List for reasons of having been constructed before 1910, meeting the requirements of Section 78 Clause 3(a) of LPS3. Classified by the National Trust of Australia (WA), meeting the requirements of Section 78 Clause 4 of LPS3.
History	Many residences in the Reserve Street were constructed during a period of rapid growth in the Town. Population and housing grew steadily with 701 households and businesses in 1905, 872 in 1910 and



	1,240 in 1915. The largest area containing houses of this period is the area bounded by Mary, Gugeri, Melville and Loch Streets and Stirling Highway. Surviving heritage homes from this period indicate that housing types were mainly Federation Bungalow and Federation Queen Anne with three to five rooms.		
Integrity & Authenticity			
Description	Single-storey painted brick with rendered banding, on a face limestone foundation. The roof is hipped and clad with Zincalume sheeting. There is a dominant decorative front gable detail that includes decorative fretwork stylised diamond shapes that are replicated in fretwork across the verandah valance and brackets, with turned timber posts. The verandah is a separate hipped skillion across the entire frontage (including in front of the gable) and returns down both sides, although one side has the entry recessed back in line with a castellan element. The tall painted chimney has moulded corbelling.		
Condition			
Precinct/Parent Pl.	Heritage Precinct	Reserve Street	
Listing types	Local Heritage Survey	Adopted [DATE]	
	Heritage List	Adopted [DATE]	
	Heritage Council of Western Australia		
	National Trust of Australia (WA) Classified 8 June 1982		_
Date	Start 1905	Finish	Circa 🔲

ADDITIONAL INFORMATION			
Archaeology			
Other keywords			
Demolition			
Designer			
Builder/maker			
References	Author	Title	
		Town of Claremont Rate Books	
		Post Office Directories	
Owners			

		ADDITIONA	L IMAGE/S		1
Caption					
Image year		Image by		Copyright	
[PHOTO]					



RESIDENCE, 29 RESERVE STREET



	SIGNIFICANCE
Significance Level	Considerable Significance: Category 2
Description	Very important to the heritage of the locality. High degree of integrity/authenticity.

LOCATIONAL INFORMATION		
LHS No.	455	
Name of item	Residence	
HCWA No.	08067	
ToC Assess No.	2998	
Address	29 Reserve Street CLAREMONT 6010	
Location Desc.	Plan 1234 Lot 50	
Other names		
Place Type	Individual building	
Local Government	Town of Claremont	
Titles		
GIS Details		

	DESCRIPTION
Current use	Residential
Former use	Residential
Constr. Materials	Brick and metal
Architectural style	Federation Bungalow
Theme	1898-1918: Creating a Town
Values	
Statement of	Fine example of a 1904 Federation Bungalow. The interior of the place is not of heritage significance.
Significance	Included in the Heritage List for reasons of having been constructed before 1910, meeting the requirements of Section 78 Clause 3(a) of LPS3. Classified by the National Trust of Australia (WA), meeting the requirements of Section 78 Clause 4 of LPS3.
History	Many residences in the Reserve Street were constructed during a period of rapid growth in the Town. Population and housing grew steadily with 701 households and businesses in 1905, 872 in 1910 and



	1,240 in 1915. The largest area containing houses of this period is the area bounded by Mary, Gugeri, Melville and Loch Streets and Stirling Highway. Surviving heritage homes from this period indicate that housing types were mainly Federation Bungalow and Federation Queen Anne with three to five rooms.			e that		
Integrity & Authenticity						
Description	central front door flanked by double h	Single-storey painted brick with a simple hipped Zincalume clad roof. The symmetrical frontage has a central front door flanked by double hung sash windows. A bullnose verandah runs across the front. The valance is spaced turned timbers with decorative brackets and turned timber posts. Tall face brick chimney with rendered corbelling.			ont.	
Condition						
Precinct/Parent Pl.	Heritage Precinct		Reserve S	treet		
Listing types	Local Heritage Survey		Adopted [DATE]			
	Heritage List		Adopted [DATE]			
	Heritage Council of Western Australia					
	National Trust of Australia (WA) Classified 8 June 1982		8 June 1982			
Date	Start 1904		Finish		Circa	

ADDITIONAL INFORMATION			
Archaeology			
Other keywords			
Demolition			
Designer			
Builder/maker			
References	Author	Title	
		Town of Claremont Rate Books	
		Post Office Directories	
Owners			

ADDITIONAL IMAGE/S					
Caption					
Image year	Image by Copyright				
[PHOTO]					



RESIDENCE, 30 RESERVE STREET



	SIGNIFICANCE
Significance Level	Moderate Significance: Category 3
Description	Contributes to the heritage of the locality. Lower integrity/authenticity, not necessarily detracting from
	the overall significance of the place.

LOCATIONAL INFORMATION		
LHS No.	456	
Name of item	Residence	
HCWA No.	08068	
ToC Assess No.	2999	
Address	30 Reserve Street CLAREMONT 6010	
Location Desc.	Plan 31784 Lot 213	
Other names		
Place Type	Individual building	
Local Government	Town of Claremont	
Titles		
GIS Details		

	DESCRIPTION
Current use	Residential
Former use	Residential
Constr. Materials	Brick and metal
Architectural style	Federation Bungalow
Theme	1898-1918: Creating a Town
Values	
Statement of	Good example of a 1913 Federation Bungalow. The interior of the place is not of heritage significance.
Significance	Included in the Heritage List for reasons of contributing to the townscape, meeting the requirements of
	Section 78 Clause 3(c) of LPS3, and classified by the National Trust of Australia (WA), meeting the
	requirements of Section 78 Clause 4 of LPS3.



History	Many residences in the Reserve Street were constructed during a period of rapid growth in the Town. Population and housing grew steadily with 701 households and businesses in 1905, 872 in 1910 and 1,240 in 1915. The largest area containing houses of this period is the area bounded by Mary, Gugeri, Melville and Loch Streets and Stirling Highway. Surviving heritage homes from this period indicate that housing types were mainly Federation Bungalow and Federation Queen Anne with three to five rooms.			and igeri, e that			
Integrity & Authenticity							
Description	gable detail. A bulln spaced vertical timb	Single-storey painted brick with a hipped Zincalume clad roof with a dominant half-timbered shadow gable detail. A bullnose verandah runs across the front beyond the gable wall on both sides. It has a spaced vertical timber valance and turned timber posts. There is an expansive double storey addition at the rear, and a triple carport with symmetrical hipped roof and valance and post details as to the residence.					
Condition							
Precinct/Parent Pl.	Heritage Precinct			Reserve Street			
Listing types	Local Heritage Survey			Adopted [DATE]			
	Heritage List A		Adopted [DATE]				
	Heritage Council of Western Australia						
	National Trust of Australia (WA)			Classified 8 June 1982			
Date	Start	1913		Finish		Circa	

	ADDITIONAL INFORMATION			
Archaeology				
Other keywords				
Demolition				
Designer				
Builder/maker				
References	Author	Title		
		Town of Claremont Rate Books		
		Post Office Directories		
Owners				

ADDITIONAL IMAGE/S				
Caption				
Image year	Image by		Copyright	
[PHOTO]				



RESIDENCE, 31 RESERVE STREET



SIGNIFICANCE		
Significance Level	Moderate Significance: Category 3	
Description	Contributes to the heritage of the locality. Lower integrity/authenticity, not necessarily detracting from	
	the overall significance of the place.	

	LOCATIONAL INFORMATION		
LHS No.	457		
Name of item	Residence		
HCWA No.	08069		
ToC Assess No.	3000		
Address	31 Reserve Street CLAREMONT 6010		
Location Desc.	Plan 1234 Lot 51		
Other names			
Place Type	Individual building		
Local Government	Town of Claremont		
Titles			
GIS Details			

	DESCRIPTION
Current use	Residential
Former use	Residential
Constr. Materials	Brick and metal
Architectural style	Federation Bungalow
Theme	1898-1918: Creating a Town
Values	
Statement of	Good example of a 1910 Federation Bungalow. The interior of the place is not of heritage significance.
Significance	Included in the Heritage List for reasons of contributing to the townscape, meeting the requirements of
	Section 78 Clause 3(c) of LPS3, and classified by the National Trust of Australia (WA), meeting the
	requirements of Section 78 Clause 4 of LPS3.



History	Many residences in the Reserve Street were constructed during a period of rapid growth in the Town. Population and housing grew steadily with 701 households and businesses in 1905, 872 in 1910 and 1,240 in 1915. The largest area containing houses of this period is the area bounded by Mary, Gugeri, Melville and Loch Streets and Stirling Highway. Surviving heritage homes from this period indicate that housing types were mainly Federation Bungalow and Federation Queen Anne with three to five rooms.					
Integrity & Authenticity						
Description	Single-storey painted brick with a hipped Zincalume clad roof. The dominant half-timbered gable has a set of two double hung windows with a timbered bracketed curved awning over. A bullnose verandah runs across the front extends to form a carport on the side. The valance is spaced vertical timbers with lace brackets and turned timber posts. There is an expansive double storey addition at the rear.					
Condition			•	•		
Precinct/Parent Pl.	Heritage Precinct		Reserve S	treet		
Listing types	Local Heritage Survey		Adopted [[DATE]		
	Heritage List		Adopted [DATE]			
	Heritage Council of Western Australia					
	National Trust of Australia (WA) Classified 8 June 1982					
Date	Start 1910		Finish		Circa	

ADDITIONAL INFORMATION				
Archaeology				
Other keywords				
Demolition				
Designer				
Builder/maker				
References	Author	Title		
		Town of Claremont Rate Books		
		Post Office Directories		
Owners				

ADDITIONAL IMAGE/S					
Caption					
Image year		Image by		Copyright	
[PHOTO]					



RESIDENCE, 32 RESERVE STREET



	SIGNIFICANCE
Significance Level	Moderate Significance: Category 3
Description	Contributes to the heritage of the locality. Lower integrity/authenticity, not necessarily detracting from
	the overall significance of the place.

LOCATIONAL INFORMATION		
LHS No.	458	
Name of item	Residence	
HCWA No.	08070	
ToC Assess No.	3001	
Address	32 Reserve Street CLAREMONT 6010	
Location Desc.	Plan 31784 Lot 216	
Other names		
Place Type	Individual building	
Local Government	Town of Claremont	
Titles		
GIS Details		

DESCRIPTION		
Current use	Residential	
Former use	Residential	
Constr. Materials	Brick and metal	
Architectural style	Federation Bungalow	
Theme	1898-1918: Creating a Town	
Values		
Statement of	Good example of a 1912 Federation Bungalow. The interior of the place is not of heritage significance.	
Significance	Included in the Heritage List for reasons of contributing to the townscape, meeting the requirements of	
	Section 78 Clause 3(c) of LPS3, and classified by the National Trust of Australia (WA), meeting the	
	requirements of Section 78 Clause 4 of LPS3.	



History	Many residences in the Reserve Street were constructed during a period of rapid growth in the Town. Population and housing grew steadily with 701 households and businesses in 1905, 872 in 1910 and 1,240 in 1915. The largest area containing houses of this period is the area bounded by Mary, Gugeri, Melville and Loch Streets and Stirling Highway. Surviving heritage homes from this period indicate that housing types were mainly Federation Bungalow and Federation Queen Anne with three to five rooms.		
Integrity & Authenticity			
Description	Single-storey tuckpointed brick with rendered banding. The hipped Zincalume clad roof has a dominant gable detailed with a half circle horizontal vent. A bullnose verandah runs across the front beyond the gable wall on both sides to adjoining a gable on one side. Tall face brick chimneys have deep stucco panels.		
Condition			
Precinct/Parent Pl.	Heritage Precinct	Reserve Street	
Listing types	Local Heritage Survey	Adopted [DATE]	
	Heritage List	Adopted [DATE]	
	Heritage Council of Western Australia		
	National Trust of Australia (WA) Classified 8 June 1982		
Date	Start 1912	Finish Circa 🔽	

ADDITIONAL INFORMATION			
Archaeology			
Other keywords			
Demolition			
Designer			
Builder/maker			
References	Author	Title	
		Town of Claremont Rate Books	
		Post Office Directories	
Owners			

ADDITIONAL IMAGE/S					
Caption					
Image year		Image by		Copyright	
[PHOTO]					



RESIDENCE, 33 RESERVE STREET



SIGNIFICANCE		
Significance Level	Considerable Significance: Category 2	
Description	Very important to the heritage of the locality. High degree of integrity/authenticity.	

LOCATIONAL INFORMATION		
LHS No.	459	
Name of item	Residence	
HCWA No.	08071	
ToC Assess No.	3002	
Address	33 Reserve Street CLAREMONT 6010	
Location Desc.	Plan 1234 Lot 52	
Other names		
Place Type	Individual building	
Local Government	Town of Claremont	
Titles		
GIS Details		

	DESCRIPTION
Current use	Residential
Former use	Residential
Constr. Materials	Brick and metal
Architectural style	Federation Bungalow
Theme	1898-1918: Creating a Town
Values	
Statement of	Fine example of a 1905 Federation Bungalow. The interior of the place is not of heritage significance.
Significance	Included in the Heritage List for reasons of having been constructed before 1910, meeting the requirements of Section 78 Clause 3(a) of LPS3. Classified by the National Trust of Australia (WA), meeting the requirements of Section 78 Clause 4 of LPS3.
History	Many residences in the Reserve Street were constructed during a period of rapid growth in the Town. Population and housing grew steadily with 701 households and businesses in 1905, 872 in 1910 and



	1,240 in 1915. The largest area containing houses of this period is the area bounded by Mary, Gugeri, Melville and Loch Streets and Stirling Highway. Surviving heritage homes from this period indicate that housing types were mainly Federation Bungalow and Federation Queen Anne with three to five rooms.					
Integrity & Authenticity						
Description	Single-storey tuckpointed brick with rendered banding. The hipped Colorbond clad roof has a dominant half-timbered on roughcast gable detail. A hipped skillion verandah wraps the gable wall and the return side of the frontage, extending beyond the gable wall to encompass the entry where a set of concrete steps identify the entry. The verandah is detailed with spaced turned verticals and has decorative brackets and turned timber posts.					
Condition						
Precinct/Parent Pl.	Heritage Precinct		Reserve Street			
Listing types	Local Heritage Survey		Adopted [DATE]			
	Heritage List		Adopted [DATE]			
	Heritage Council of Western Australia					
	National Trust of Australia (WA)		Classified	8 June 1982		
Date	Start 1905		Finish		Circa	

	ADDITIONAL INFORMATION			
Archaeology				
Other keywords				
Demolition				
Designer				
Builder/maker				
References	Author	Title		
		Town of Claremont Rate Books		
		Post Office Directories		
Owners				

		ADDITIONA	L IMAGE/S		
Caption					
Image year		Image by		Copyright	
[PHOTO]					



RESIDENCE, 36 RESERVE STREET



	SIGNIFICANCE
Significance Level	Moderate Significance: Category 3
Description	Contributes to the heritage of the locality. Lower integrity/authenticity, not necessarily detracting from
	the overall significance of the place.

LOCATIONAL INFORMATION		
LHS No.	460	
Name of item	Residence	
HCWA No.	08072	
ToC Assess No.	3006	
Address	36 Reserve Street CLAREMONT 6010	
Location Desc.	Plan 31784 Lot 219	
Other names		
Place Type	Individual building	
Local Government	Town of Claremont	
Titles		
GIS Details		

	DESCRIPTION
Current use	Residential
Former use	Residential
Constr. Materials	Brick and metal
Architectural style	Federation Bungalow
Theme	1898-1918: Creating a Town
Values	
Statement of	Good example of a 1912 Federation Bungalow. The interior of the place is not of heritage significance.
Significance	Included in the Heritage List for reasons of contributing to the townscape, meeting the requirements of
	Section 78 Clause 3(c) of LPS3, and classified by the National Trust of Australia (WA), meeting the
	requirements of Section 78 Clause 4 of LPS3.



History	Many residences in the Reserve Street were constructed during a period of rapid growth in the Town. Population and housing grew steadily with 701 households and businesses in 1905, 872 in 1910 and 1,240 in 1915. The largest area containing houses of this period is the area bounded by Mary, Gugeri, Melville and Loch Streets and Stirling Highway. Surviving heritage homes from this period indicate that housing types were mainly Federation Bungalow and Federation Queen Anne with three to five rooms.					
Integrity & Authenticity						
Description	Single-storey with a simple hipped Zincalume clad roof that has a gable over the protruding front room and a separate bullnose verandah.		room			
Condition						
Precinct/Parent Pl.	Heritage Precinct Reserve Street					
Listing types	Local Heritage Survey		Adopted [DATE]			
	Heritage List		Adopted [DATE]			
	Heritage Council of Western Australia		-	-		
	National Trust of Australia (WA) Classified 8		8 June 1982			
Date	Start 1912		Finish		Circa	$\overline{\mathbf{Q}}$

	ADDITIONAL INFORMATION			
Archaeology				
Other keywords				
Demolition				
Designer				
Builder/maker				
References	Author	Title		
		Town of Claremont Rate Books		
		Post Office Directories		
Owners				

	ADDITIONA	L IMAGE/S	
Caption			
Image year	Image by	Copyright	
[PHOTO]			



RESIDENCE, 37 RESERVE STREET



	SIGNIFICANCE
Significance Level	Considerable Significance: Category 2
Description	Very important to the heritage of the locality. High degree of integrity/authenticity.

LOCATIONAL INFORMATION		
LHS No.	461	
Name of item	Residence	
HCWA No.	08073	
ToC Assess No.	3006	
Address	37 Reserve Street CLAREMONT 6010	
Location Desc.	Plan 1234 Lot 54	
Other names		
Place Type	Individual building	
Local Government	Town of Claremont	
Titles		
GIS Details		

	DESCRIPTION
Current use	Residential
Former use	Residential
Constr. Materials	Brick and metal
Architectural style	Federation Bungalow
Theme	1898-1918: Creating a Town
Values	
Statement of	Fine example of a 1904 Federation Bungalow. The interior of the place is not of heritage significance.
Significance	Included in the Heritage List for reasons of having been constructed before 1910, meeting the requirements of Section 78 Clause 3(a) of LPS3. Classified by the National Trust of Australia (WA), meeting the requirements of Section 78 Clause 4 of LPS3.
History	Many residences in the Reserve Street were constructed during a period of rapid growth in the Town. Population and housing grew steadily with 701 households and businesses in 1905, 872 in 1910 and



	1,240 in 1915. The largest area containing houses of this period is the area bounded by Mary, Gugeri, Melville and Loch Streets and Stirling Highway. Surviving heritage homes from this period indicate that housing types were mainly Federation Bungalow and Federation Queen Anne with three to five rooms.			e that		
Integrity & Authenticity						
Description	central front door flanked by pairs of extends to form a carport on the side	Single-storey painted brick with a simple hipped Zincalume clad roof. The symmetrical frontage has a central front door flanked by pairs of French doors. A bullnose verandah runs across the front and extends to form a carport on the side. The valance is spaced vertical timber with decorative brackets and turned timber posts. There is an expansive double storey addition at the rear.			d	
Condition						
Precinct/Parent Pl.	Heritage Precinct	Heritage Precinct Reserve Street				
Listing types	Local Heritage Survey		Adopted [DATE]			
	Heritage List		Adopted [DATE]			
	Heritage Council of Western Australia					
	National Trust of Australia (WA) Classified 8 June 1982					
Date	Start 1904		Finish		Circa	

ADDITIONAL INFORMATION				
Archaeology				
Other keywords				
Demolition				
Designer				
Builder/maker				
References	Author	Title		
		Town of Claremont Rate Books		
		Post Office Directories		
Owners				

		ADDITIONA	L IMAGE/S		
Caption					
Image year		Image by		Copyright	
[PHOTO]					



RESIDENCE, 41 RESERVE STREET



	SIGNIFICANCE
Significance Level	Considerable Significance: Category 2
Description	Very important to the heritage of the locality. High degree of integrity/authenticity.

LOCATIONAL INFORMATION		
LHS No.	462	
Name of item	Residence	
HCWA No.	08074	
ToC Assess No.	3009	
Address	41 Reserve Street CLAREMONT 6010	
Location Desc.	Plan 1234 Lot 56	
Other names		
Place Type	Individual building	
Local Government	Town of Claremont	
Titles		
GIS Details		

	DESCRIPTION
Current use	Residential
Former use	Residential
Constr. Materials	Brick and metal
Architectural style	Federation Bungalow
Theme	1898-1918: Creating a Town
Values	
Statement of	Fine example of a 1905 Federation Bungalow. The interior of the place is not of heritage significance.
Significance	Included in the Heritage List for reasons of having been constructed before 1910, meeting the requirements of Section 78 Clause 3(a) of LPS3. Classified by the National Trust of Australia (WA), meeting the requirements of Section 78 Clause 4 of LPS3.
History	Many residences in the Reserve Street were constructed during a period of rapid growth in the Town. Population and housing grew steadily with 701 households and businesses in 1905, 872 in 1910 and



	1,240 in 1915. The largest area containing houses of this period is the area bounded by Mary, Gugeri, Melville and Loch Streets and Stirling Highway. Surviving heritage homes from this period indicate that housing types were mainly Federation Bungalow and Federation Queen Anne with three to five rooms.			that		
Integrity & Authenticity						
Description	Single-storey tuckpointed brick with rendered banding, on a face limestone foundation. The hipped Zincalume (long profile) clad roof has a dominant half-timbered gable with a set of three casement windows below a bracketed awning. The separate skillion verandah is detailed with spaced vertical timber valance. The tall face brick chimney has a deep moulded corbel and clay pots. There is a carport addition on the side.					
Condition						
Precinct/Parent Pl.	Heritage Precinct		Reserve Street			
Listing types	Local Heritage Survey		Adopted [DATE]			
	Heritage List		Adopted [DATE]			
	Heritage Council of Western Australia					
	National Trust of Australia (WA) Classified 8 June 1982			•		
Date	Start 1905		Finish		Circa	

	ADDITIONAL INFORMATION				
Archaeology					
Other keywords					
Demolition					
Designer					
Builder/maker					
References	Author	Title			
		Town of Claremont Rate Books			
		Post Office Directories			
Owners					

		ADDITIONA	L IMAGE/S		
Caption					
Image year		Image by		Copyright	
[PHOTO]					



RESIDENCE, 1 SMITH STREET



	SIGNIFICANCE
Significance Level	Considerable Significance: Category 2
Description	Very important to the heritage of the locality. High degree of integrity/authenticity.

LOCATIONAL INFORMATION		
LHS No.	550	
Name of item	Residence	
HCWA No.	08333	
ToC Assess No.	3552	
Address	1 Smith Street CLAREMONT 6010	
Location Desc.	Plan 1037 Lot 1	
Other names		
Place Type	Individual building	
Local Government	Town of Claremont	
Titles		
GIS Details		

	DESCRIPTION
Current use	Residential
Former use	Residential
Constr. Materials	Timber and metal
Architectural style	Federation Bungalow
Theme	1898-1918: Creating a Town
Values	
Statement of	Fine example of a Federation Bungalow, contributing to the streetscape. The interior of the building is
Significance	not of cultural heritage significance.
	Included in the Heritage List for reasons of having been constructed before 1910, meeting the requirements of Section 78 Clause 3(a) of LPS3.
111 4	requirements of Section 76 Clause 3(a) of LF53.
History	



Integrity & Authenticity							
Description	Single-storey timber cottage with a hipped corrugated iron roof with a separate hipped skillion verandah roof supported by square timber posts, decorative brackets and a spaced vertical timber valance. The weatherboards are painted and windows have been replaced with aluminium-framed sliding windows. Demonstrates Victorian Georgian style transitioning to simple Federation Bungalow.			ł			
Condition							
Precinct/Parent Pl.	Heritage Precinct						
Listing types	Local Heritage Survey Adopted [DATE]						
	Heritage List			Adopted [DATE]		
	Heritage Council of Western Australia		l		-		
	National Trust of Australia (WA)						
Date	Start	1902			Circa	$\overline{\mathbf{V}}$	

	ADDITIONAL INFORMATION				
Archaeology					
Other keywords					
Demolition					
Designer					
Builder/maker					
References	Author	Title			
		Town of Claremont Rate Books			
		Post Office Directories			
Owners					

ADDITIONAL IMAGE/S				
Caption				
Image year	Image by		Copyright	
[PHOTO]				



RESIDENCE, 3 SMITH STREET



	SIGNIFICANCE
Significance Level	Considerable Significance: Category 2
Description	Very important to the heritage of the locality. High degree of integrity/authenticity.

	LOCATIONAL INFORMATION		
LHS No.	551		
Name of item	Residence		
HCWA No.	08334		
ToC Assess No.	3553		
Address	3 Smith Street CLAREMONT 6010		
Location Desc.	Plan 1037 Lot 2		
Other names			
Place Type	Individual building		
Local Government	Town of Claremont		
Titles			
GIS Details			

	DESCRIPTION
Current use	Residential
Former use	Residential
Constr. Materials	Timber and metal
Architectural style	Victorian Georgian
Theme	1875-1897: Gentry Village
Values	
Statement of	Fine example of Victorian Georgian architecture, contributing to the streetscape. The interior of the
Significance	building is not of cultural heritage significance.
	Included in the Heritage List for reasons of having been constructed before 1910, meeting the
	requirements of Section 78 Clause 3(a) of LPS3.
History	



Integrity & Authenticity							
Description	Single-storey, symmetrical timber cottage with a hipped Zincalume clad roof, simple chimney, and a separate skillion verandah roof supported by square timber posts. The weatherboards are painted and original double hung sash windows remain in situ.						
Condition							
Precinct/Parent Pl.	Heritage Precinct						
Listing types	Local Heritage Survey			Adopted [[DATE]		
	Heritage List			Adopted [[DATE]		
	Heritage Council of Western Australia				-		
	National Trust of Austr	alia (WA)					
Date	Start 1	896	<u> </u>	Finish		Circa	

	ADDITIONAL INFORMATION				
Archaeology					
Other keywords					
Demolition					
Designer					
Builder/maker					
References	Author	Title			
		Town of Claremont Rate Books			
		Post Office Directories			
Owners					

ADDITIONAL IMAGE/S					
Caption					
Image year		Image by		Copyright	
[PHOTO]					



RESIDENCE, 5 SMITH STREET



	SIGNIFICANCE
Significance Level	Considerable Significance: Category 2
Description	Very important to the heritage of the locality. High degree of integrity/authenticity.

	LOCATIONAL INFORMATION
LHS No.	552
Name of item	Residence
HCWA No.	08335
ToC Assess No.	3555
Address	5 Smith Street CLAREMONT 6010
Location Desc.	Plan 1037 Lot 3
Other names	
Place Type	Individual building
Local Government	Town of Claremont
Titles	
GIS Details	

	DESCRIPTION
Current use	Residential
Former use	Residential
Constr. Materials	Brick and metal
Architectural style	Victorian Georgian
Theme	1898-1918: Creating a Town
Values	
Statement of	Fine example of Victorian Georgian architecture, contributing to the streetscape. The interior of the
Significance	building is not of cultural heritage significance.
	Included in the Heritage List for reasons of having been constructed before 1910, meeting the
	requirements of Section 78 Clause 3(a) of LPS3.
History	



Integrity & Authenticity							
Description	Single-storey brick cottage that has been painted on the front wall, with a hipped Colorbond clad roof with a separate bullnose verandah roof supported by square timber posts and curved brackets. Chimneys with stucco corbels The original double hung sash windows remain in situ.			oof			
Condition							
Precinct/Parent Pl.	Heritage Precinct						
Listing types	Local Heritage Surve	Э	Ade	opted [[DATE]		
	Heritage List Adopted [DATE]						
	Heritage Council of Western Australia						
	National Trust of Aus	stralia (WA)					
Date	Start	1902	F	inish		Circa	$\overline{\mathbf{A}}$

	ADDITIO	ONAL INFORMATION
Archaeology		
Other keywords		
Demolition		
Designer		
Builder/maker		
References	Author	Title
		Town of Claremont Rate Books
		Post Office Directories
Owners		

	ADDITIONA	L IMAGE/S		
Caption				
Image year	Image by		Copyright	
	[PHO	TO]		



RESIDENCE, 7 SMITH STREET



	SIGNIFICANCE
Significance Level	Considerable Significance: Category 2
Description	Very important to the heritage of the locality. High degree of integrity/authenticity.

	LOCATIONAL INFORMATION		
LHS No.	553		
Name of item	Residence		
HCWA No.	08336		
ToC Assess No.	3557		
Address	7 Smith Street CLAREMONT 6010		
Location Desc.	Plan 1037 Lot 4		
Other names			
Place Type	Individual building		
Local Government	Town of Claremont		
Titles			
GIS Details			

	DESCRIPTION
Current use	Residential
Former use	Residential
Constr. Materials	Brick and metal
Architectural style	Federation Bungalow
Theme	1898-1918: Creating a Town
Values	
Statement of	Fine example of a Federation Bungalow, contributing to the streetscape. The interior of the building is
Significance	not of cultural heritage significance.
	Included in the Heritage List for reasons of having been constructed before 1910, meeting the requirements of Section 78 Clause 3(a) of LPS3.
History	



Integrity & Authenticity					
Description	Single-storey painted brick with a Zincalume roof. The hipped roof with front gable feature also has a separate skillion verandah. The original double hung sash windows remain in situ.			3 a	
Condition					
Precinct/Parent Pl.	Heritage Precinct				
Listing types	Local Heritage Survey	Adopted [DATE]		
	Heritage List	Adopted [Adopted [DATE]		
	Heritage Council of Western Australia				
	National Trust of Australia (WA)				
Date	Start 1903	Finish		Circa	

	ADDITIONAL INFORMATION		
Archaeology			
Other keywords			
Demolition			
Designer			
Builder/maker			
References	Author	Title	
		Town of Claremont Rate Books	
		Post Office Directories	
Owners			

	ADDITIO	NAL IMAGE/S		
Caption				
Image year	Image by		Copyright	
	[РНОТО]	_	



RESIDENCE, 12 SMITH STREET



	SIGNIFICANCE
Significance Level	Moderate Significance: Category 3
Description	Contributes to the heritage of the locality. Lower integrity/authenticity, not necessarily detracting from the overall significance of the place.

LOCATIONAL INFORMATION		
LHS No.	554	
Name of item	Residence	
HCWA No.	08337	
ToC Assess No.	3562	
Address	12 Smith Street CLAREMONT 6010	
Location Desc.	Plan 1037 Lot 23	
Other names		
Place Type	Individual building	
Local Government	Town of Claremont	
Titles		
GIS Details		

	DESCRIPTION
Current use	Residential
Former use	Residential
Constr. Materials	Brick and tile
Architectural style	Interwar California Bungalow
Theme	1919-39: Interwar boom and bust
Values	
Statement of Significance	Single-storey brick and tile house dating from 1939. The place has aesthetic value for its contribution to the streetscape and the surrounding area. The place is a good example of the Interwar California Bungalow style of architecture. The interior of the building is not of cultural heritage significance. Included in the Heritage List for reasons of contributing to the townscape, meeting the requirements of Section 78 Clause 3(c) of LPS3.
History	Constructed 1939 for William Hicks. 1992: Additions



Integrity & Authenticity						
Description	Interwar California Bungalow painted brick and terracotta tile house. Casement windows have fixed pane leadlight top lights. Tall, rendered chimney. Exposed rafters to eaves. Main entry has double glazed doors. Carport addition to front of set back and picket fence to boundary.					
Condition						
Precinct/Parent Pl.	Heritage Precinct					
Listing types	Local Heritage Survey Adopted [DATE]					
	Heritage List Adopted [DATE]					
	Heritage Council of Western Australia					
	National Trust of Aus	tralia (WA)				
Date	Start	1939	Fin	sh	Circa	

	ADDITIONAL INFORMATION			
Archaeology				
Other keywords				
Demolition				
Designer				
Builder/maker				
References	Author	Title		
		Town of Claremont Rate Books		
		Post Office Directories		
Owners				

ADDITIONAL IMAGE/S				
Caption				
Image year		Image by	Copyright	
[PHOTO]				



RESIDENCE, 13 SMITH STREET



	SIGNIFICANCE
Significance Level	Considerable Significance: Category 2
Description	Very important to the heritage of the locality. High degree of integrity/authenticity.

LOCATIONAL INFORMATION		
LHS No.	555	
Name of item	Residence	
HCWA No.	08338	
ToC Assess No.	3565	
Address	13 Smith Street CLAREMONT 6010	
Location Desc.	Plan 1037 Lot 7	
Other names		
Place Type	Individual building	
Local Government	Town of Claremont	
Titles		
GIS Details		

	DESCRIPTION
Current use	Residential
Former use	Residential
Constr. Materials	Timber and metal
Architectural style	Victorian Georgian
Theme	1898-1918: Creating a Town
Values	
Statement of	Fine example of Victorian Georgian architecture, contributing to the streetscape. The interior of the
Significance	building is not of cultural heritage significance.
	Included in the Heritage List for reasons of having been constructed before 1910, meeting the
	requirements of Section 78 Clause 3(a) of LPS3.
History	



Integrity & Authenticity					
Description	The single-storey timber framed residence is clad with painted weatherboards. The simple roof is hipped. The separate hipped skillion verandah extends across the frontage supported by square timber posts and decorative brackets and spaced vertical timber balustrade. The symmetrical frontage has a central front door flanked by pairs of casement windows.				
Condition					
Precinct/Parent Pl.	Heritage Precinct				
Listing types	Local Heritage Survey Adopted [DATE]				
	Heritage List Adopted [DATE]		ed [DATE]		
	Heritage Council of Western Australia				
	National Trust of Australia (WA)				
Date	Start 1901	Fir	ish	Circa	

ADDITIONAL INFORMATION			
Archaeology			
Other keywords			
Demolition			
Designer			
Builder/maker			
References	Author Title Town of Claremont Rate Books		
		Post Office Directories	
Owners	A. Smith Original Owner		

ADDITIONAL IMAGE/S			
Caption			
Image year	Image by	Copyright	
[PHOTO]			



RESIDENCE, 16 SMITH STREET



	SIGNIFICANCE
Significance Level	Moderate Significance: Category 3
Description	Contributes to the heritage of the locality. Lower integrity/authenticity, not necessarily detracting from
	the overall significance of the place.

LOCATIONAL INFORMATION		
LHS No.	556	
Name of item	Residence	
HCWA No.	08339	
ToC Assess No.	3566	
Address	16 Smith Street CLAREMONT 6010	
Location Desc.	Plan 1037 Lot 21	
Other names		
Place Type	Individual building	
Local Government	Town of Claremont	
Titles		
GIS Details		

DESCRIPTION		
Current use	Residential	
Former use	Residential	
Constr. Materials	Brick and tile	
Architectural style	Interwar California Bungalow	
Theme	1919-39: Interwar boom and bust	
Values		
Statement of	Single-storey brick and tile house dating from 1938. The place has aesthetic value for its contribution	
Significance	to the streetscape and the surrounding area. The place is a good example of the Interwar California	
	Bungalow style of architecture. The interior of the building is not of cultural heritage significance.	



	Included in the Heritage List for reasons of contributing to the townscape, meeting the requirements of Section 78 Clause 3(c) of LPS3.			nts of	
History					
Integrity & Authenticity					
Description	Interwar California Bungalow rendered brick and terracotta hipped tile house with prominent gables to street. Projecting bay has timber framed windows with side lights, and a tiled awning over. Carport addition to front of set back and masonry and steel picket fence to boundary.				
Condition					
Precinct/Parent Pl.	Heritage Precinct				
Listing types	Local Heritage Survey	Adopted	[DATE]		
	Heritage List Adopted [DATE]				
	Heritage Council of Western Australia				
	National Trust of Australia (WA)				
Date	Start 1938	Finish	1	Circa	

	ADDITIONAL INFORMATION				
Archaeology					
Other keywords					
Demolition					
Designer					
Builder/maker					
References	Author			Title	
				Town of Claremont Rate Books	
				Post Office Directories	
Owners	Arthur F. Tapper	Original Occupant			

ADDITIONAL IMAGE/S					
Caption					
Image year	Image by Copyright				
[PHOTO]					



RESIDENCE, 23 SMITH STREET



	SIGNIFICANCE
Significance Level	Moderate Significance: Category 3
Description	Contributes to the heritage of the locality. Lower integrity/authenticity, not necessarily detracting from
	the overall significance of the place.

	LOCATIONAL INFORMATION			
LHS No.	557			
Name of item	Residence			
HCWA No.	08341			
ToC Assess No.	3570			
Address	23 Smith Street CLAREMONT 6010			
Location Desc.	Plan 1037 Lot 12			
Other names				
Place Type	Individual building			
Local Government	Town of Claremont			
Titles				
GIS Details				

	DESCRIPTION
Current use	Residential
Former use	Residential
Constr. Materials	Brick and metal
Architectural style	Federation Bungalow
Theme	1898-1918: Creating a Town
Values	
Statement of	Single-storey Federation brick and iron house dating from 1916. It is a substantially intact example of
Significance	the Federation Bungalow style of architecture. The place has aesthetic value for its fine design and detailing as well as its contribution to the streetscape and the surrounding area.
History	Constructed 1916 for D. McClure.



Integrity & Authenticity							
Description	Rendered brick and painted house on limestone foundations with Zincalume hipped roof. Prominent gable to street, supported by timber brackets, with a stucco band. Asymmetrical façade, with projecting bay with timber framed double hung sash windows with arched top lights to head. Half-length verandah has turned timber support posts and timber frieze, and French doors to verandah. Central steps lead up to front door. Low picket fence to half of boundary.						
Condition							
Precinct/Parent Pl.	Heritage Precinct						
Listing types	Local Heritage Survey			Adopted [DATE]			
	Heritage List Adopted [DATE]						
	Heritage Council of Western Australia						
	National Trust of Au	stralia (WA)					
Date	Start	1916		Finish		Circa	

		ADDITIONAL INFOR	MATION
Archaeology			
Other keywords			
Demolition			
Designer			
Builder/maker			
References	Author		Title
			Town of Claremont Rate Books
			Post Office Directories
Owners	D. McClure	Original Occupant	

		ADDITIONA	L IMAGE/S	
Caption				
Image year	Image by Copyright			
[PHOTO]				



ROWE PARK, STEVENS STREET



	SIGNIFICANCE
Significance Level	Some Significance: Category 4
Description	Contributes to the heritage of the locality. Lower integrity/authenticity, not necessarily detracting from
	the overall significance of the place.

	LOCATIONAL INFORMATION		
LHS No.	1		
Name of item	Rowe Park		
HCWA No.			
ToC Assess No.			
Address	Stevens Street CLAREMONT 6010		
Location Desc.			
Other names			
Place Type	Urban Park		
Local Government	Town of Claremont		
Titles			
GIS Details			

DESCRIPTION		
Current use	Park/Reserve	
Former use	Park/Reserve	
Constr. Materials		
Architectural style		
Theme	1898-1918: Creating a Town	
Values		
Statement of		
Significance		



History	Rowe Park was created on the 15/11/1901 as a public reserve from undeveloped crown land. Claremont Tennis Club created in 1898 moved to new clubrooms and tennis courts were created on the reserve in 1902. The reserve was known as Claremont Lawn Tennis Ground to 1920. Claremont Tennis Club is likely to have moved their clubrooms during 1920 although tennis courts were still present on the reserve in 1934. The park in its present shape and size was created in 1977 as Rowe Park.						
Integrity & Authenticity							
Description							
Condition							
Precinct/Parent Pl.	Heritage Precinct						
Listing types	Local Heritage Surv	Local Heritage Survey		Adopted [DATE]			
	Heritage List			Adopted [DATE]			
	Heritage Council of Western Australia						
	National Trust of Australia (WA)						
Date	Start	1901		Finish	1977	Circa	

ADDITIONAL INFORMATION				
Archaeology				
Other keywords				
Demolition				
Designer				
Builder/maker				
References	Author	Title		
		Town of Claremont Rate Books		
		Post Office Directories		
Owners				

ADDITIONAL IMAGE/S				
Caption				
Image year		Image by	Copyright	
[PHOTO]				



HIGHWAY HOTEL (FMR)



SIGNIFICANCE		
Significance Level	Exceptional Significance: Category 1	
Description	Essential to the heritage of the locality. Rare or outstanding example.	

	LOCATIONAL INFORMATION		
LHS No.	649		
Name of item	Highway Hotel (fmr)		
HCWA No.	00492		
ToC Assess No.	3577		
Address	206 Stirling Highway CLAREMONT 6010		
Location Desc.	Plan 10010 Lot 801		
Other names	Coronado Hotel; Claremont Medical Centre		
Place Type	Individual building		
Local Government	Town of Claremont		
Titles			
GIS Details			

	DESCRIPTION
Current use	Health
Former use	Commercial
Constr. Materials	Brick and tile
Architectural style	Streamline Moderne
Theme	1940-1965: An Old Suburb
Values	
Statement of Significance	Highway Hotel (fmr) is a fine example of Interwar Functionalist architecture that demonstrates the strong influence of Dutch architect William Dudok on Australian architecture in the late 1930s, particularly in this example of the work of architects Marshall Clifton and Reginald Summerhayes. It has a landmark presence on Stirling Highway and represents a rare extant example of a hotel of the design and era in Western Australia.



	Included in the Heritage List for reasons of having been entered in the State Register of Heritage Places and for reasons of contributing to the townscape, meeting the requirements of Section 78 Clause 3(c) of LPS3.					
History	See Heritage Council of Western Aus	tralia assessm	nent for deta	ils.		
Integrity & Authenticity						
Description	The two storey expansive building addresses the corner situation with sweeping curved lines that extend along the secondary street front, curve the corner and along the Stirling Highway frontage. The horizontality of the rendered bands of balustrade is contrasted with vertical block elements on the Stirling Highway frontage. Behind the curved corner parapet, the hipped tile roof is evident.			. The		
Condition						
Precinct/Parent Pl.	Heritage Precinct					
Listing types	Local Heritage Survey		Adopted [DATE]			
	Heritage List		Adopted [DATE]			
	Heritage Council of Western Australia		Registered 12 December 1997			
	National Trust of Australia (WA)		Classified	7 August 1995		
Date	Start 1940		Finish		Circa	

	ADDITIONAL INFORMATION				
Archaeology					
Other keywords	Heritage Agreement				
Demolition					
Designer	Marshall Clifton and Reginald Summerhayes	Marshall Clifton and Reginald Summerhayes			
Builder/maker					
References	Author	Title			
		Town of Claremont Rate Books			
		Post Office Directories			
Owners	The Swan Brewery Co. Ltd Original Owner				

ADDITIONAL IMAGE/S					
Caption					
Image year		Image by		Copyright	
[PHOTO]					



RESIDENCE (FMR), 222 STIRLING HIGHWAY



	SIGNIFICANCE
Significance Level	Considerable Significance: Category 2
Description	Very important to the heritage of the locality. High degree of integrity/authenticity.

	LOCATIONAL INFORMATION		
LHS No.	559		
Name of item	Residence (fmr)		
HCWA No.	08342		
ToC Assess No.	3599		
Address	222 Stirling Highway CLAREMONT 6010		
Location Desc.	Plan 6401 Lot 2		
Other names	Toolangi; Elizabeth Clinic		
Place Type	Individual building		
Local Government	Town of Claremont		
Titles			
GIS Details			

	DESCRIPTION
Current use	Commercial
Former use	Residence
Constr. Materials	Brick and metal
Architectural style	Federation Bungalow
Theme	1898-1918: Creating a Town
Values	
Statement of	Fine example of a Federation Bungalow, contributing to the streetscape. The interior of the building is
Significance	not of cultural heritage significance.
	Included in the Heritage List for reasons of having been constructed before 1910, meeting the requirements of Section 78 Clause 3(a) of LPS3.
History	



Integrity & Authenticity					
Description	The single-storey residence has a predominantly hipped roof with dominant front gable detailed in half-timber above a rectangular bay window with awning over the pair of double hung windows. The front walls are face brick tuckpointed with horizontal render banding. The return front and side verandah has a skillion roof supported by square timber posts. The face brick chimney features a rendered base and moulded corbel. Front setback is paved parking area.				
Condition					
Precinct/Parent Pl.	Heritage Precinct				
Listing types	Local Heritage Survey Adopt		dopted [DATE]		
	Heritage List Adopted [DATE]				
	Heritage Council of Western Australia				
	National Trust of Australia (WA)				
Date	Start 1902		Finish	Circa	

ADDITIONAL INFORMATION				
Archaeology				
Other keywords				
Demolition				
Designer				
Builder/maker				
References	Author	Title		
		Town of Claremont Rate Books		
		Post Office Directories		
Owners	Elizabeth Clements Original Owner			

ADDITIONAL IMAGE/S			
Caption			
Image year	Image by Copyright		
[PHOTO]			



RESIDENCE (FMR), 236 STIRLING HIGHWAY



SIGNIFICANCE		
Significance Level	Considerable Significance: Category 2	
Description Very important to the heritage of the locality. High degree of integrity/authenticity.		

LOCATIONAL INFORMATION		
LHS No.	560	
Name of item	Residence (fmr)	
HCWA No.	08343	
ToC Assess No.	2629	
Address	236 Stirling Highway CLAREMONT 6010	
Location Desc.	Plan 1096 Lot 2	
Other names		
Place Type	Individual building	
Local Government	Town of Claremont	
Titles		
GIS Details		

	DESCRIPTION
Current use	Commercial
Former use	Residential
Constr. Materials	Brick and metal
Architectural style	Federation Bungalow
Theme	1898-1918: Creating a Town
Values	
Statement of	Fine example of a Federation Bungalow, contributing to the streetscape. The interior of the building is
Significance	not of cultural heritage significance.
	Included in the Heritage List for reasons of having been constructed before 1910, meeting the requirements of Section 78 Clause 3(a) of LPS3.
History	, ,



Integrity & Authenticity		
Description	timber above a rectangular bay window with awnii	in decorative detail. The front verandah has a skillion he painted brick chimneys feature a rendered
Condition		
Precinct/Parent Pl.	Heritage Precinct	
Listing types	Local Heritage Survey	Adopted [DATE]
	Heritage List Adopted [DATE]	
	Heritage Council of Western Australia	
	National Trust of Australia (WA)	
Date	Start	Finish Circa

	ADDITIONAL INFORMATION				
Archaeology					
Other keywords					
Demolition					
Designer					
Builder/maker					
References	Author		Title		
			Town of Claremont Rate Books		
			Post Office Directories		
Owners	James Irvine	Original Owner			

ADDITIONAL IMAGE/S			
Caption			
Image year	Image by Copyright		
[PHOTO]			



HALFWAY TREE HISTORIC SITE



SIGNIFICANCE		
Significance Level	Some Significance: Category 4	
Description	Contributes to the heritage of the locality. Lower integrity/authenticity, not necessarily detracting from the overall significance of the place.	

LOCATIONAL INFORMATION		
LHS No.	561	
Name of item	Halfway Tree (site)	
HCWA No.		
ToC Assess No.		
Address	256 Stirling Highway CLAREMONT 6010	
Location Desc.		
Other names		
Place Type	Site	
Local Government	Town of Claremont	
Titles		
GIS Details		

	DESCRIPTION
Current use	
Former use	
Constr. Materials	
Architectural style	
Theme	
Values	
Statement of Significance	The Halfway Tree site is significant for the history as a meeting point for mail exchange until 1863, and thereafter a place of social interaction by the gentry of the area. Classified by the National Trust of Australia (WA), meeting the requirements of Section 78 Clause 4 of LPS3.
History	The site of a tall Tuart Tree was the meeting point for the postmen from Perth and Fremantle to exchange their sacks of mail until 1863. Later called the six mile tree when the gentry from Perth drove there on afternoon drives. The tree was severely lopped in the early 20th century and the stump remained in 1935.



Integrity & Authenticity						
Description	The oldest existing post box (1868) u nearby.	sed to mark the	site of the	Half Way Tree unti	l it was relocate	:d
Condition						
Precinct/Parent Pl.	Heritage Precinct					
Listing types	Local Heritage Survey	A	Adopted [[DATE]		
	Heritage List	A	Adopted [[DATE]		
	Heritage Council of Western Australia	ı				
	National Trust of Australia (WA)					
Date	Start		Finish		Circa	

	ADDITIONAL INFORMATION				
Archaeology					
Other keywords					
Demolition					
Designer					
Builder/maker					
References	Author		Title		
			Town of Claremont Rate Books		
			Post Office Directories		
Owners	James Irvine	Original Owner			

ADDITIONAL IMAGE/S				
Caption				
Image year	Image by		Copyright	
[PHOTO]				



CONGREGATIONAL CHURCH & HALL



	SIGNIFICANCE
Significance Level	Exceptional Significance: Category 1
Description	Essential to the heritage of the locality. Rare or outstanding example.

	LOCATIONAL INFORMATION
LHS No.	562
Name of item	Congregational Church & Hall
HCWA No.	00487
ToC Assess No.	3662 & 3665
Address	262 & 264 Stirling Highway CLAREMONT 6010
Location Desc.	Plan 82206 Lot 22; Plan 46310 Lot 1
Other names	
Place Type	Group
Local Government	Town of Claremont
Titles	
GIS Details	

	DESCRIPTION
Current use	Commercial
Former use	Religion
Constr. Materials	Stone and metal
Architectural style	Federation Romanesque (Hall); Federation Gothic (Church)
Theme	1875-1897: Gentry Village
	1898-1918: Creating a Town
Values	
Statement of	Congregational Church and Hall is significant since development in 1896, despite its demise as a
Significance	church function in the 1970s, the place still retains its significance for the history and the high-quality architecture that represents fine examples of Federation Gothic and Romanesque architecture
	respectively.



	Included in the Heritage List for reasor Places and having been constructed b of LPS3. Classified by the National TruClause 4 of LPS3.	efore 1910, n	neeting the r	requirements of Sec	ction 78 Clause	
History	The 'Birth of a Suburb' period saw rapi Post Office Directories, which rose from overwhelmingly Christian.					se's
	The land for Congregational Hall was donated by Congregationalist George Randall, MLC. Plans and specifications were prepared by Henry Stirling Trigg (grandson of Henry Trigg and Perth's first Australian-born architect). By 1906 the size of the congregation had grown and a church built next door to a design by E. J. Henderson.					
	The Congregational Church amalgama Uniting Church in the 1970s. Following and were sold.					
	The Half Way Tree site is significant for the history as a meeting point for mail exchange until 1863, and thereafter a place of social interaction by the gentry of the area. The tree was severely lopped in the early 20th century and the stump remained in 1935.					
Integrity & Authenticity	Low integrity as no longer used for original function and modified.					
Description	The Hall (1896) is a unique masonry structure with an asymmetrical corner front square tower rising several levels with an open verandah area under the hipped roof. The building proper has a high-pitched gable roof clad with Colorbond roof sheeting. The face stone in cream tones has red brick quoining. The central front entry is delineated by a low flat arched opening into a recessed porch.					
	The Church (1906) is a double-volume face brick building with cream rendered quoins, the symmetrical frontage has stepped buttresses integral to the wall. Arched entry on ground floor central front is replicated in windows at first floor level, with detailed gable apex above. The oldest existing post box (1868) in WA marks the site of the Half Way Tree.					
Condition	Good	VVA IIIdiks tik	c site of the	rian way ricc.		
Precinct/Parent Pl.	Heritage Precinct					
Listing types	Local Heritage Survey		Adopted [[DATE]		
5 1.	Heritage List		Adopted [[
	Heritage Council of Western Australia		Permanent 9 February 1996			
	National Trust of Australia (WA)			2 November 1981		
Date	Start 1896		Finish	1906	Circa	

ADDITIONAL INFORMATION				
Archaeology				
Other keywords				
Demolition				
Designer	Henry Stirling Trigg; Edgar Jerome Henderson	Henry Stirling Trigg; Edgar Jerome Henderson		
Builder/maker				
References	Author	Title		
		Town of Claremont Rate Books		
		Post Office Directories		
	State Heritage Office Assessment			
Owners				

ADDITIONAL IMAGE/S					
Caption	Post Box				
Image year	c.2014	Image by		Copyright	ToC







ELECTRIC SUB-STATION, 280 STIRLING HIGHWAY



	SIGNIFICANCE
Significance Level	Considerable Significance: Category 2
Description	Very important to the heritage of the locality. High degree of integrity/authenticity.

	LOCATIONAL INFORMATION		
LHS No.	563		
Name of item	Electric Sub-Station		
HCWA No.	00494		
ToC Assess No.	3686		
Address	280 Stirling Highway CLAREMONT 6010		
Location Desc.	Plan 651 Lot 1		
Other names			
Place Type	Individual building		
Local Government	Town of Claremont		
Titles			
GIS Details			

	DESCRIPTION
Current use	Commercial
Former use	Industrial/Manufacturing
Constr. Materials	Brick and metal
Architectural style	Interwar Free Classical
Theme	1919-39: Interwar boom and bust
Values	
Statement of Significance	Electrical Sub Station is rare as a place built and run by a local government to provide electricity. It is a good representation of industrial Interwar architecture. Included in the Heritage List for reasons of having high intrinsic architectural merit, meeting the requirements of Section 78 Clause 3(b) of LPS3.
History	The substation was owned and operated by the Town of Claremont until 1985.



Integrity & Authenticity	Moderate						
Description	The single-storey single frontage building is modest in scale, but proportioned with pilasters delineating two front bays and a moulded parapet above. Four-paned sashes are still evident in the double hung sash windows central in each of the front bays. Behind the parapet, the roof is corrugated iron.						
Condition	Good						
Precinct/Parent Pl.	Heritage Precinct						
Listing types	Local Heritage Surve	ey .		Adopted [I	DATE]		
	Heritage List Adopted [DATE]						
	Heritage Council of Western Australia						
	National Trust of Aus	stralia (WA)					
Date	Start	1923		Finish		Circa	

	ADDITIONAL INFORMATION		
Archaeology			
Other keywords			
Demolition			
Designer			
Builder/maker			
References	Author	Title	
		Town of Claremont Rate Books	
		Post Office Directories	
Owners			

ADDITIONAL IMAGE/S					
Caption					
Image year		Image by		Copyright	
[PHOTO]					



ST JOHN AMBULANCE, 282 STIRLING HIGHWAY



	SIGNIFICANCE
Significance Level	Considerable Significance: Category 2
Description	Very important to the heritage of the locality. High degree of integrity/authenticity.

LOCATIONAL INFORMATION		
LHS No.	564	
Name of item	St John Ambulance Sub Centre	
HCWA No.		
ToC Assess No.	2077	
Address	282 Stirling Highway CLAREMONT 6010	
Location Desc.	Plan/Reserve P169975	
Other names		
Place Type	Individual building	
Local Government	Town of Claremont	
Titles		
GIS Details		

	DESCRIPTION
Current use	Health
Former use	Health
Constr. Materials	Brick and metal
Architectural style	Post-War Free Classical
Theme	1940-1965: An Old Suburb
Values	
Statement of	St John Ambulance Sub-centre is significant for the associations with the Apex Club who constructed
Significance	the place to provide services to the Claremont community. The place has continued in that function and remains as a testimony of the Post-War period with influences of the art deco elements that were
	typical of the St John Ambulance headquarters in Perth.
	Included in the Heritage List for reasons of having high intrinsic architectural merit, meeting the
	requirements of Section 78 Clause 3(b) of LPS3.



History	As outlined by the foundation plaque:		
	This sub-centre was erected by the Apex Club of Claremont assisted by District Residents; The Government of Western Australia and Local Government Bodies to provide ambulance, first aid and home nursing facilities for those in need: it was opened on Sunday 2nd May, 1965, By President of the St John Ambulance Assoc of WA, Mr Laban of St J, R V Garland, Chairman – Centre Comm, S J Coll, Chairman Building Comm.		
Integrity & Authenticity			
Description	The building shows Art Deco influences similar to the St John Ambulance Headquarters. The single-storey building is modest in scale, but well-proportioned with a central entry with flat roofed porch flanked by single six-paned windows central within pilastered bays. The pilasters are detailed with stepped moulding across the cornice line that extends to form the parapet that is stepped across the width of the central porch. The parapet is further detailed with vertical stepped elements that are replicated on the outer edges of the porch above the square masonry columns.		
Condition			
Precinct/Parent Pl.	Heritage Precinct		
Listing types	Local Heritage Survey	Adopted [DATE]	
	Heritage List Adopted [DATE]		
	Heritage Council of Western Australia		
	National Trust of Australia (WA)		
Date	Start 1965	Finish Circa	

	ADDITIONAL INFORMATION		
Archaeology			
Other keywords			
Demolition			
Designer			
Builder/maker			
References	Author	Title	
		Town of Claremont Rate Books	
		Post Office Directories	
Owners			

ADDITIONAL IMAGE/S				
Caption				
Image year	Image by	Copyright		
[PHOTO]				



VAUCLUSE AVENUE GROUP





	SIGNIFICANCE
Significance Level	Considerable Significance: Category 2
Description	Very important to the heritage of the locality. High degree of integrity/authenticity.

LOCATIONAL INFORMATION		
LHS No.	587	
Name of item	Vaucluse Avenue Group	
HCWA No.		
ToC Assess No.		
Address	1-5, 7, 9, 12, 15, 17 Vaucluse Avenue CLAREMONT 6010	
Location Desc.		
Other names		
Place Type	Group	
Local Government	Town of Claremont	
Titles		
GIS Details		

DESCRIPTION		
Current use	Residential	
Former use	Residential	
Constr. Materials		
Architectural style	Federation Bungalow	
Theme	1898-1918: Creating a Town	
Values		



Statement of Significance	Demonstrates a range of Federation Bungalows in proximity and all developed between 1903 and 1908, illustrating differences and similarities in design and interventions. The Group displays a particular streetscape impact with well-tended gardens and appropriate fencing associated with most places, further informing of the Federation heritage. Included in the Heritage List for reasons of contributing to the townscape, meeting the requirements of Section 78 Clause 3(c) of LPS3.				
History					
Integrity & Authenticity					
Description					
Condition					
Precinct/Parent Pl.	Heritage Precinct	Vaucluse	Avenue		
Listing types	Local Heritage Survey Adopted [DATE]				
	Heritage List Adopted [DATE]				
	Heritage Council of Western Australia				
	National Trust of Australia (WA)				
Date	Start	Finish		Circa	V

	ADDITIONAL INFORMATION				
Archaeology					
Other keywords					
Demolition					
Designer					
Builder/maker					
References	Author	Title			
		Town of Claremont Rate Books			
		Post Office Directories			
Owners					

ADDITIONAL IMAGE/S				
Caption				
Image year	Image by Copyright			
[PHOTO]				



RESIDENCE, 1 VAUCLUSE AVENUE



	SIGNIFICANCE
Significance Level	Considerable Significance: Category 2
Description	Very important to the heritage of the locality. High degree of integrity/authenticity.

LOCATIONAL INFORMATION		
LHS No.	588	
Name of item	Residence	
HCWA No.	08267	
ToC Assess No.	4054	
Address	1 Vaucluse Avenue CLAREMONT 6010	
Location Desc.	Plan 1234 Lot 18	
Other names		
Place Type	Individual building	
Local Government	Town of Claremont	
Titles		
GIS Details		

	DESCRIPTION
Current use	Residential
Former use	Residential
Constr. Materials	Brick and metal
Architectural style	Federation Bungalow
Theme	1898-1918: Creating a Town
Values	
Statement of Significance	Fine example of a Federation Bungalow, contributing to the streetscape. The interior of the building is not of cultural heritage significance. Included in the Heritage List for reasons of having been constructed before 1910, meeting the requirements of Section 78 Clause 3(a) of LPS3. Classified by the National Trust of Australia (WA), meeting the requirements of Section 78 Clause 4 of LPS3.



History							
Integrity & Authenticity							
Description	gables protruding to verandah covering t three casements will spaced vertical vala	The single-storey face brick residence has a predominantly hipped Zincalume clad roof. The roof has gables protruding to the front and side in decorative half-timbered detailing, with a separate bullnose verandah covering the connecting verandah. The gable walls also have bullnose awnings over sets of three casements windows with coloured glazed fanlights. The bullnose verandah has a delicate spaced vertical valance curved brackets and turned timber posts. The elegant scalloped low picket fence and orderly garden highlight the classic Federation home.					
Condition							
Precinct/Parent Pl.	Heritage Precinct			Vaucluse Avenue			
Listing types	Local Heritage Survey			Adopted [DATE]			
	Heritage List Adopted [DATE]						
	Heritage Council of Western Australia						
	National Trust of Australia (WA)						
Date	Start	1905		Finish	_	Circa	V

	ADDITIONAL INFORMATION				
Archaeology					
Other keywords					
Demolition					
Designer					
Builder/maker					
References	Author	Title			
		Town of Claremont Rate Books			
		Post Office Directories			
Owners					

ADDITIONAL IMAGE/S					
Caption					
Image year		Image by		Copyright	
[PHOTO]					



RESIDENCE, 2 VAUCLUSE AVENUE



	SIGNIFICANCE
Significance Level	Considerable Significance: Category 2
Description	Very important to the heritage of the locality. High degree of integrity/authenticity.

LOCATIONAL INFORMATION		
LHS No.	589	
Name of item	Residence	
HCWA No.	08368	
ToC Assess No.	4055	
Address	2 Vaucluse Avenue CLAREMONT 6010	
Location Desc.	an 55016 Lot 101	
Other names		
Place Type	Individual building	
Local Government	Town of Claremont	
Titles		
GIS Details		

	DESCRIPTION
Current use	Residential
Former use	Residential
Constr. Materials	Brick and metal
Architectural style	Federation Bungalow
Theme	1898-1918: Creating a Town
Values	
Statement of Significance	Fine example of a Federation Bungalow, contributing to the streetscape. The interior of the building is not of cultural heritage significance. Included in the Heritage List for reasons of having been constructed before 1910, meeting the requirements of Section 78 Clause 3(a) of LPS3. Classified by the National Trust of Australia (WA), meeting the requirements of Section 78 Clause 4 of LPS3.



History						
Integrity & Authenticity						
Description	The single-storey face brick with rendered banding residence has a predominantly hipped Zincalume clad roof. The roof has a decorative front gable over a rectangular bay window. A bullnose verandah extends the width of the front, stepping around the bay and forming an expansive protruding section of verandah. The bullnose verandah has a delicate spaced vertical valance, decorative curved brackets and turned timber posts. Tall face brick chimneys have deep moulded corbels. Dormers in the side roof. The elegant scalloped low picket fence and orderly garden highlight the classic Federation home. Same house design as No. 4.					
Condition						
Precinct/Parent Pl.	Heritage Precinct	Va	ucluse A	venue		
Listing types	Local Heritage Survey		opted [D/	ATE]		
	Heritage List		opted [D/	ATE]		
	Heritage Council of Western Australia					
	National Trust of Australia (WA)					
Date	Start 1904 Finish Circ		Circa	V		

	ADDITIONAL INFORMATION				
Archaeology					
Other keywords					
Demolition					
Designer					
Builder/maker					
References	Author	Title			
		Town of Claremont Rate Books			
		Post Office Directories			
Owners					

	ADDITION	AL IMAGE/S	
Caption			
Image year	Image by	Copyright	
	[PH	OTO]	•



RESIDENCE, 3 VAUCLUSE AVENUE



	SIGNIFICANCE
Significance Level	Moderate Significance: Category 3
Description	Contributes to the heritage of the locality. Lower integrity/authenticity, not necessarily detracting from
	the overall significance of the place.

	LOCATIONAL INFORMATION		
LHS No.	590		
Name of item	Residence		
HCWA No.	25811		
ToC Assess No.	4056		
Address	3 Vaucluse Avenue CLAREMONT 6010		
Location Desc.	Plan 1234 Lot 19		
Other names			
Place Type	Individual building		
Local Government	Town of Claremont		
Titles			
GIS Details			

	DESCRIPTION
Current use	Residential
Former use	Residential
Constr. Materials	Brick and Metal
Architectural style	Federation Bungalow
Theme	1898-1918: Creating a Town
Values	
Statement of	Good example of a Federation Bungalow, contributing to the streetscape. The interior of the building is
Significance	not of cultural heritage significance.
	Included in the Heritage List for reasons of having been constructed before 1910, meeting the
	requirements of Section 78 Clause 3(a) of LPS3.



History							
Integrity & Authenticity							
Description	The single-storey re a separate front ver					ing gable detail	, and
Condition							
Precinct/Parent Pl.	Heritage Precinct			Vaucluse	Avenue		
Listing types	Local Heritage Surv	Local Heritage Survey Adopted [DATE]					
	Heritage List			Adopted [DATE]			
	Heritage Council of Western Australia						
	National Trust of Au	stralia (WA)					
Date	Start	1905		Finish		Circa	

	ADDITIONAL INFORMATION				
Archaeology					
Other keywords					
Demolition					
Designer					
Builder/maker					
References	Author	Title			
		Town of Claremont Rate Books			
		Post Office Directories			
Owners					

		ADDITIONA	L IMAGE/S		
Caption					
Image year		Image by		Copyright	
[PHOTO]					



RESIDENCE, 4 VAUCLUSE AVENUE



	SIGNIFICANCE
Significance Level	Moderate Significance: Category 3
Description	Contributes to the heritage of the locality. Lower integrity/authenticity, not necessarily detracting from
	the overall significance of the place.

	LOCATIONAL INFORMATION		
LHS No.	591		
Name of item	Residence		
HCWA No.	08369		
ToC Assess No.	4057		
Address	4 Vaucluse Avenue CLAREMONT 6010		
Location Desc.	Plan 33992 Lots 311 & 312		
Other names			
Place Type	Individual building		
Local Government	Town of Claremont		
Titles			
GIS Details			

	DESCRIPTION
Current use	Residential
Former use	Residential
Constr. Materials	Brick and metal
Architectural style	Federation Bungalow
Theme	1898-1918: Creating a Town
Values	
Statement of	Good example of a Federation Bungalow, contributing to the streetscape. The interior of the building is
Significance	not of cultural heritage significance.
	Included in the Heritage List for reasons of having been constructed before 1910, meeting the
	requirements of Section 78 Clause 3(a) of LPS3.



History						
Integrity & Authenticity						
Description	The single-storey painted brick residence has a metal clad roof. The roof has a half-timbered front gable over a rectangular bay window. A skillion verandah extends the width of the front, stepping around the bay and forming an expansive protruding section of verandah. The verandah is supported by square timber posts. Tall painted brick chimneys have deep moulded corbels and clay pots. Scalloped low picket fence. Same house design as No. 2.					
Condition						
Precinct/Parent Pl.	Heritage Precinct		Vaucluse A	Avenue		
Listing types	Local Heritage Survey		Adopted [I	DATE]		
	Heritage List Adopted [DATE]					
	Heritage Council of Western Australia					
	National Trust of Australia (WA)					
Date	Start 1905		Finish		Circa	

ADDITIONAL INFORMATION				
Archaeology				
Other keywords				
Demolition				
Designer				
Builder/maker				
References	Author	Title		
		Town of Claremont Rate Books		
		Post Office Directories		
Owners				

ADDITIONAL IMAGE/S			
Caption			
Image year	Image by	Copyright	
[PHOTO]			



RESIDENCE, 5 VAUCLUSE AVENUE



	SIGNIFICANCE
Significance Level	Considerable Significance: Category 2
Description	Very important to the heritage of the locality. High degree of integrity/authenticity.

	LOCATIONAL INFORMATION		
LHS No.	592		
Name of item	Residence		
HCWA No.	08370		
ToC Assess No.	4058		
Address	5 Vaucluse Avenue CLAREMONT 6010		
Location Desc.	Plan 1234 Lot 20		
Other names			
Place Type	Individual building		
Local Government	Town of Claremont		
Titles			
GIS Details			

	DESCRIPTION
Current use	Residential
Former use	Residential
Constr. Materials	Brick and metal
Architectural style	Federation Bungalow
Theme	1898-1918: Creating a Town
Values	
Statement of	Fine example of a Federation Bungalow, contributing to the streetscape. The interior of the building is
Significance	not of cultural heritage significance.
	Included in the Heritage List for reasons of having been constructed before 1910, meeting the requirements of Section 78 Clause 3(a) of LPS3.
History	



Integrity & Authenticity						
Description	The single-storey face brick with rendered bands residence has a Zincalume roof. The roof has a half-timbered front gable over a rectangular bay window. A skillion verandah extends the width of the front. It has spaced vertical timber valance and turned timber posts. Tall painted brick chimneys have deep moulded corbels and clay pots. Scalloped low picket fence. Double-hipped roof carport in the setback space to one side.					
Condition						
Precinct/Parent Pl.	Heritage Precinct Vaucluse Avenue					
Listing types	Local Heritage Survey Adopted [DATE]					
	Heritage List Adopted [DATE]					
	Heritage Council of Western Australi	а				
	National Trust of Australia (WA)					
Date	Start 1908		Finish		Circa	

	ADDITIONAL INFORMATION				
Archaeology					
Other keywords					
Demolition					
Designer					
Builder/maker					
References	Author	Title			
		Town of Claremont Rate Books			
		Post Office Directories			
Owners					

ADDITIONAL IMAGE/S					
Caption					
Image year		Image by		Copyright	
[PHOTO]					



RESIDENCE, 7 VAUCLUSE AVENUE



	SIGNIFICANCE
Significance Level	Considerable Significance: Category 2
Description	Very important to the heritage of the locality. High degree of integrity/authenticity.

	LOCATIONAL INFORMATION		
LHS No.	593		
Name of item	Residence		
HCWA No.	08372		
ToC Assess No.	4060		
Address	7 Vaucluse Avenue CLAREMONT 6010		
Location Desc.	Plan 1234 Lot 21		
Other names			
Place Type	Individual building		
Local Government	Town of Claremont		
Titles			
GIS Details			

	DESCRIPTION
Current use	Residential
Former use	Residential
Constr. Materials	Brick and metal
Architectural style	Federation Bungalow
Theme	1898-1918: Creating a Town
Values	
Statement of Significance	Fine example of a Federation Bungalow, contributing to the streetscape. The interior of the building is not of cultural heritage significance. Included in the Heritage List for reasons of having been constructed before 1910, meeting the requirements of Section 78 Clause 3(a) of LPS3. Classified by the National Trust of Australia (WA), meeting the requirements of Section 78 Clause 4 of LPS3.



History					
Integrity & Authenticity					
Description	The single-storey painted brick reside the width of the front. Symmetrical from two double-hung sash windows. It has painted brick fence.	ntage with a central front	door with sidelights	flanked by sets	s of
Condition					
Precinct/Parent Pl.	Heritage Precinct	Heritage Precinct Vaucluse Avenue			
Listing types	Local Heritage Survey Adopted [DATE]				
	Heritage List Adopted [DATE]				
	Heritage Council of Western Australia	ì			
	National Trust of Australia (WA)				
Date	Start 1904	Finish		Circa	

	ADDITIONAL INFORMATION			
Archaeology				
Other keywords				
Demolition				
Designer				
Builder/maker				
References	Author	Title		
		Town of Claremont Rate Books		
		Post Office Directories		
Owners				

		ADDITIONA	L IMAGE/S		
Caption					
Image year		Image by		Copyright	
[PHOTO]					



RESIDENCE, 9 VAUCLUSE AVENUE



	SIGNIFICANCE
Significance Level	Moderate Significance: Category 3
Description	Contributes to the heritage of the locality. Lower integrity/authenticity, not necessarily detracting from
	the overall significance of the place.

	LOCATIONAL INFORMATION
LHS No.	594
Name of item	Residence
HCWA No.	25808
ToC Assess No.	4060
Address	9 Vaucluse Avenue CLAREMONT 6010
Location Desc.	Plan 1234 Lot 22
Other names	
Place Type	Individual building
Local Government	Town of Claremont
Titles	
GIS Details	

	DESCRIPTION
Current use	Residential
Former use	Residential
Constr. Materials	Brick and metal
Architectural style	Federation Bungalow
Theme	1898-1918: Creating a Town
Values	
Statement of	Good example of a Federation Bungalow, contributing to the streetscape. The interior of the building is
Significance	not of cultural heritage significance.
	Included in the Heritage List for reasons of having been constructed before 1910, meeting the
	requirements of Section 78 Clause 3(a) of LPS3.



History					
Integrity & Authenticity					
Description	The single-storey painted brick resid stucco moulding and pots and a gab windows with leadlight top lights. Ad is readable. Timber garage (1915) e.	le over the projecting badition (1960) across two	y with timber features thirds of front elevation	. Double hung a on, but original f	ash form
Condition					
Precinct/Parent Pl.	Heritage Precinct	Heritage Precinct Vaucluse Avenue			
Listing types	Local Heritage Survey	Adopte	[DATE]		
	Heritage List	Adopte	d [DATE]		
	Heritage Council of Western Australi	a			
	National Trust of Australia (WA)				
Date	Start 1904	Finis	h	Circa	

	ADDITIONAL INFORMATION			
Archaeology				
Other keywords				
Demolition				
Designer				
Builder/maker				
References	Author	Title		
		Town of Claremont Rate Books		
		Post Office Directories		
Owners				

		ADDITIONA	L IMAGE/S		
Caption					
Image year		Image by		Copyright	
[PHOTO]					



RESIDENCE, 12 VAUCLUSE AVENUE



	SIGNIFICANCE
Significance Level	Considerable Significance: Category 2
Description	Very important to the heritage of the locality. High degree of integrity/authenticity.

	LOCATIONAL INFORMATION		
LHS No.	595		
Name of item	Residence		
HCWA No.	08373		
ToC Assess No.	4063		
Address	12 Vaucluse Avenue CLAREMONT 6010		
Location Desc.	Plan 1234 Lot 43		
Other names			
Place Type	Individual building		
Local Government	Town of Claremont		
Titles			
GIS Details			

	DESCRIPTION
Current use	Residential
Former use	Residential
Constr. Materials	Brick and metal
Architectural style	Federation Bungalow
Theme	1898-1918: Creating a Town
Values	
Statement of	Fine example of a Federation Bungalow, contributing to the streetscape. The interior of the building is
Significance	not of cultural heritage significance.
	Included in the Heritage List for reasons of having been constructed before 1910, meeting the
	requirements of Section 78 Clause 3(a) of LPS3.
History	



Integrity & Authenticity					
Description	The single-storey painted brick resic the width of the front with a central g turned timber posts and arched entr with sidelights flanked by single dou the pathway opening.	ablet. The verandah under the gablet. S	n has spaced vertical timbe Symmetrical frontage with	er valance and a central front d	loor
Condition					
Precinct/Parent Pl.	Heritage Precinct	Va	ucluse Avenue		
Listing types	Local Heritage Survey		opted [DATE]		
	Heritage List Adopted [DATE]				
	Heritage Council of Western Austral	а	·		
	National Trust of Australia (WA)				
Date	Start 1903	F	inish	Circa	

	ADDITIONAL INFORMATION			
Archaeology				
Other keywords				
Demolition				
Designer				
Builder/maker				
References	Author	Title		
		Town of Claremont Rate Books		
	Post Office Directories			
Owners				

		ADDITIONA	L IMAGE/S		
Caption					
Image year		Image by		Copyright	
[PHOTO]					



RESIDENCE, 15 VAUCLUSE AVENUE



	SIGNIFICANCE	
Significance Level	Considerable Significance: Category 2	
Description Very important to the heritage of the locality. High degree of integrity/authenticity.		

LOCATIONAL INFORMATION		
LHS No.	596	
Name of item	Residence	
HCWA No.	08374	
ToC Assess No.	4072	
Address	15 Vaucluse Avenue CLAREMONT 6010	
Location Desc.	Plan 1234 Lot 23 & 24	
Other names		
Place Type	Individual building	
Local Government	Town of Claremont	
Titles		
GIS Details		

	DESCRIPTION
Current use	Residential
Former use	Residential
Constr. Materials	Brick and metal
Architectural style	Federation Bungalow
Theme	1898-1918: Creating a Town
Values	
Statement of Significance	Fine example of a Federation Bungalow, contributing to the streetscape. The interior of the building is not of cultural heritage significance. Included in the Heritage List for reasons of having been constructed before 1910, meeting the requirements of Section 78 Clause 3(a) of LPS3. Classified by the National Trust of Australia (WA), meeting the requirements of Section 78 Clause 4 of LPS3.



History						
Integrity & Authenticity						
Description	The single-storey face brick resid corner where the bullnose verand verandah has spaced vertical timpicket fence and hedge. Garden s	ah follows the tru pers in a curved v	ncation extending	along the fron	t and side. The	Э
Condition						
Precinct/Parent Pl.	Heritage Precinct		Vaucluse Aven	ue		
Listing types	Local Heritage Survey		Adopted [DATE	<u> </u>		
	Heritage List		Adopted [DATE	<u>[</u>]		
	Heritage Council of Western Aust	alia				
	National Trust of Australia (WA)					
Date	Start 1908		Finish		Circa	

	ADDITIONAL INFORMATION			
Archaeology				
Other keywords				
Demolition				
Designer				
Builder/maker				
References	Author	Title		
		Town of Claremont Rate Books		
		Post Office Directories		
Owners				

	ADDITIONA	L IMAGE/S	
Caption			
Image year	Image by	Copyright	
[PHOTO]			



RESIDENCE, 17 VAUCLUSE AVENUE



	SIGNIFICANCE
Significance Level	Moderate Significance: Category 3
Description	Contributes to the heritage of the locality. Lower integrity/authenticity, not necessarily detracting from
	the overall significance of the place.

	LOCATIONAL INFORMATION		
LHS No.	597		
Name of item	Residence		
HCWA No.	08375		
ToC Assess No.	4073		
Address	17 Vaucluse Avenue CLAREMONT 6010		
Location Desc.	Plan 1234 Lot 25		
Other names			
Place Type	Individual building		
Local Government	Town of Claremont		
Titles			
GIS Details			

	DESCRIPTION	
Current use	Residential	
Former use	Residential	
Constr. Materials	Brick and metal	
Architectural style	Federation Bungalow	
Theme	1898-1918: Creating a Town	
Values		
Statement of	Good example of a Federation Bungalow, contributing to the streetscape. The interior of the building is	
Significance	not of cultural heritage significance.	
	Included in the Heritage List for reasons of having been constructed before 1910, meeting the	
	requirements of Section 78 Clause 3(a) of LPS3.	



History							
Integrity & Authenticity	Bullnose verandah has been extended. Bay windows are not original.						
Description	The single-storey brick residence has a hipped Zincalume roof. A bullnose verandah extends the width of the front. It is supported by slender square posts. Symmetrical frontage with a central front door flanked by windows. Low rendered fence with pillars.						
Condition			•				
Precinct/Parent Pl.	Heritage Precinct						
Listing types	Local Heritage Survey			Adopted [I	DATE]		
	Heritage List Adopted [DATE]						
	Heritage Council of Western Australia						
	National Trust of Au	stralia (WA)	·				•
Date	Start	1908		Finish		Circa	

ADDITIONAL INFORMATION			
Archaeology			
Other keywords			
Demolition			
Designer			
Builder/maker			
References	Author	Title	
		Town of Claremont Rate Books	
		Post Office Directories	
Owners		·	

ADDITIONAL IMAGE/S			
Caption			
Image year	Image by	Copyright	
[PHOTO]			



RESIDENCE, 22 VAUCLUSE AVENUE



SIGNIFICANCE		
Significance Level	Considerable Significance: Category 2	
Description	Very important to the heritage of the locality. High degree of integrity/authenticity.	

LOCATIONAL INFORMATION		
LHS No.	598	
Name of item	Residence	
HCWA No.	08376	
ToC Assess No.	4077	
Address	22 Vaucluse Avenue CLAREMONT 6010	
Location Desc.	Plan 1234 Lot 38	
Other names		
Place Type	Individual building	
Local Government	Town of Claremont	
Titles		
GIS Details		

	DESCRIPTION
Current use	Residential
Former use	Residential
Constr. Materials	Brick and metal
Architectural style	Federation Bungalow
Theme	1898-1918: Creating a Town
Values	
Statement of	22 Vaucluse Avenue is a fine representative of the Federation Bungalow style of architecture, with
Significance	distinctive gable and chimney detail. The interior of the building is not of cultural heritage significance.
History	
Integrity & Authenticity	



Description	The single-storey residence has a predominantly hipped roof with dominant front gable detailed in half-timber on decorative brackets above a bay window. There is a full width front verandah with a bullnose roof. The verandah is supported by turned timber posts. The face brick chimney features a rendered base, vertical render detail and moulded cornice and render top.				
Condition					
Precinct/Parent Pl.	Heritage Precinct				
Listing types	Local Heritage Survey Adopted [DATE]				
	Heritage List Adopted [DATE]		DATE]		
	Heritage Council of Western Australia				
	National Trust of Australia (WA)				
Date	Start 1912	Finish		Circa	V

ADDITIONAL INFORMATION			
Archaeology			
Other keywords			
Demolition			
Designer			
Builder/maker			
References	Author	Title	
		Town of Claremont Rate Books	
		Post Office Directories	
Owners			

ADDITIONAL IMAGE/S			
Caption			
Image year	Image by	Copyright	
[PHOTO]			



WALTER STREET GROUP



	SIGNIFICANCE
Significance Level	Considerable Significance: Category 2
Description	Very important to the heritage of the locality. High degree of integrity/authenticity.

LOCATIONAL INFORMATION		
LHS No.	614	
Name of item	Walter Street Group	
HCWA No.		
ToC Assess No.		
Address	2, 4-8, 10-15, 17, 19, 21, 23, 25, 26, 28, 29 Walter Street CLAREMONT 6010	
Location Desc.		
Other names		
Place Type	Group	
Local Government	Town of Claremont	
Titles		
GIS Details		

	DESCRIPTION
Current use	Residential
Former use	Residential
Constr. Materials	
Architectural style	
Theme	
Values	
Statement of	Demonstrates a range of Federation and Interwar residences that developed in proximity and highlight
Significance	the development of the styles during the intersecting periods. The quality of design, detail, and
	decoration during the latter part of the Federation period is demonstrated in the residences at Nos. 4
	(double storey with tennis court), and No. 5, and the only timber residence at No. 23. The Interwar



	California Bungalows revert to austerity and similarity of design and detail as shown by Nos. 6 and 12, and the duplex at No. 17. Collectively, the residences in Walter Street form an aesthetically cohesive streetscape. Included in the Heritage List for reasons of contributing to the townscape, meeting the requirements of Section 78 Clause 3(c) of LPS3.						
History							
Integrity & Authenticity							
Description							
Condition							
Precinct/Parent Pl.	Heritage Precinct						
Listing types	Local Heritage Surv	еу		Adopted [DATE]		
	Heritage List			Adopted [DATE]			
	Heritage Council of Western Australia				-		
	National Trust of Australia (WA)						
Date	Start	1904		Finish		Circa	

ADDITIONAL INFORMATION					
Archaeology					
Other keywords					
Demolition					
Designer					
Builder/maker					
References	Author			Title	
				Town of Claremont Rate Books	
				Post Office Directories	
	Taylor, John J			'August Edward Emil Mauermann (1851-1937)'	
Owners	J. H. Carswell	Original Owner			

ADDITIONAL IMAGE/S					
Caption					
Image year	Image by	Copyright			
[PHOTO]					



RESIDENCE, 1 WALTER STREET



SIGNIFICANCE				
Significance Level	Considerable Significance: Category 2			
Description	Very important to the heritage of the locality. High degree of integrity/authenticity.			

LOCATIONAL INFORMATION				
LHS No.	613			
Name of item	Residence			
HCWA No.	08377			
ToC Assess No.	4354			
Address	1 Walter Street CLAREMONT 6010			
Location Desc.	Plan 14156 Lot 26			
Other names				
Place Type	Individual building			
Local Government	Town of Claremont			
Titles				
GIS Details				

DESCRIPTION				
Current use	Residential			
Former use	Residential			
Constr. Materials	Brick and metal			
Architectural style	Federation Queen Anne			
Theme	1898-1918: Creating a Town			
Values				
Statement of	1 Walter Street is a fine representative example of Federation architecture with fine gable wall			
Significance	detailing. The interior of the building is not of cultural heritage significance.			
	Included in the Heritage List for reasons of having been constructed before 1910, meeting the requirements of Section 78 Clause 3(a) of LPS3.			
History	1 Walter Street was designed in 1904 by architect Emil Mauermann for John Hamilton Carswell, a furniture retailer (West Australian, 11 June 1904; West Australian, 4 February 1911). Although the			



	Post Office Directories appear to indicate Carswell's property was further west, its location is confirmed by a number of references to it being on the corner of Walter and Melville Streets, opposite the residence of Claremont Mayor, James Weir (e.g. West Australia, 25 November 1909).				osite	
	In 1914, Carswell returned to the Eastern States and sold both 1 Walter Street and a large quantity of the furniture there (West Australian, 18 February 1914).					
Integrity & Authenticity						
Description	Single-storey face brick with moulded horizontal banding. The hipped roof features bracketed decorative protruding gable walls. The rectangular brick chimneys have simple moulding and double clay pots. It is likely there is an extension along the street frontage that includes the carport.					
Condition	, ,				•	
Precinct/Parent Pl.	Heritage Precinct					
Listing types	Local Heritage Survey		Adopted [DATE]			
	Heritage List		Adopted [DATE]			
	Heritage Council of Western Australia					
	National Trust of Australia (WA)	ational Trust of Australia (WA)		•		
Date	Start 1904		Finish		Circa	

ADDITIONAL INFORMATION					
Archaeology					
Other keywords					
Demolition					
Designer	Emil Mauermann				
Builder/maker					
References	Author	Title			
		Town of Claremont Rate Books			
		Post Office Directories			
	Taylor, John J	'August Edward Emil Mauermann (1851-1937)'			
Owners	J. H. Carswell Original Owner				

ADDITIONAL IMAGE/S					
Caption					
Image year	Image by	Copyright			
[PHOTO]					



RESIDENCE, 2 WALTER STREET



SIGNIFICANCE				
Significance Level	Considerable Significance: Category 2			
Description Very important to the heritage of the locality. High degree of integrity/authenticity.				

LOCATIONAL INFORMATION			
LHS No.	615		
Name of item	Residence		
HCWA No.	08378		
ToC Assess No.	4355		
Address	2 Walter Street CLAREMONT 6010		
Location Desc.	Plan 98035 Lot 112 & Plan 24483 Lot 59		
Other names			
Place Type			
Local Government	Town of Claremont		
Titles			
GIS Details			

DESCRIPTION				
Current use	Residential			
Former use	Residential			
Constr. Materials	Brick and metal			
Architectural style	Federation Bungalow			
Theme	1898-1918: Creating a Town			
Values				
Statement of	Fine example of a Federation Bungalow, contributing to the streetscape. The interior of the building is			
Significance	not of cultural heritage significance.			
	Included in the Heritage List for reasons of having been constructed before 1910, meeting the requirements of Section 78 Clause 3(a) of LPS3.			
History				



Integrity & Authenticity							
Description	Single-storey painted briverandah and has gable windows that flank the cualance and turned timb	features over entral entry de	r the rectangul oor on the sym	lar bay wind nmetrical fro	lows with sets of tw	o double-hung	
Condition							
Precinct/Parent Pl.	Heritage Precinct			Walter Str	eet		
Listing types	Local Heritage Survey			Adopted [I	DATE]		
	Heritage List			Adopted [l	DATE]		
	Heritage Council of Wes	tern Australia	ı		<u>-</u>		
	National Trust of Austral	lia (WA)					
Date	Start 190	04		Finish		Circa	

ADDITIONAL INFORMATION					
Archaeology					
Other keywords					
Demolition					
Designer					
Builder/maker					
References	Author	Title			
		Town of Claremont Rate Books			
		Post Office Directories			
Owners					

ADDITIONAL IMAGE/S							
Caption							
Image year	Image year						
[PHOTO]							



GARRYOWEN, 4 WALTER STREET



SIGNIFICANCE				
Significance Level	Considerable Significance: Category 2			
Description	Very important to the heritage of the locality. High degree of integrity/authenticity.			

LOCATIONAL INFORMATION			
LHS No.	616		
Name of item	Garryowen		
HCWA No.	08379		
ToC Assess No.	4358		
Address	4 Walter Street CLAREMONT 6010		
Location Desc.	Plan 24878 Lot 501		
Other names			
Place Type	Individual building		
Local Government	Town of Claremont		
Titles			
GIS Details			

DESCRIPTION				
Current use	Residential			
Former use	Residential			
Constr. Materials	Brick and metal			
Architectural style	Federation Bungalow			
Theme	1898-1918: Creating a Town			
Values				
Statement of	Fine example of a Federation Bungalow, contributing to the streetscape. The interior of the building is			
Significance	not of cultural heritage significance.			
	Included in the Heritage List for reasons of having been constructed before 1910, meeting the requirements of Section 78 Clause 3(a) of LPS3.			
History				



Integrity & Authenticity						
Description	Double-storey residence with face brickwork and rendered banding has hipped Zincalume roof that features decorative half-timber on roughcast gables. The first floor verandahs have decorative curved post brackets and spaced timber balustrades. The deep valance on the ground floor is scalloped shingles. Residence is set in manicured garden with tennis court in expansive front setback.					
Condition						
Precinct/Parent Pl.	Heritage Precinct	Wa	lter Stre	eet		
Listing types	Local Heritage Survey	Ad	opted [D	ATE]		
	Heritage List	Ad	opted [D	ATE]		
	Heritage Council of Western Australia					
	National Trust of Australia (WA)					
Date	Start 1908	F	inish		Circa	

ADDITIONAL INFORMATION					
Archaeology					
Other keywords					
Demolition					
Designer					
Builder/maker					
References	Author	Title			
		Town of Claremont Rate Books			
		Post Office Directories			
Owners					

ADDITIONAL IMAGE/S							
Caption							
Image year	Image year						
[PHOTO]							



YEOVIL, 5 WALTER STREET



SIGNIFICANCE				
Significance Level	Considerable Significance: Category 2			
Description Very important to the heritage of the locality. High degree of integrity/authenticity.				

LOCATIONAL INFORMATION			
LHS No.	617		
Name of item	Yeovil		
HCWA No.	08380		
ToC Assess No.	4359		
Address	5 Walter Street CLAREMONT 6010		
Location Desc.	Plan 31780 Lot 201		
Other names			
Place Type	Individual building		
Local Government	Town of Claremont		
Titles			
GIS Details			

DESCRIPTION				
Current use	Residential			
Former use	Residential			
Constr. Materials	Brick and metal			
Architectural style	Federation Bungalow			
Theme	1898-1918: Creating a Town			
Values				
Statement of	Fine example of a Federation Bungalow, contributing to the streetscape. The interior of the building is			
Significance	not of cultural heritage significance. Included in the Heritage List for reasons of having been constructed before 1910, meeting the requirements of Section 78 Clause 3(a) of LPS3.			
History	10441101110110 01 00011011 10 014430 0(4) 01 L1 00.			



Integrity & Authenticity					
Description	Single-storey, face brickwork with rendered banding. The hipped Zincalume roof features decorative half-timber gablets to the truncated front corner, front, and side. The separate skillion verandah follows the truncation and extends along the front and side flanking the corner. The elegant verandah is detailed in turned timber vertical spaced valance with decorative brackets, turned timber posts, and vertical timbered balustrades. A sloping site provides an elevation to the verandah truncation and side.				
Condition					
Precinct/Parent Pl.	Heritage Precinct		Walter Street		
Listing types	Local Heritage Survey		Adopted [DATE]		
	Heritage List Adopted [DATE]				
	Heritage Council of Western Australia				
	National Trust of Australia (WA)				
Date	Start 1907		Finish	Circa	

ADDITIONAL INFORMATION							
Archaeology							
Other keywords							
Demolition							
Designer							
Builder/maker							
References	Author	Title					
		Town of Claremont Rate Books					
		Post Office Directories					
Owners							

ADDITIONAL IMAGE/S							
Caption							
Image year	Image year Image by Copyright						
[PHOTO]							



RESIDENCE, 6 WALTER STREET



SIGNIFICANCE				
Significance Level	Moderate Significance: Category 3			
Description	Contributes to the heritage of the locality. Lower integrity/authenticity, not necessarily detracting from			
	the overall significance of the place.			

LOCATIONAL INFORMATION				
LHS No.	618			
Name of item	Residence			
HCWA No.	08381			
ToC Assess No.	4360			
Address	6 Walter Street CLAREMONT 6010			
Location Desc.	Plan 2448 Lot 53			
Other names				
Place Type	Individual building			
Local Government	Town of Claremont			
Titles				
GIS Details				

DESCRIPTION				
Current use	Residential			
Former use	Residential			
Constr. Materials	Brick and tile			
Architectural style	Interwar California Bungalow			
Theme	1919-39: Interwar boom and bust			
Values				
Statement of				
Significance				
History				



Integrity & Authenticity							
Description	Single-storey face brickwork with roughcast dado verandah with timber framed window enclosures above. The hipped roof is clad with Marseille tiles and features a front gable with horizontal timber infill. One side of the verandah is still open where the entry is located. The verandah is supported by pairs of timber posts on roughcast pillars.						
Condition							
Precinct/Parent Pl.	Heritage Precinct			Walter Str	reet		
Listing types	Local Heritage Surv	еу		Adopted [DATE]		
	Heritage List			Adopted [DATE]		
	Heritage Council of	Western Australia			-		
	National Trust of Au	stralia (WA)					
Date	Start	1920		Finish		Circa	

ADDITIONAL INFORMATION					
Archaeology					
Other keywords					
Demolition					
Designer					
Builder/maker					
References	Author	Title			
		Town of Claremont Rate Books			
		Post Office Directories			
Owners					

ADDITIONAL IMAGE/S							
Caption							
Image year	Image year						
[PHOTO]							



RESIDENCE, 7 WALTER STREET



SIGNIFICANCE				
Significance Level	Considerable Significance: Category 2			
Description	Very important to the heritage of the locality. High degree of integrity/authenticity.			

LOCATIONAL INFORMATION				
LHS No.	619			
Name of item	Residence			
HCWA No.	08382			
ToC Assess No.	4361			
Address	7 Walter Street CLAREMONT 6010			
Location Desc.	Plan 70230 Lot 504			
Other names				
Place Type	Individual building			
Local Government	Town of Claremont			
Titles				
GIS Details				

DESCRIPTION				
Current use	Residential			
Former use	Residential			
Constr. Materials	Brick and metal			
Architectural style	Federation Bungalow			
Theme	1898-1918: Creating a Town			
Values				
Statement of	Fine example of a Federation Bungalow, contributing to the streetscape. The interior of the building is			
Significance	not of cultural heritage significance. Included in the Heritage List for reasons of contributing to the townscape, meeting the requirements of Section 78 Clause 3(c) of LPS3.			
History				



Integrity & Authenticity							
Description	Single-storey painte features over a bullr has a vertical space	nose awning abov	e a set of three				dah
Condition							
Precinct/Parent Pl.	Heritage Precinct			Walter Str	eet		
Listing types	Local Heritage Surv	Local Heritage Survey Adopted [DATE]					
	Heritage List Adopted [DATE]						
	Heritage Council of	Western Australia					
	National Trust of Au	stralia (WA)					
Date	Start	1913		Finish		Circa	

	ADDITIONAL INFORMATION						
Archaeology							
Other keywords							
Demolition							
Designer							
Builder/maker							
References	Author	Title					
		Town of Claremont Rate Books					
		Post Office Directories					
Owners							

ADDITIONAL IMAGE/S						
Caption						
Image year	Image year Image by Copyright					
[PHOTO]						



RESIDENCE, 8 WALTER STREET



SIGNIFICANCE				
Significance Level	Moderate Significance: Category 3			
Description	Contributes to the heritage of the locality. Lower integrity/authenticity, not necessarily detracting from			
	the overall significance of the place.			

LOCATIONAL INFORMATION				
LHS No.	620			
Name of item	Residence			
HCWA No.	08383			
ToC Assess No.	4362			
Address	8 Walter Street CLAREMONT 6010			
Location Desc.	Plan 2448 Lot 52			
Other names				
Place Type	Individual building			
Local Government	Town of Claremont			
Titles				
GIS Details				

DESCRIPTION				
Current use	Residential			
Former use	Residential			
Constr. Materials	Brick and metal			
Architectural style	Federation Bungalow			
Theme	1898-1918: Creating a Town			
Values				
Statement of	Good example of a Federation Bungalow, contributing to the streetscape. The interior of the building is			
Significance	not of cultural heritage significance.			
	Included in the Heritage List for reasons of having been constructed before 1910, meeting the			
	requirements of Section 78 Clause 3(a) of LPS3.			



History							
Integrity & Authenticity							
Description	Single-storey, restor separate from the si The residence has u	killion front verand	ah roof that is	supported	by pairs of new turn		
Condition		-					
Precinct/Parent Pl.	Heritage Precinct			Walter Str	eet		
Listing types	Local Heritage Surv	еу		Adopted [I	DATE]		
	Heritage List Adopted [DATE]						
	Heritage Council of	Western Australia					
	National Trust of Au	stralia (WA)					
Date	Start	1904		Finish	_	Circa	

ADDITIONAL INFORMATION					
Archaeology					
Other keywords					
Demolition					
Designer					
Builder/maker					
References	Author	Title			
		Town of Claremont Rate Books			
		Post Office Directories			
Owners					

ADDITIONAL IMAGE/S						
Caption						
Image year	ear Image by Copyright					
[PHOTO]						



RESIDENCE, 10 WALTER STREET



SIGNIFICANCE				
Significance Level	Considerable Significance: Category 2			
Description	Very important to the heritage of the locality. High degree of integrity/authenticity.			

LOCATIONAL INFORMATION			
LHS No.	621		
Name of item	Residence		
HCWA No.	08384		
ToC Assess No.	4364		
Address	10 Walter Street CLAREMONT 6010		
Location Desc.	Plan 2448 Lot 49		
Other names			
Place Type	Individual building		
Local Government	Town of Claremont		
Titles			
GIS Details			

	DESCRIPTION				
Current use	Residential				
Former use	Residential				
Constr. Materials	Brick and metal				
Architectural style	Federation Bungalow				
Theme	1898-1918: Creating a Town				
Values					
Statement of	Fine example of a Federation Bungalow, contributing to the streetscape. The interior of the building is				
Significance	not of cultural heritage significance.				
	Included in the Heritage List for reasons of having been constructed before 1910, meeting the requirements of Section 78 Clause 3(a) of LPS3.				
History					



Integrity & Authenticity							
Description	Single-storey painted brickwork, with a hipped Zincalume roof that has a half-timbered gable feature over the protruding wall. Protruding bay has rectangular bay window with an awning over the pair of double-hung sash windows. The front verandah is skillion with a decorative spaced timber valance and balustrade, and turned timber posts.						
Condition		•					
Precinct/Parent Pl.	Heritage Precinct			Walter Str	eet		
Listing types	Local Heritage Survey Adopted [DATE]						
	Heritage List Adopted [DATE]						
	Heritage Council of Western Australia						
	National Trust of Australia (WA)						
Date	Start 1906			Finish		Circa	

ADDITIONAL INFORMATION					
Archaeology					
Other keywords					
Demolition					
Designer					
Builder/maker					
References	Author	Title			
		Town of Claremont Rate Books			
		Post Office Directories			
Owners					

ADDITIONAL IMAGE/S						
Caption						
Image year	Image by	Copyright				
[PHOTO]						



RESIDENCE, 11 WALTER STREET



SIGNIFICANCE				
Significance Level Mo	Moderate Significance: Category 3			
-	Contributes to the heritage of the locality. Lower integrity/authenticity, not necessarily detracting from the overall significance of the place.			

LOCATIONAL INFORMATION				
LHS No.	622			
Name of item	Residence			
HCWA No.	08385			
ToC Assess No.	4365			
Address	11 Walter Street CLAREMONT 6010			
Location Desc.	Plan 6104 Lot 3			
Other names				
Place Type	Individual building			
Local Government	Town of Claremont			
Titles				
GIS Details				

DESCRIPTION				
Current use	Residential			
Former use	Residential			
Constr. Materials	Brick and Metal			
Architectural style	Federation Bungalow			
Theme	1898-1918: Creating a Town			
Values				
Statement of	Good example of a Federation Bungalow, contributing to the streetscape. The interior of the building is			
Significance	not of cultural heritage significance.			
	Included in the Heritage List for reasons of having been constructed before 1910, meeting the			
	requirements of Section 78 Clause 3(a) of LPS3.			



History							
Integrity & Authenticity							
Description	timber gablets to the truncation and exter post supports. A slo	Single-storey, face brickwork with rendered banding. The hipped tiled roof features decorative half-timber gablets to the truncated front corner, front and side. The separate skillion verandah follows the truncation and extends along the front and side flanking the corner. The verandah has slender steel post supports. A sloping site provides an elevation to the verandah truncation and side. There is an obtrusive brick front fence. Although the same style as Nos. 5 and 13 by the same owner, it is does not have the detail.					
Condition							
Precinct/Parent Pl.	Heritage Precinct			Walter Str	reet		
Listing types	Local Heritage Survey Adopted [DATE			DATE]	TE)		
	Heritage List Adopted [DATE]						
	Heritage Council of Western Australia						
	National Trust of Australia (WA)						
Date	Start	1907	Finish Circa				

ADDITIONAL INFORMATION					
Archaeology					
Other keywords					
Demolition					
Designer					
Builder/maker					
References	Author	Title			
		Town of Claremont Rate Books			
		Post Office Directories			
Owners					

ADDITIONAL IMAGE/S						
Caption	ion					
Image year		Image by		Copyright		
[PHOTO]						



HARPTREE, 12 WALTER STREET



SIGNIFICANCE				
Significance Level	Moderate Significance: Category 3			
Description	Contributes to the heritage of the locality. Lower integrity/authenticity, not necessarily detracting from			
	the overall significance of the place.			

LOCATIONAL INFORMATION			
LHS No.	623		
Name of item	Harptree		
HCWA No.	08386		
ToC Assess No.	4366		
Address	12 Walter Street CLAREMONT 6010		
Location Desc.	Plan 71587 Lot 503		
Other names			
Place Type	Individual building		
Local Government	Town of Claremont		
Titles			
GIS Details			

DESCRIPTION			
Current use	Residential		
Former use	Residential		
Constr. Materials	Brick and tile		
Architectural style	Interwar California Bungalow		
Theme	1919-39: Interwar boom and bust		
Values			
Statement of	Good example of an Interwar California Bungalow, contributing to the streetscape. The interior of the		
Significance	building is not of cultural heritage significance.		
	Included in the Heritage List for reasons of contributing to the townscape, meeting the requirements of		
	Section 78 Clause 3(c) of LPS3.		



History						
Integrity & Authenticity						
Description	Single-storey painte gable has a small w				verandah. The	
Condition						
Precinct/Parent Pl.	Heritage Precinct		Walter Str	eet		
Listing types	Local Heritage Surv	ey	Adopted [I	DATE]		
	Heritage List		Adopted [I	DATE]		
	Heritage Council of	Western Australia				
	National Trust of Au	stralia (WA)				
Date	Start	1925	Finish		Circa	

ADDITIONAL INFORMATION				
Archaeology				
Other keywords				
Demolition				
Designer				
Builder/maker				
References	Author	Title		
		Town of Claremont Rate Books		
		Post Office Directories		
Owners				

ADDITIONAL IMAGE/S					
Caption					
Image year	Image by	Copyright			
[PHOTO]					



RESIDENCE, 13 WALTER STREET



SIGNIFICANCE				
Significance Level	Moderate Significance: Category 3			
Description	Contributes to the heritage of the locality. Lower integrity/authenticity, not necessarily detracting from			
	the overall significance of the place.			

LOCATIONAL INFORMATION			
LHS No.	624		
Name of item	Residence		
HCWA No.	08387		
ToC Assess No.	4367		
Address	13 Walter Street CLAREMONT 6010		
Location Desc.	Plan 6104 Lot 4		
Other names			
Place Type	Individual building		
Local Government	Town of Claremont		
Titles			
GIS Details			

DESCRIPTION			
Current use	Residential		
Former use	Residential		
Constr. Materials	Brick and metal		
Architectural style	Federation Bungalow		
Theme	1898-1918: Creating a Town		
Values			
Statement of	Good example of a Federation Bungalow, contributing to the streetscape. The interior of the building is		
Significance	not of cultural heritage significance.		
	Included in the Heritage List for reasons of having been constructed before 1910, meeting the		
	requirements of Section 78 Clause 3(a) of LPS3.		



History						
Integrity & Authenticity						
Description	Single-storey, face brickwork with re half-timber gablets to the truncated f follows the truncation and extends al turned timber posts. A sloping site presame design as Nos. 5 and 11 by the	ont corner, front ong the front and ovides an elevat	t and side. d side flanl	The separate bullnowing the corner. The	ose verandah e verandah has	3
Condition						
Precinct/Parent Pl.	Heritage Precinct		Walter Stre	eet		
Listing types	Local Heritage Survey		Adopted [[DATE]		
	Heritage List Adopted [DATE]					
	Heritage Council of Western Australia					
	National Trust of Australia (WA)					
Date	Start 1907	,	Finish		Circa	

ADDITIONAL INFORMATION					
Archaeology					
Other keywords					
Demolition					
Designer					
Builder/maker					
References	Author	Title			
		Town of Claremont Rate Books			
		Post Office Directories			
Owners					

ADDITIONAL IMAGE/S						
Caption						
Image year	Image year Image by Copyright					
[PHOTO]						



HASWELL, 14 WALTER STREET



SIGNIFICANCE			
Significance Level	Moderate Significance: Category 3		
Description	Contributes to the heritage of the locality. Lower integrity/authenticity, not necessarily detracting from		
	the overall significance of the place.		

LOCATIONAL INFORMATION			
LHS No.	625		
Name of item	Haswell		
HCWA No.	8388		
ToC Assess No.	5388		
Address	14 Walter Street, CLAREMONT 6010		
Location Desc.	Plan 71587 Lot 504,		
Other names			
Place Type	Individual building		
Local Government	Town of Claremont		
Titles			
GIS Details			

DESCRIPTION			
Current use	Residential		
Former use	Residential		
Constr. Materials	Brick and metal		
Architectural style	Federation Bungalow		
Theme	1898-1918: Creating a Town		
Values			
Statement of			
Significance			
History			



Integrity &							
Authenticity							
Description	Single-storey, face	orickwork, with a h	ipped Zincalu	me roof. No	verandahs are visi	ble.	
Condition							
Precinct/Parent Pl.	Heritage Precinct			Walter Str	reet		
Listing types	Local Heritage Surv	еу		Adopted [DATE]		
	Heritage List Adopted [DATE]						
	Heritage Council of	Western Australia					
	National Trust of Au	stralia (WA)					
Date	Start	1906		Finish		Circa	

	ADDITIONAL INFORMATION				
Archaeology					
Other keywords					
Demolition					
Designer					
Builder/maker					
References	Author	Title			
		Town of Claremont Rate Books			
		Post Office Directories			
Owners					

ADDITIONAL IMAGE/S						
Caption						
Image year	Image year Image by Copyright					
[PHOTO]						



RESIDENCE, 15 WALTER STREET



SIGNIFICANCE			
Significance Level	Considerable Significance: Category 2		
Description	Very important to the heritage of the locality. High degree of integrity/authenticity.		

LOCATIONAL INFORMATION			
LHS No.	626		
Name of item	Residence		
HCWA No.	08389		
ToC Assess No.	4369		
Address	15 Walter Street CLAREMONT 6010		
Location Desc.	Plan 31783 Lot 207		
Other names			
Place Type	Individual building		
Local Government	Town of Claremont		
Titles			
GIS Details			

DESCRIPTION				
Current use	Residential			
Former use	Residential			
Constr. Materials	Brick and metal			
Architectural style	Federation Bungalow			
Theme	1898-1918: Creating a Town			
Values				
Statement of	Fine example of a Federation Bungalow, contributing to the streetscape. The interior of the building is			
Significance	not of cultural heritage significance. Included in the Heritage List for reasons of having been constructed before 1910, meeting the			
	requirements of Section 78 Clause 3(a) of LPS3.			
History				



Integrity & Authenticity					
Description	Single-storey, face brickwork with rendered banding. The hipped Zincalume roof has a half-timbered gable feature over the protruding wall with an awning over the set of three double-hung sash windows. The front and side verandah is break pitch off the main roof. There is a double story extension at the rear.				
Condition					
Precinct/Parent Pl.	Heritage Precinct	Walter S	reet		
Listing types	Local Heritage Survey	Adopted	[DATE]		
	Heritage List Adopted [DATE]				
	Heritage Council of Western Australia				
	National Trust of Australia (WA)				
Date	Start 1907	Finish		Circa	

ADDITIONAL INFORMATION					
Archaeology					
Other keywords					
Demolition					
Designer					
Builder/maker	William Williams				
References	Author	Title			
		Town of Claremont Rate Books			
		Post Office Directories			
Owners					

ADDITIONAL IMAGE/S					
Caption					
Image year	Image by Copyright				
[PHOTO]					



STAVITON, 19 WALTER STREET



SIGNIFICANCE			
Significance Level	Considerable Significance: Category 2		
Description	Very important to the heritage of the locality. High degree of integrity/authenticity.		

LOCATIONAL INFORMATION				
LHS No.	627			
Name of item	Staviton			
HCWA No.	08391			
ToC Assess No.	4373			
Address	19 Walter Street CLAREMONT 6010			
Location Desc.	Plan 31783 Lot 210			
Other names				
Place Type	Individual building			
Local Government	Town of Claremont			
Titles				
GIS Details				

DESCRIPTION					
Current use	Residential				
Former use	Residential				
Constr. Materials	Brick and metal				
Architectural style	Federation Bungalow				
Theme	1898-1918: Creating a Town				
Values					
Statement of Significance	Fine example of a Federation Bungalow, contributing to the streetscape. The interior of the building is not of cultural heritage significance. Included in the Heritage List for reasons of contributing to the townscape, meeting the requirements of Section 78 Clause 3(c) of LPS3.				
History	, ,				




Integrity & Authenticity							
Description	Single-storey painte gable feature over the The front verandah posts.	ne protruding wall	with a bullnos	e awning o	ver a set of three ca	asement window	/S.
Condition							
Precinct/Parent Pl.	Heritage Precinct			Walter Str	eet		
Listing types	Local Heritage Surv	ey		Adopted [I	DATE]		
	Heritage List Adopted [DATE]						
	Heritage Council of Western Australia						
	National Trust of Au	stralia (WA)					
Date	Start	1910		Finish		Circa	

ADDITIONAL INFORMATION					
Archaeology					
Other keywords					
Demolition					
Designer					
Builder/maker					
References	Author	Title			
		Town of Claremont Rate Books			
		Post Office Directories			
Owners					

ADDITIONAL IMAGE/S						
Caption						
Image year	r Image by Copyright					
[PHOTO]						



RESIDENCE, 21 WALTER STREET



SIGNIFICANCE				
Significance Level	Moderate Significance: Category 3			
Description	Contributes to the heritage of the locality. Lower integrity/authenticity, not necessarily detracting from the overall significance of the place.			

LOCATIONAL INFORMATION				
LHS No.	628			
Name of item	Residence			
HCWA No.	25814			
ToC Assess No.	4378			
Address	21 Walter Street CLAREMONT 6010			
Location Desc.	Plan P0024 Lot 14			
Other names				
Place Type	Individual building			
Local Government	Town of Claremont			
Titles				
GIS Details				

DESCRIPTION				
Current use	Residential			
Former use	Residential			
Constr. Materials	Brick and tile			
Architectural style	Federation Bungalow			
Theme	1898-1918: Creating a Town			
Values				
Statement of Significance	Good example of a Federation Bungalow, contributing to the streetscape. The interior of the building is not of cultural heritage significance. Included in the Heritage List for reasons of having been constructed before 1910, meeting the requirements of Section 78 Clause 3(a) of LPS3.			



History							
Integrity &							
Authenticity							
Description	Single-storey painte	d brickwork, with a	a hipped clay	tiled roof that	at breaks pitch over	the front veran	dah.
·	The verandah has a				•		
Condition							
Precinct/Parent Pl.	Heritage Precinct			Walter Str	eet		
Listing types	Local Heritage Surv	еу		Adopted [DATE]		
	Heritage List			Adopted [DATE]		
	Heritage Council of	Western Australia					
	National Trust of Au	stralia (WA)					
Date	Start	1907		Finish		Circa	

ADDITIONAL INFORMATION					
Archaeology					
Other keywords					
Demolition					
Designer					
Builder/maker					
References	Author	Title			
		Town of Claremont Rate Books			
		Post Office Directories			
Owners					

ADDITIONAL IMAGE/S						
Caption	Caption					
Image year	Image year					
[PHOTO]						



RESIDENCE, 23 WALTER STREET



SIGNIFICANCE		
Significance Level Considerable Significance: Category 2		
Description	Very important to the heritage of the locality. High degree of integrity/authenticity.	

LOCATIONAL INFORMATION			
LHS No.	629		
Name of item	Residence		
HCWA No.	08393		
ToC Assess No.	4379		
Address	23 Walter Street CLAREMONT 6010		
Location Desc.	Plan 31784 Lot 214		
Other names			
Place Type	Individual building		
Local Government	Town of Claremont		
Titles			
GIS Details			

DESCRIPTION			
Current use	Residential		
Former use	Residential		
Constr. Materials	Timber and metal		
Architectural style	Federation Bungalow		
Theme	1898-1918: Creating a Town		
Values			
Statement of	Fine example of a Federation Bungalow, contributing to the streetscape. The interior of the building is		
Significance	not of cultural heritage significance. Included in the Heritage List for reasons of having been constructed before 1910, meeting the requirements of Section 78 Clause 3(a) of LPS3.		
History			



Integrity & Authenticity							
Description	Single-storey timber framed and weatherboard clad, the residence has a hipped Zincalume roof and separate perimeter verandah supported by square timber posts. The symmetrical frontage has a central front door flanked by sets of three double–hung sash windows each side. There are rear extensions.						
Condition							
Precinct/Parent Pl.	Heritage Precinct			Walter Str	eet		
Listing types	Local Heritage Survey			Adopted [I	DATE]		
	Heritage List Adopted [D/		[DATE]				
	Heritage Council of Wes	stern Australia					
	National Trust of Austra	lia (WA)					
Date	Start 19	03		Finish		Circa	

ADDITIONAL INFORMATION				
Archaeology				
Other keywords				
Demolition				
Designer				
Builder/maker				
References	Author	Title		
		Town of Claremont Rate Books		
		Post Office Directories		
Owners				

ADDITIONAL IMAGE/S					
Caption	Caption				
Image year	ge year Image by Copyright				
[PHOTO]					



RESIDENCE, 25 WALTER STREET



SIGNIFICANCE			
Significance Level	Moderate Significance: Category 3		
Description	Contributes to the heritage of the locality. Lower integrity/authenticity, not necessarily detracting from the overall significance of the place.		

LOCATIONAL INFORMATION			
LHS No.	630		
Name of item	Residence		
HCWA No.	25813		
ToC Assess No.	4381		
Address	25 Walter Street CLAREMONT 6010		
Location Desc.	Plan 31784 Lot 214		
Other names			
Place Type	Individual building		
Local Government	Town of Claremont		
Titles			
GIS Details			

DESCRIPTION			
Current use	Residential		
Former use	Residential		
Constr. Materials	Brick and tile		
Architectural style	Federation Bungalow		
Theme	1898-1918: Creating a Town		
Values			
Statement of Significance	Good example of a Federation Bungalow, contributing to the streetscape. The interior of the building is not of cultural heritage significance. Included in the Heritage List for reasons of contributing to the townscape, meeting the requirements of Section 78 Clause 3(c) of LPS3.		



History					
Integrity &					
Authenticity					
Description					
Condition					
Precinct/Parent Pl.	Heritage Precinct	Walter S	treet		
Listing types	Local Heritage Survey	Adopted	[DATE]		
	Heritage List	Adopted	[DATE]		
	Heritage Council of Western Australia				
	National Trust of Australia (WA)				
Date	Start 1913	Finish		Circa	

	ADDITIONAL INFORMATION				
Archaeology					
Other keywords					
Demolition					
Designer					
Builder/maker					
References	Author	Title			
		Town of Claremont Rate Books			
		Post Office Directories			
Owners					

ADDITIONAL IMAGE/S					
Caption	Caption				
Image year	Image by	Copyright			
[PHOTO]					



RESIDENCE, 26 WALTER STREET



SIGNIFICANCE			
Significance Level	Considerable Significance: Category 2		
Description	Very important to the heritage of the locality. High degree of integrity/authenticity.		

LOCATIONAL INFORMATION			
LHS No.	631		
Name of item	Residence		
HCWA No.	08394		
ToC Assess No.	4382		
Address	26 Walter Street CLAREMONT 6010		
Location Desc.	Plan 5178 Lot 1		
Other names			
Place Type	Individual building		
Local Government	Town of Claremont		
Titles			
GIS Details			

	DESCRIPTION				
Current use	Residential				
Former use	Residential				
Constr. Materials	Brick and metal				
Architectural style	Federation Bungalow				
Theme	1898-1918: Creating a Town				
Values					
Statement of Significance	Fine example of a Federation Bungalow, contributing to the streetscape. The interior of the building is not of cultural heritage significance. Included in the Heritage List for reasons of having been constructed before 1910, meeting the requirements of Section 78 Clause 3(a) of LPS3.				
History	Togalionionio di obbitati i o diadob o(a) di El do.				



Integrity & Authenticity							
Description	protruding wall with	Single-storey painted brickwork, with a hipped Zincalume roof that has a half-timbered gable. The protruding wall with a facetted bay window with separate roof and arched window to each facet. The front and side verandahs are skillion with decorative brackets and turned timber posts.					
Condition							
Precinct/Parent Pl.	Heritage Precinct			Walter Str	eet		
Listing types	Local Heritage Surv	ey		Adopted [DATE]		
	Heritage List	Heritage List Adopted [DATE]					
	Heritage Council of	Heritage Council of Western Australia					
	National Trust of Au	stralia (WA)					
Date	Start	1903		Finish		Circa	

	ADDITIONAL INFORMATION					
Archaeology						
Other keywords						
Demolition						
Designer						
Builder/maker						
References	Author	Title				
		Town of Claremont Rate Books				
		Post Office Directories				
Owners						

ADDITIONAL IMAGE/S						
Caption	Caption					
Image year	rear Image by Copyright					
[PHOTO]						



RESIDENCE, 28 WALTER STREET



SIGNIFICANCE			
Significance Level	Considerable Significance: Category 2		
Description	Very important to the heritage of the locality. High degree of integrity/authenticity.		

LOCATIONAL INFORMATION			
LHS No.	632		
Name of item	Residence		
HCWA No.	08395		
ToC Assess No.	4385		
Address	28 Walter Street CLAREMONT 6010		
Location Desc.	Plan 77298 Lot 103		
Other names			
Place Type	Individual building		
Local Government	Town of Claremont		
Titles			
GIS Details			

	DESCRIPTION				
Current use	Residential				
Former use	Residential				
Constr. Materials	Brick and metal				
Architectural style	Federation Bungalow				
Theme	1898-1918: Creating a Town				
Values					
Statement of Significance	Fine example of a Federation Bungalow, contributing to the streetscape. The interior of the building is not of cultural heritage significance. Included in the Heritage List for reasons of having been constructed before 1910, meeting the				
	requirements of Section 78 Clause 3(a) of LPS3.				
History					



Integrity & Authenticity						
Description	Single-storey painted brickwork, with a hipped Colorbond roof that has a half-timbered gable feature over the protruding wall with rectangular bay window with an awning over the pair of casement windows. The front and side verandahs are continuous to the main roof.					
Condition						
Precinct/Parent Pl.	Heritage Precinct		Walter Str	eet		
Listing types	Local Heritage Survey		Adopted [[DATE]		
	Heritage List	eritage List Adopted [DATE]				
	Heritage Council of Western Austra	pe Council of Western Australia				
	National Trust of Australia (WA)					
Date	Start 1908		Finish		Circa	

ADDITIONAL INFORMATION					
Archaeology					
Other keywords					
Demolition					
Designer					
Builder/maker					
References	Author	Title			
		Town of Claremont Rate Books			
		Post Office Directories			
Owners					

ADDITIONAL IMAGE/S						
Caption	Caption					
Image year	rear Image by Copyright					
[PHOTO]						



ENNISKILLEN, 29 WALTER STREET



SIGNIFICANCE				
Significance Level	Moderate Significance: Category 3			
Description	Contributes to the heritage of the locality. Lower integrity/authenticity, not necessarily detracting from the overall significance of the place.			

LOCATIONAL INFORMATION				
LHS No.	633			
Name of item	Enniskillen			
HCWA No.	08396			
ToC Assess No.	4387			
Address	29 Walter Street CLAREMONT 6010			
Location Desc.	Plan 31784 Lot 220			
Other names				
Place Type	Individual building			
Local Government	Town of Claremont			
Titles				
GIS Details				

DESCRIPTION				
Current use	Residential			
Former use	Residential			
Constr. Materials	Brick and tile			
Architectural style	Federation Bungalow			
Theme	1898-1918: Creating a Town			
Values				
Statement of Significance	Good example of a Federation Bungalow, contributing to the streetscape. The interior of the building is not of cultural heritage significance. Included in the Heritage List for reasons of having been constructed before 1910, meeting the requirements of Section 78 Clause 3(a) of LPS3.			



History							
Integrity & Authenticity							
Description	Single-storey painted protruding wall with off the main roof.						
Condition							
Precinct/Parent Pl.	Heritage Precinct			Walter Str	eet		
Listing types	Local Heritage Surv	'ey		Adopted [DATE]		
	Heritage List Adopted [DATE]						
	Heritage Council of Western Australia						
	National Trust of Au	ıstralia (WA)					
Date	Start	1904		Finish		Circa	

	ADDITIONAL INFORMATION					
Archaeology						
Other keywords						
Demolition						
Designer						
Builder/maker						
References	Author	Title				
		Town of Claremont Rate Books				
		Post Office Directories				
Owners						

ADDITIONAL IMAGE/S						
Caption						
Image year	Image by	Copyright				
[PHOTO]						



ST THOMAS THE APOSTLE CATHOLIC CHURCH



SIGNIFICANCE				
Significance Level	Considerable Significance: Category 2			
Description	Very important to the heritage of the locality. High degree of integrity/authenticity.			

LOCATIONAL INFORMATION				
LHS No.	634			
Name of item	St Thomas the Apostle Catholic Church			
HCWA No.	00488			
ToC Assess No.	2474			
Address	8 Warden Street CLAREMONT 6010			
Location Desc.	Plan 76632 Lot 112			
Other names				
Place Type	Individual building			
Local Government	Town of Claremont			
Titles				
GIS Details				

DESCRIPTION				
Current use	Religious			
Former use	Religious			
Constr. Materials	Brick and tile			
Architectural style	Interwar Gothic			
Theme	1919-39: Interwar boom and bust			
Values				
Statement of	Saint Thomas the Apostle Catholic Church is a fine example of Interwar Gothic architecture of an			
Significance	ecclesiastical nature and is significant for the events and associations since 1936.			
History				



Integrity & Authenticity	High						
Description	The double volume face brick church has a steep pitched tile roof gabled at each end and finished in a moulded edge with a decorative vertical moulding at the apex on the front, with a cross. Central front is a single-storey parapeted protruding porch. Decorative buttresses are at the corners of building. The front gable wall features a set of three stained glass windows in gabled arches with deep stucco moulding.						
Condition	Good						
Precinct/Parent Pl.	Heritage Precinct						
Listing types	Local Heritage Surv	ey		Adopted [DATE]		
	Heritage List Adopted [DATE]						
	Heritage Council of Western Australia						
	National Trust of Australia (WA)						
Date	Start	1936		Finish		Circa	

ADDITIONAL INFORMATION				
Archaeology				
Other keywords				
Demolition				
Designer	Edgar Le B. Henderson			
Builder/maker	A. Hill			
References	Author	Title		
		Town of Claremont Rate Books		
		Post Office Directories		
Owners				

ADDITIONAL IMAGE/S							
Caption							
Image year 1936 Image by Copyright							



West Australian 21 November 1936